## SANFORD B. LADD SCHOOL REDEVELOPMENT

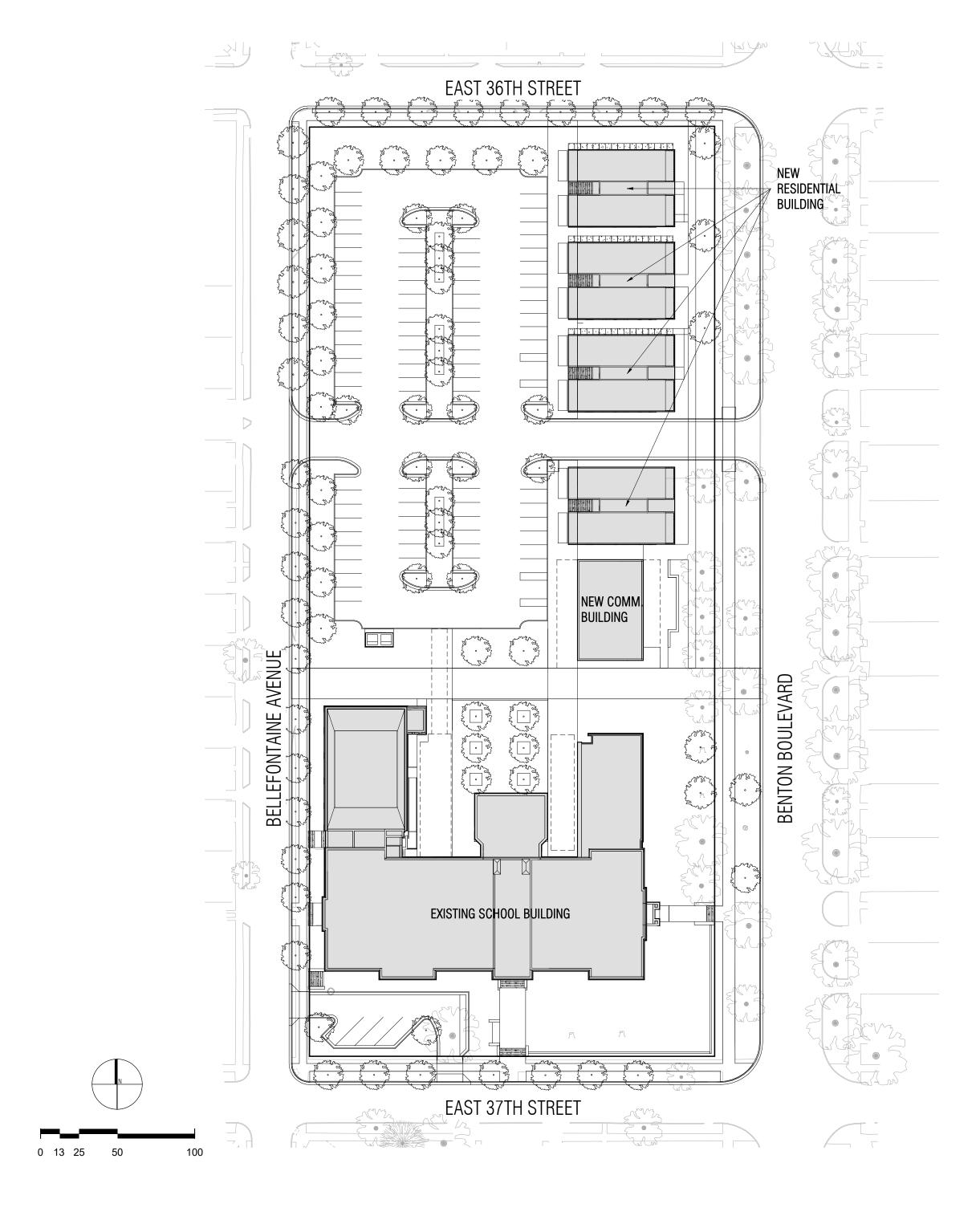
## UR SUBMITTAL

3600 Benton Blvd ZURN ADD LOTS 1-15 & TR DAF: BEG NE COR LOT 7 OF SD SUB TH W 263 FT TH S 375 FT TH E 263 FT TH N 375 FT TO POB IN KANSAS CITY, JACKSON COUNTY, MISSOURI

	TEAM CONTACT INFORMATION
OWNER/DEVELOPER	
AJIA MORRIS	3230 BENTON BOULEVARD
rion ( in or in in o	KANSAS CITY, MO, 64128
LOCALCODEKC	PH: 816.438.2335
	ajia@localcode.co
CIVIL ENGINEER	
LIACOS ANDERDUANI	1018 E 8TH STREET
HAGOS ANDEBRHAN	KANSAS CITY, MO 64106
TALIAFERRO & BROWNE, INC	PH. 816.283.3456
TALIAFERNO & BROWNE, INC	hagos@tb-engr.com
SURVEY	
DICK CARD	1018 E 8TH STREET
RICK GARD	KANSAS CITY, MO 64106
TALIAFERRO & BROWNE, INC	PH: 816.283.3456
TALIAI ETITO & BROWNE, INC	rgard@tb-engr.com
ARCHITECT	
SAMUEL DE JONG	2460 PERSHING ROAD, SUITE 100
SAMUEL DE JONG	KANSAS CITY, MO, 64108
BNIM	PH: 816.783.1565
Brand	sdejong@bnim.com
LANDSCAPE	
ADAM WIECHMAN	2460 PERSHING ROAD, SUITE 100
ADAM WIECHWAN	KANSAS CITY, MO, 64108
BNIM	PH: 816.783.1518
DI MINI	awiechman@bnim.com
LIGHTING	
KATHI S. VANDEL	361B Main
	WESTON, MO, 64098
LIGHTWORKS, INC.	PH: 816.640.9948
,	kathi@lightworkskc.com

	SHEET INDEX	ALLOWED USES
GENERAL		KCMO DEVELOPMENT CODE 88-260-0
G000	COVER SHEET	• OFFICES
CIVIL		<ul> <li>FOOD &amp; BEVERAGE</li> </ul>
C100	EXISTING CONDITIONS AND DEMOLITION PLAN	ENTERTAINMENT     DAYGARE GENTER
C101	CIVIL SITE PLAN	<ul><li>DAYCARE CENTER</li><li>MEDICAL OFFICE</li></ul>
C200	GRADING AND DRAINAGE PLAN	URBAN AGRICULTURE
LANDSCAPE		<ul> <li>ARTISAN INDUSTRIAL</li> </ul>
L100	LANDSCAPE PLAN	<ul> <li>PERSONAL IMPROVEMENT SERVICE</li> </ul>
ARCHITECTURAL		MULTIFAMILY RESIDENTIAL     ACCESSORY PARKING
A205	EXTERIOR ELEVATION E/W	<ul><li>ACCESSORY PARKING</li><li>LIBRARY/MUSEUM/CULTURAL EXHI</li></ul>
A207	EXTERIOR ELEVATION N/S	GYMNASIUMS
A208	MASSING DIAGRAM	<ul> <li>BARBER AND BEAUTY SHOPS</li> </ul>
LIGHTING		<ul> <li>PROFESSIONAL SERVICES</li> </ul>
E100	SITE PHOTOMETRICS PLAN	<ul> <li>PERFORMANCE</li> </ul>

		SITE DEVELOPMENT DATA		
EXISTING/PROPOSED ZONING	R-2.5/UR		EXISTING USE	EXISTING ELEMENTARY SCHOOL
GROSS AREA (ACRES)	3.603			
BUILDING SIGNAGE	PER ZONING AND DEVELOPMENT CODE 88-	445		
	EXISTING BUILDING	NEW CONS. COMM.	NEW CONS. RES.	TOTAL
BUILDING USE	OFFICE, RESIDENTIAL, AUDITORIUM LIVE/WORK,RESTAURANT, GYM, RETAIL	MIXED-USE (COMMERCIAL, RESIDENTIAL)	RESIDENTIAL	
BUILDING STORIES	3	1-2	4	
BUILDING HEIGHT	59'	20'	40'	
BUILDING COVERAGE AREA (SF)	26,690.75	5,550.00	11,576.00	43,816.75
BUILDING GROSS AREA (SF)	65,306.35	7,342.00	39,416.00	112,064.35
BUILDING RESIDENTIAL UNITS	25	2	56	83
REQUIRED PARKING CALCULATIONS	HISTORIC BUILDING NOT REQUIRED BY ZONING	2.5 STALLS/1,000 SF + 1 STALL/DWELLING UNIT	1 STALL/DWELLING UNIT	
	0	14 + 2 (INC. 1 ADA STALLS)	48 (INC. 2 ADA STALLS)	64 (INC. 3 ADA STALLS)
PROVIDED PARKING LOT	0		92	
PROVIDED PARKING STREET	0	72		72
PROVIDED PARKING TOTAL	0	164 (INC. 6 ADA STALLS)		164 (INC. 6 ADA STALLS)
SHORT TERM BICYCLE PARKING	10% OF OFF-STREET PARKING	10% OF OFF-STREET PARKING	10% OF OFF-STREET PARKING	
REQUIRED	3		9.2	12
PROVIDED	3		10	13
ONG TERM BICYCLE PARKING	1+1 PER 10,000 SF	1+1 PER 10,000 SF	1 PER 3 DWELLING UNITS	
REQUIRED	8	3	19	30
PROVIDED	LONG TERM BICYCLE PARKING WILL BE DE	SIGNATED INSIDE THE BUILDINGS AS NEEDED.		<u> </u>
REQUIRED DEDICATED PARKLAND	0.012 ACRES PER DWELLING UNITS	0.012 ACRES PER DWELLING UNITS	0.012 ACRES PER DWELLING UNITS	
	0.996 ACRES		1	0.996 ACRES
PAYMENT OF MONEY IN LIEU OF DEDICATION	\$63,963.30		\$63,963.30	
START DATE	2024	2024	2024	
FINISH DATE	2025	2024	2024	
וואוטוו שתוב	LULU	12020	LULU	





BNIM Architects Architect 2460 Pershing Road, Suite 100, Jackson County, Kansas City MO 64108 p.816.783.1500 f.816.783.1501 MO State Certificate of Authority #000377 TALIAFERRO & BROWNE, INC 1020 E 8th St, Kansas City, MO 64106 p.816.283.3456 f816.283.0810

2460 Pershing Road, Suite 100, Jackson County, Kansas City MO 64108 p.816.783.1500 f.816.783.1501 MO State Certificate of Authority #000377 LIGHTWORKS, INC

361B Main, Weston, MO, 64098

p.816.640.9948

SANFORD B. LADD SCHOOL REDEVELOPMENT

Project No: 21028.00

Date Issued

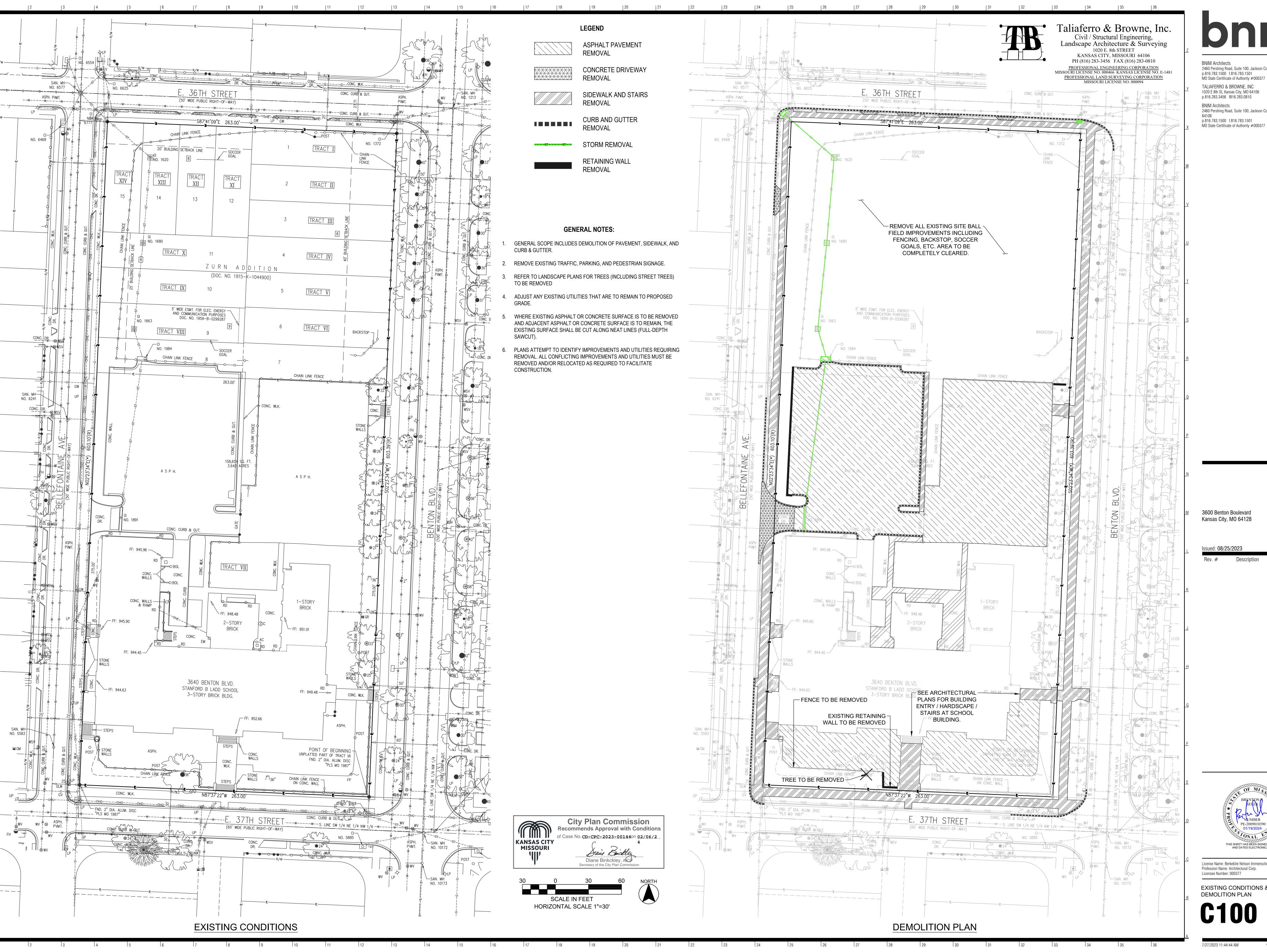
3600 Benton Boulevard Kansas City, MO 64128

**UR Submittal** 

Issued: 08/28/2023 Rev. # Description

**COVER SHEET** 







2460 Pershing Road, Suite 100, Jackson County, Kansas City MO 64108 p.816.783.1500 f.816.783.1501 MO State Certificate of Authority #000377 TALIAFERRO & BROWNE, INC

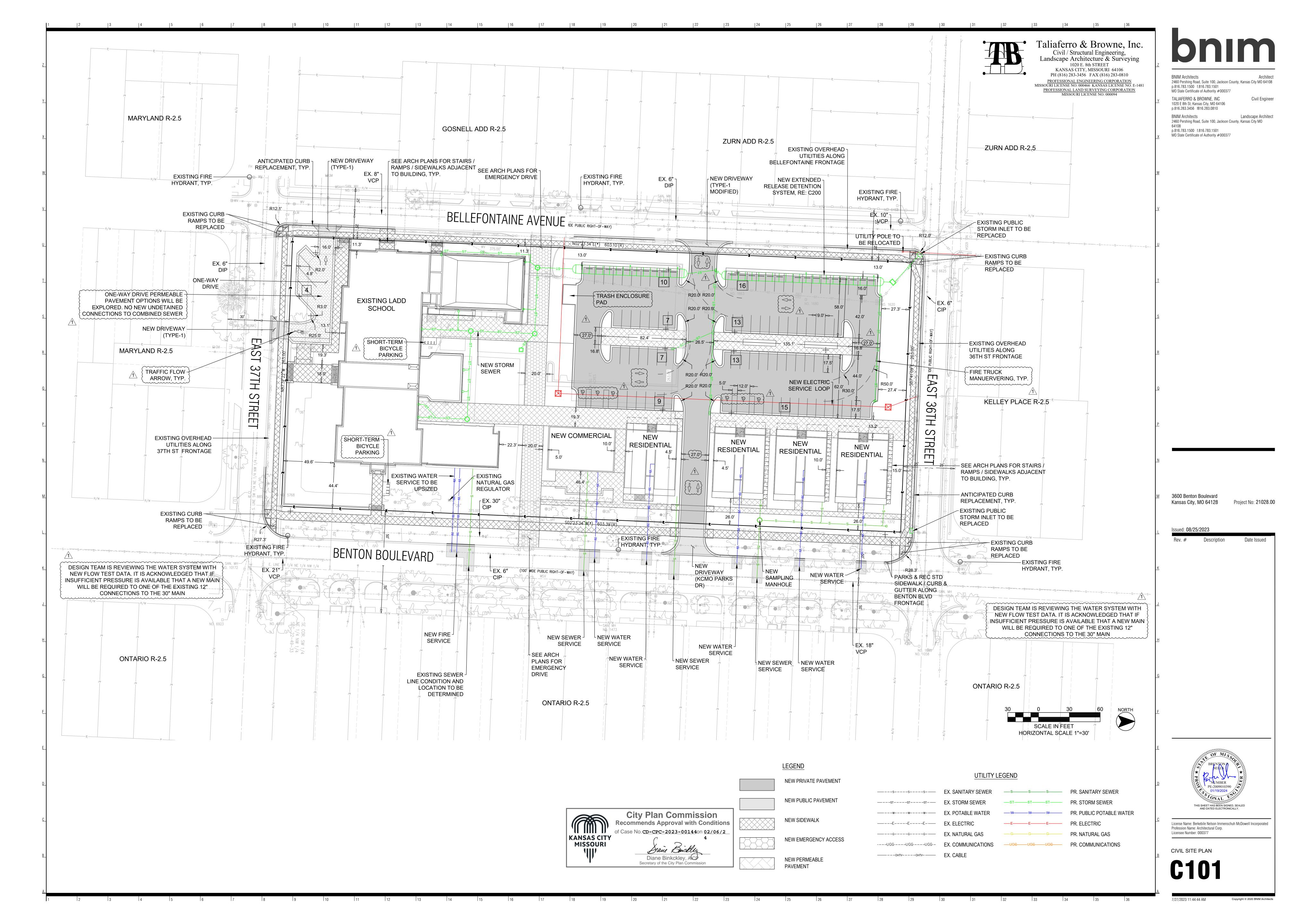
p.816.283.3456 f816.283.0810 BNIM Architects Landscape Architect 2460 Pershing Road, Suite 100, Jackson County, Kansas City MO p.816.783.1500 f.816.783.1501

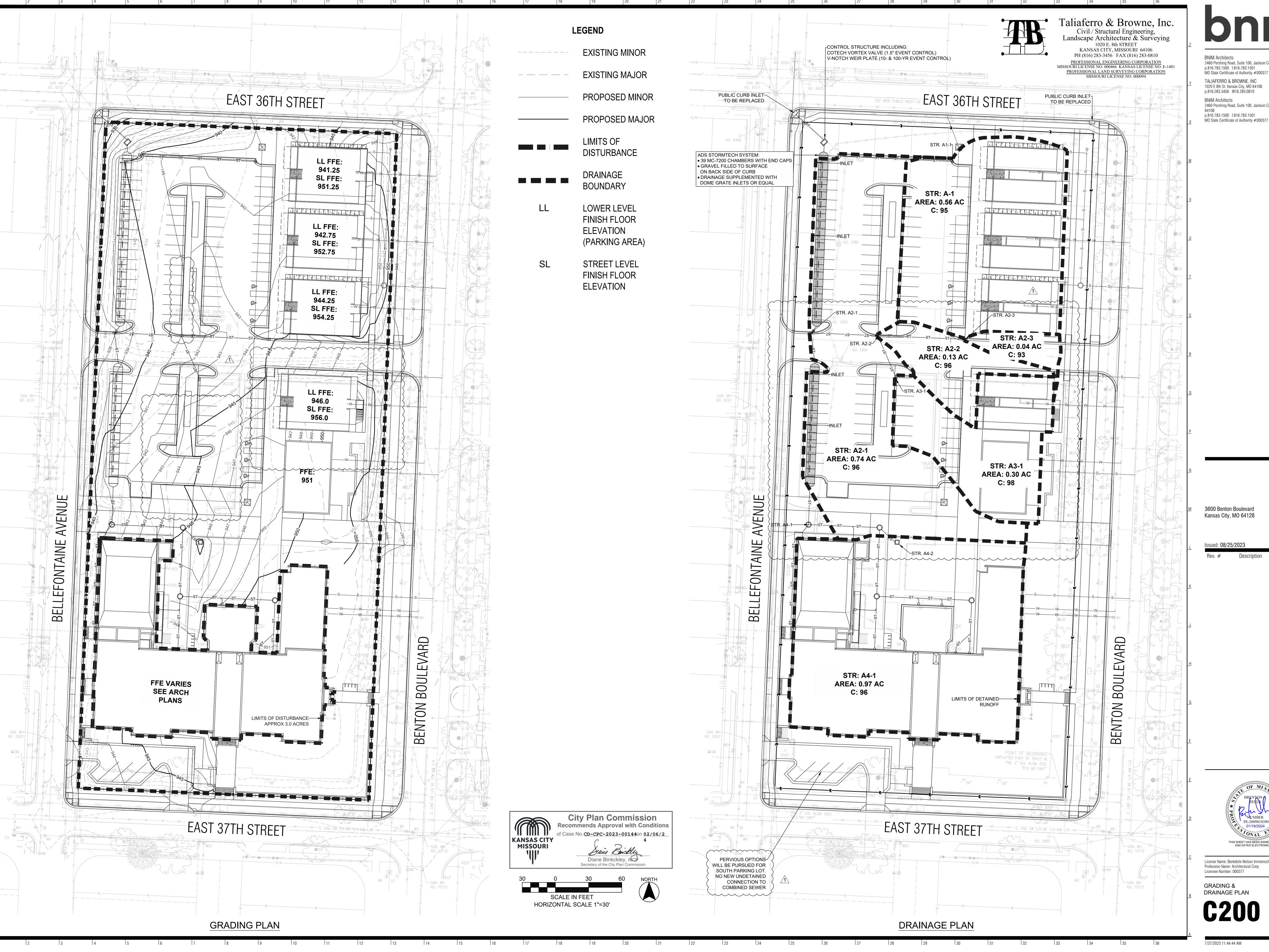
3600 Benton Boulevard

\* SEILLE THIS SHEET HAS BEEN SIGNED, SEALED AND DATED ELECTRONICALLY.

License Name: Berkebile Nelson Immenschuh McDowell Incorporated Profession Name: Architectural Corp. Licensee Number: 000377

**EXISTING CONDITIONS &** DEMOLITION PLAN







2460 Pershing Road, Suite 100, Jackson County, Kansas City MO 64108 p.816.783.1500 f.816.783.1501 MO State Certificate of Authority #000377 TALIAFERRO & BROWNE, INC

Landscape Architect 2460 Pershing Road, Suite 100, Jackson County, Kansas City MO p.816.783.1500 f.816.783.1501

Rev. # Description

Project No: 21028.00



License Name: Berkebile Nelson Immenschuh McDowell Incorporated Profession Name: Architectural Corp.

Copyright © 2020 BNIM Architects



2460 Pershing Road, Suite 100, Jackson County, Kansas City MO 64108 p.816.783.1500 f.816.783.1501 MO State Certificate of Authority #000377 TALIAFERRO & BROWNE, INC 1020 E 8th St, Kansas City, MO 64106

**BNIM Architects** Landscape Architect 2460 Pershing Road, Suite 100, Jackson County, Kansas City MO 64108 p.816.783.1500 f.816.783.1501 MO State Certificate of Authority #000377 LIGHTWORKS, INC

SANFORD B. LADD SCHOOL **REDEVELOPMENT** 

3600 Benton Boulevard Kansas City, MO 64128

Issued: 08/28/2023

Rev. # Description

Project No: 21028.00

Printed Name - Discipline

MO# A-License Number

Copyright © 2020 BNIM Architects

**EXTERIOR ELEVATION E/W** 

1/19/2024 2:51:40 PM

## 





City Plan Commission
Recommends Approval with Conditions of Case No. CD-CPC-2023-00144 on 02/06/2

> Diane Binkckley, AC Secretary of the City Plan Commission

MO# A-License Number License Name: Berkebile Nelson Immenschuh McDowell Incorporated Profession Name: Architectural Corp. Licensee Number: 000377

Printed Name - Discipline

2460 Pershing Road, Suite 100, Jackson County, Kansas City MO 64108 p.816.783.1500 f.816.783.1501

2460 Pershing Road, Suite 100, Jackson County, Kansas City MO 64108

SANFORD B. LADD SCHOOL

Project No: 21028.00

**REDEVELOPMENT** 

3600 Benton Boulevard

Kansas City, MO 64128

**UR Submittal** 

Issued: 08/28/2023

Rev. # Description

Landscape Architect

Lighting Engineer

MO State Certificate of Authority #000377 TALIAFERRO & BROWNE, INC 1020 E 8th St, Kansas City, MO 64106

p.816.283.3456 f816.283.0810

p.816.783.1500 f.816.783.1501

361B Main, Weston, MO, 64098

MO State Certificate of Authority #000377

BNIM Architects

LIGHTWORKS, INC

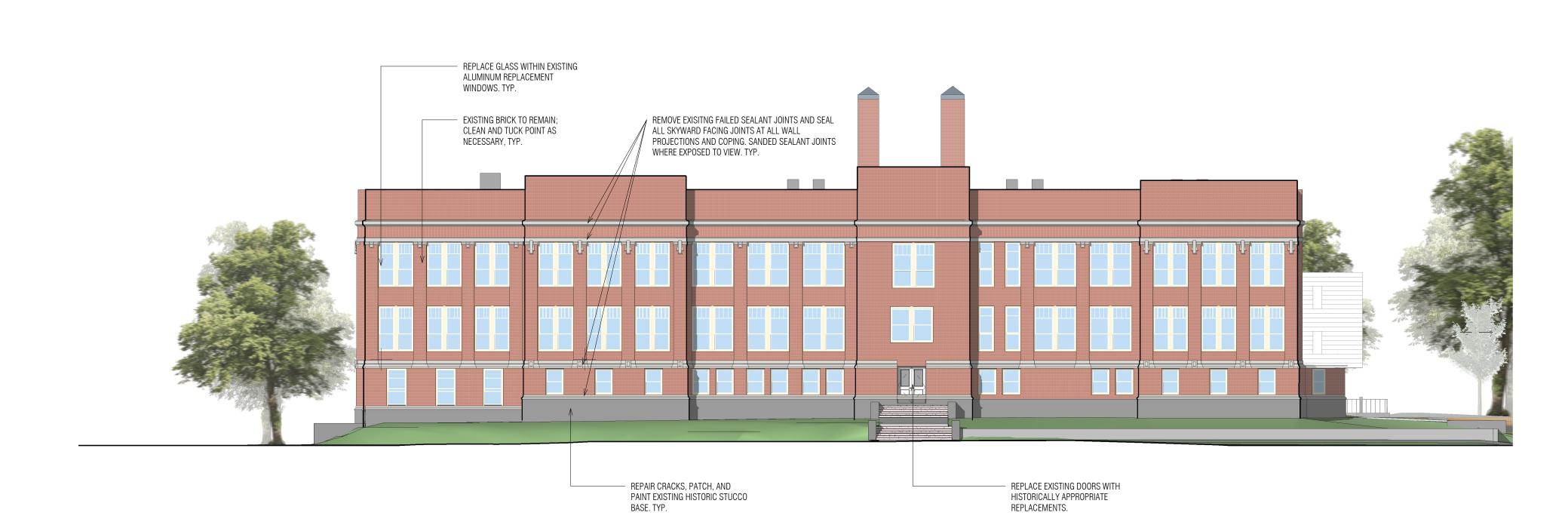
p.816.640.9948

**EXTERIOR ELEVATION N/S** 

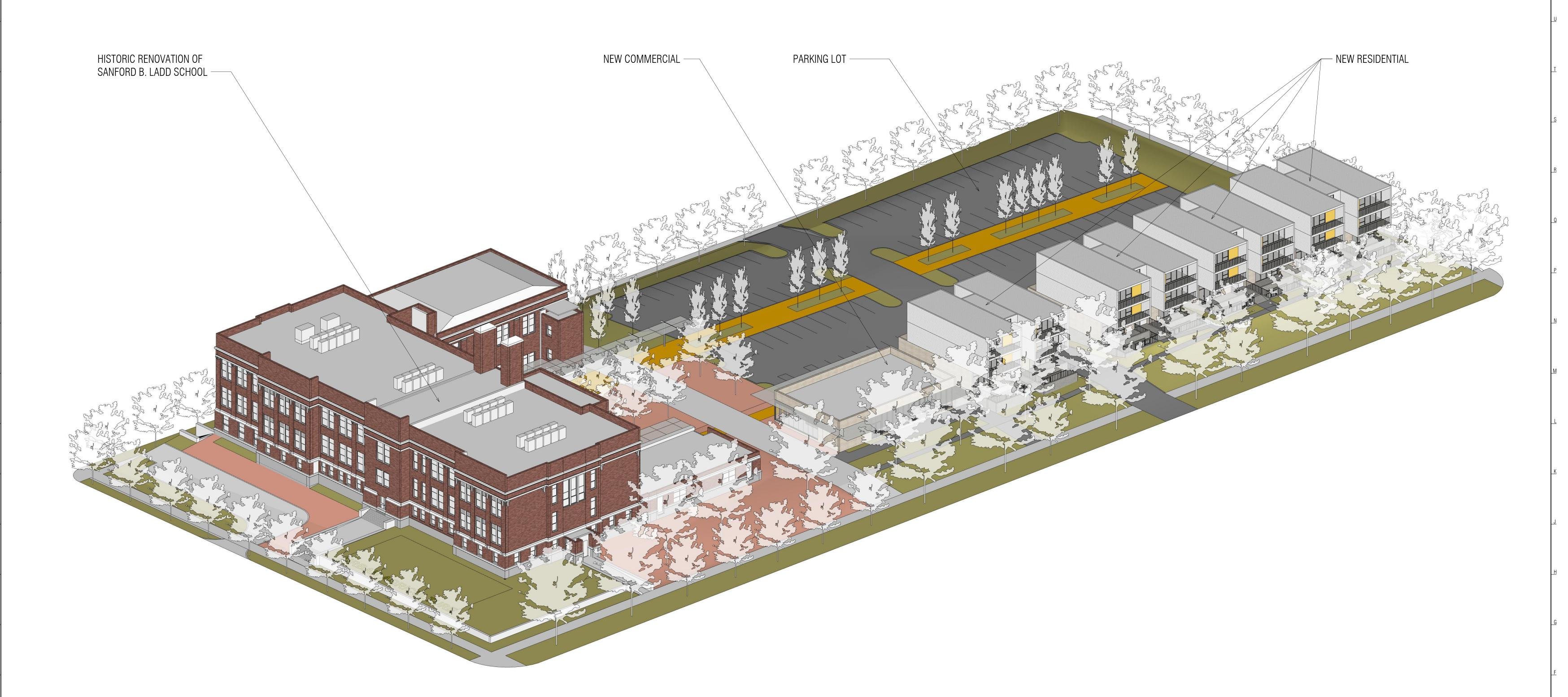
1/19/2024 2:52:32 PM



 $S1 \ \ \frac{LADD\ SOUTH\ ELEVATION}{\frac{1}{1}6"=\ 1'-0"} \ \ \underset{RE:}{RE:} \ \ \frac{1}{EQcr8.2a} \ \ .$ 



All Materials to follow Heart of the City Area Plan Appendix A: Development Form Guidelines and Boulevard and Parkway Standards, excerpt on Sheet A205





BNIM Architects
2460 Pershing Road, Suite 100, Jackson County, Kansas City M0 64108
p.816.783.1500 f.816.783.1501
M0 State Certificate of Authority #000377
TALIAFERRO & BROWNE, INC
1020 E 8th St, Kansas City, M0 64106
p.816.283.3456 f816.283.0810

p.816.640.9948

## SANFORD B. LADD SCHOOL REDEVELOPMENT

3600 Benton Boulevard Kansas City, MO 64128

UR Submittal

Rev. # Description Date issued

Printed Name - Discipline MO# A-License Number

City Plan Commission
Recommends Approval with Conditions

of Case No.CD-CPC-2023-00144on 02/06/24

Secretary of the City Plan Commission

KANSAS CITY MISSOURI

License Name: Berkebile Nelson Immenschuh McDowell Incorporated Profession Name: Architectural Corp.
Licensee Number: 000377

MASSING DIAGRAM

1 AXON\_UR
NOT TO SCALE RE: /

# STREET TREES

(PER CITY OF KANSAS CITY, MO ZONING & DEVELOPMENT CODE 88-425-03)

REQUIRED TREES (1 PER 30 LF):

BENTON BOULEVARD (604'):

20 TREES REQUIRED (15 EXISTING)

21 TREES PROVIDED

BELLEFONTAINE AVENUE (604'):

20 TREES REQUIRED 28 TREES PROVIDED

EAST 36TH STREET (263'):

9 TREES REQUIRED 9 TREES PROVIDED

EAST 37TH STREET (263'):

9 TREES REQUIRED (1 EXISTING) 9 TREES PROVIDED

STREET TREE QUANTITIES

TREES (1 PER 5,000 SF OF BUILDING FOOTPRINT) SANFORD LADD SCHOOL BUILDING (26691 SF) TREES REQUIRED: 5

PROVIDED: 6

COMMERCIAL BUILDING (5550 SF)

TREES REQUIRED: 1 PROVIDED: 2

RESIDENTIAL BUILDINGS (11576 SF)

TREES REQUIRED: 2 PROVIDED:4

**INTERIOR LANDSCAPE AREA** (35 SF PER PARKING SPACE):

100 PARKING SPACES 3500 SF REQUIRED

4335 SF PROVIDED

INTERIOR PLANT MATERIALS (ONE TREE PER 5 PARKING SPACES AND ONE SHRUB PER PARKING SPACES)

100 PARKING SPACES 20 TREES & 100 SHRUBS REQUIRED 25 TRESS & 100 SHRUBS PROVIDED

LANDSCAPE SIZES OVERSTORY TREES - 2" CAL. ORNAMENTAL TREES - 8'-0" HT. EVERGREEN TREES - 8'-0" HT. PERENNIALS - 1 GAL.

LANDSCAPE BEDS TO HAVE 12" DEPTH OF TOPSOIL. TURF AREAS TO HAVE MINIMUM OF 6" DEPTH OF TOPSOIL.

LEGEND NOT TO SCALE

BUILDING

EXISTING TREES

EVERGREEN SHRUB - MEDIUM

EVERGREEN SHRUN - SMALL

CONCRETE PAD

DECOMPOSED GRANITE

SHRUB

TURF

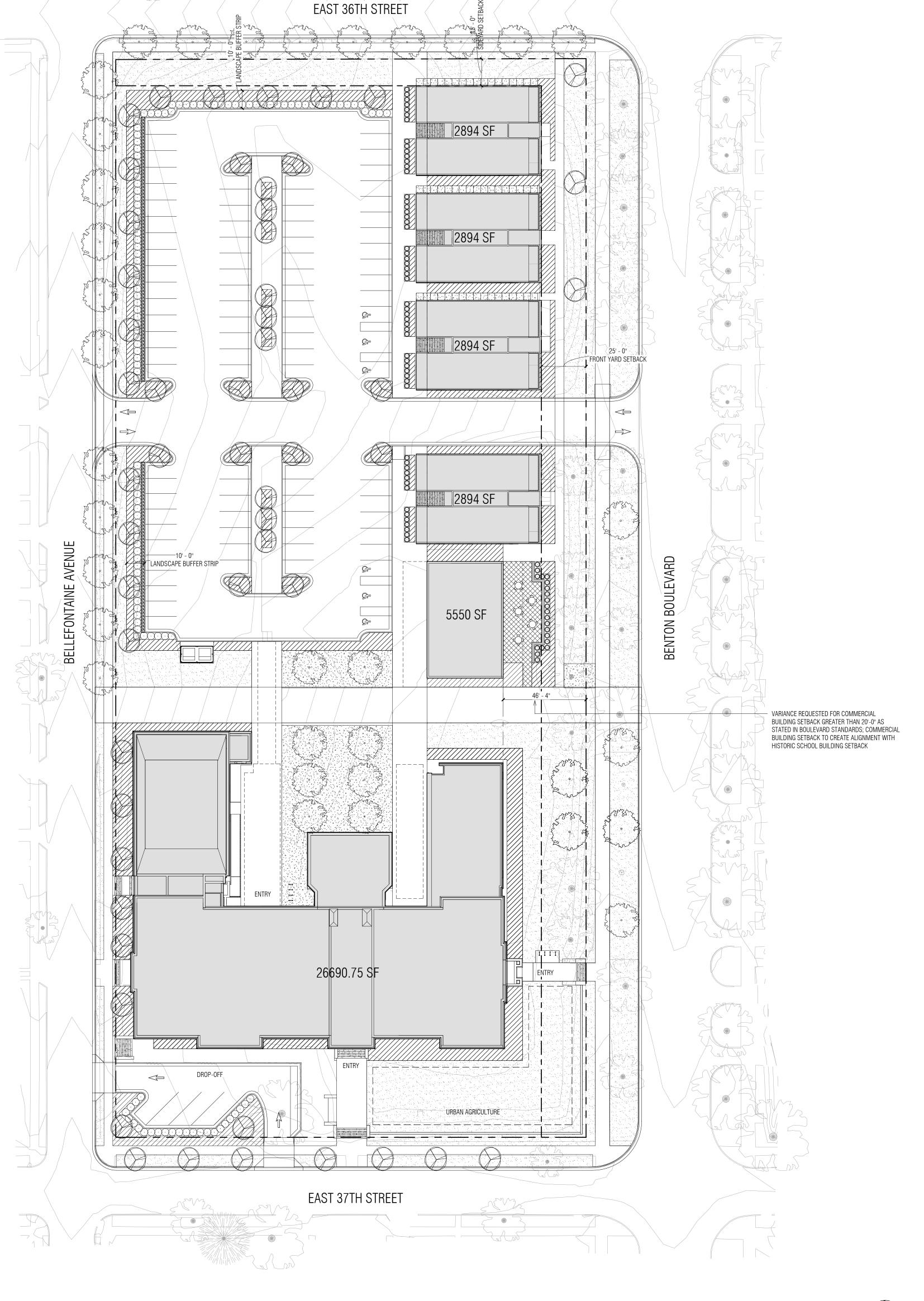
LARGE DECIDUOUS TREES

BRICK PAVERS

—— CONCRETE WALL

			MASTER PLANT SCHEDU	LE		
KEY	QTY.	BOTANICAL NAME	COMMON NAME	SIZE	ROOT	SPACING & REMARKS
	•		OVERSTORY TREES			
GB		Gingko biloba	GINGKO 'PRINCETON SENTRY'	2" CAL.	B&B	SPECIMEN QUANLITY
GT		Gymnocladus dioica	KENTUCKY COFFEETREE	2" CAL.	B&B	8' MIN, HT.
TD		Quercus bicolor	SWAMP WHITE OAK	2" CAL.	B&B	8' MIN, HT.
			UNDERSTORY TREES			•
ZW		Zelkova serrata "wireless"	WIRELESS ZELKOVA	2" CAL.	B&B	8' MIN, HT.
AG		Cercis canadensis	OKLAHOMA REDBUD	2" CAL.	B&B	8' MIN, HT.
BN		Malus- royal raindrops	CRABAPPLE - ROYAL RAINDROPS	2" CAL.	B&B	8' MIN, HT.
MV		Magnolia virginiana	SWEET BAY MAGNOLIA	2" CAL.	B&B	MULTI-STEMMED
	•	1 0 0	SHRUB			-
AH2		Amsonia hubrichtii	ARKANSAS BLUE-STAR	18" HT MIN.	1 GAL.	30" O.C.
RG		Rhus aromatica 'gro-low'	GRO-LOW FRAGRANT SUMAC	18" HT MIN.	5 GAL.	60" O.C.
SGJ		Juniperus chinensis 'sea green'	SEA GREEN JUNIPER	18" HT MIN.	5 GAL.	60" O.C.
IK		Ilex glabra 'shamrock'	INKBERRY HOLLY	18" HT MIN.	3 GAL.	40" O.C.
			PERENNIALS			
EP		Echinacea purpurea	PURPLE CONEFLOWER	12" HT MIN.	1 GAL.	12'O.C.
CV		Coreposis verticillata 'moonbeam'	THREADLEAF COREOPSIS	12" HT MIN.	1 GAL.	24" O.C.
AC3		Achillea 'coronation gold'	HYBRID YARROW	12" HT MIN.	1 GAL.	30" O.C.
EY		Eryngium yuccifolium	RATTLESNAKE MASTER	18" HT MIN.	1 GAL.	1'-6" TRIANGULAR SPACING
LS		Liatris spicata	BLAZING STAR	18" HT MIN.	1 GAL.	1'-6" TRIANGULAR SPACING
PA		Perovskia atriplicifolia	RUSSIAN SAGE	18" HT MIN.	1 GAL.	1'-6" TRIANGULAR SPACING
			GRASSES			
SS		Schizachyrium scoparium 'the blues'	THE BLUES LITTLE BLUESTEM	24' HT MIN.	3 GAL.	24" O.C.
SH		Sporobolus heterolepis	PRAIRIE DROPSEED-"TARA"	12" HT MIN.	1 GAL.	1'-6" TRIANGULAR SPACING
CL		Chasmanthium latifolium	NORTHERN SEA OATS	12" HT MIN.	1 GAL.	1'-6" TRIANGULAR SPACING
JE		Juncus effusus	SOFT RUSH	12" HT MIN.	1 GAL.	1'-6" TRIANGULAR SPACING
PV-PT		Panicum virgatum 'Purple Tears'	PURPLE TEARS SWITCH GRASS	18" HT MIN.	1 GAL.	1'-6" TRIANGULAR SPACING
PV-S		Panicum virgatum 'Shenandoah'	SHENANDOAH RED SWITCH GRASS	18" HT MIN.	1 GAL.	1'-6" TRIANGULAR SPACING
	•		GROUNDCOVERS			
РО		Polygonatum odoratum 'variegatum'	SOLOMON 'S-SEAL'	10" MIN. HT.	1 GAL.	12" O.C.
			SOD/SEED			
TT		Turf type tall fescue	TURF TYPE TALL FESCUE VARIETY		SOD	







2460 Pershing Road, Suite 100, Jackson County, Kansas City MO 64108 p.816.783.1500 f.816.783.1501 MO State Certificate of Authority #000377 TALIAFERRO & BROWNE, INC 1020 E 8th St, Kansas City, MO 64106 p.816.283.3456 f816.283.0810

**BNIM Architects** 2460 Pershing Road, Suite 100, Jackson County, Kansas City MO 64108 p.816.783.1500 f.816.783.1501 MO State Certificate of Authority #000377 LIGHTWORKS, INC

361B Main, Weston, MO, 64098 p.816.640.9948

#### SANFORD B. LADD SCHOOL **REDEVELOPMENT**

3600 Benton Boulevard Kansas City, MO 64128

**UR Submittal** 

Issued: 08/28/2023 Rev. # Description Date Issued

Project No: 21028.00

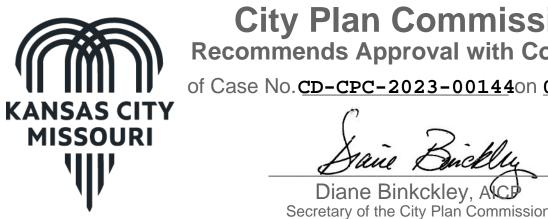
Printed Name - Discipline MO# A-License Number

License Name: Berkebile Nelson Immenschuh McDowell Incorporated

LANDSCAPE PLAN

1/19/2024 2:54:03 PM

Profession Name: Architectural Corp. Licensee Number: 000377



## City Plan Commission Recommends Approval with Conditions

of Case No.CD-CPC-2023-00144on 02/06/24

#### **KEY NOTES**


- 1 WALL MOUNTED SCONCE TYPE LW1 ON EACH RESIDENTIAL ENTRY 'PORCH'. LOCATION AND QUANTITIES TBD. THESE HAVE BEEN INCLUDED IN THE PHOTOMETRIC LIGHTING STUDY BUT DO NOT CONTRIBUTE TO THE OVERALL SITE ILLUMINATION.
  - 2 STRING LIGHTS OR OTHER DECORATIVE EVENT LIGHTING SHALL SUPPLEMENT THE BOLLARD LIGHTING TYPE LB2 IN THE
  - INCREASED ILLUMINATION AT DRIVE ENTRIES WHERE PEDESTRIAN/VEHICLE TRAFFIC INTERSECTS.

GARDEN/GATHERING AREA.

2460 Pershing Road, Suite 100, Jackson County, Kansas City MO 64108 p.816.783.1500 f.816.783.1501 MO State Certificate of Authority #000377 TALIAFERRO & BROWNE, INC 1020 E 8th St, Kansas City, MO 64106

p.816.283.3456 f816.283.0810

BNIM Architects Landscape Architect 2460 Pershing Road, Suite 100, Jackson County, Kansas City MO 64108 p.816.783.1500 f.816.783.1501 MO State Certificate of Authority #000377 LIGHTWORKS, INC Light Engineer 361B Main, Weston MO 64098 p.816.640.9948



Right of Way Line Sidewalk Benton

Sidewalk Front Benton 37th St

Symbol	Tag	Qty	Arrangement	Luminaire	LLF	Label	Description	BUG
				Lumens				Rating
<del></del>	LP1-	6	Single	4266	0.850	LIN-M1075-3000K-TYPE II	LIN-M1075-UNV-L30-4-C(X)-XX-	B1-U0-G2
	2						XX-STD	
0	LP4	9	Single	3093	0.850	I_TWB-SYM-830-MO I_BY93_I_A23	I_BY93_I_A23C	B2-U0-G1
Ī	LW1	5	Single	1319	0.850	PIL_MIMIK_20_M_730_MAIN_07158	071582	B0-U0-G0
Ō	LP3	9	Single	2377	0.850	I_TWB-TP2-730-MO I_E831_I_A74	I_E831_I_A74P	B1-U0-G0
$\odot$	LB2	6	Single	1414	0.850	99058K3_BEGA_IES	BOLLARD TYPE 4 OPTIC	B0-U1-G1
→	LW2	8	Single	701	0.850	33549_BEGA_IES	DECORATIVE WALL SCONCE	B0-U3-G0
<u></u>	LB1	16	Single	550	0.850	99058K4_BEGA_IES_AWB	BOLLARD WITH ASYMMETRIC WIDE OPTIC	B0-U0-G1
<b></b>	LP2- 4	5	Back-Back	4081	0.850	LIN-M1075-3000K-TYPE IV_1	LIN-M1075-UNV-L30-4-C(X)-XX- XX-STD	B1-U0-G2
— <del></del>	LP1- 4	4	Single	4081	0.850	LIN-M1075-3000K-TYPE IV	LIN-M1075-UNV-L30-4-C(X)-XX- XX-STD	B1-U0-G2

2.16

4.7 0.4

0.81 2.5 0.1

### OVERALL SITE PHOTOMETRICS 15' 30' 45' 60' SCALE: 1" = 30'-0"

LW1 MH: 8

\$.9 \$.8 \$.4 DROP-OFF \$.7 \$.9 \$.7 \$.4

1.7 1.1 0.5 0.4 0.6

CH4 1.3 5.6 5.4 5.6 1.5 P4 5 5.5

EAST 36TH STREET

191 1.3 1.2 t.8 t.6 t.5 t.5 t.4 t.3 t.4 t.4 t.4 t.6 t.8 t.3 t.1 t.0 t.9 t.6 t.2 t.6 t.2 t.3 t.7 t.5 t.9 t.9 t.3

0.3 0.1 0.1 0.2 0.6

0.5 0.1 0.1 20.1 0.1 1.0

0.6 0.1 0.1 0.1 0.1 0.9

26690.75 SF

0.2 0.2 0.2 0.2 0.2 0.2 0.3 0.3 0.3 0.3 0.2 0.2 0.3 0.6 1.4 2.4 2.3 1.4 0.8 1.2 1.9 2.5 1.7 1.0 0.6 0.6 1.1 1.2 0.6

MH:3.1 0.1 0.1 0.1 2.1 MH: 3.1

| | b.9 | b.8 | b.7 | | b.8 | b.0 | b.8 | b.6 | b.8 | b.6 | b.8 | b.1 | b.9 | b.8 | b.8 | b.1 | b.8 | b.6 | b.5 | b.7 | b.6 | b.4 | b.7 | b.4 | b.7 | b.4 | b.7 | b.7 | b.8 | b.7 | b.8 | b.7 | b.8 |

1 - M2894 SF - LW2 MH: 6

5550SF

URBAN AGRICULTURE

P3 MH: 13.5

LB1/22 • MH•3.1 • ...

MH. 8 0.9 0.2 0.7 3.0

8.7 0.6 0.5 0.5 0.5 0.8 0.8 0.8 0.7 0.7 0.5 0.7 0.6

\bullet \bulle

b.4 b.6 b.5 b.5 b.6 b.5 b.5 b.5 b.5 b.5

 0.8
 0.6
 0.4
 0.4
 0.5
 0.5
 0.6
 0.5
 0.5
 0.5
 0.5
 0.5
 0.5
 0.5
 0.5
 0.5
 0.5
 0.5
 0.5
 0.5
 0.5
 0.5
 0.5
 0.5
 0.5
 0.5
 0.5
 0.5
 0.5
 0.5
 0.5
 0.5
 0.5
 0.5
 0.5
 0.5
 0.5
 0.5
 0.5
 0.5
 0.5
 0.5
 0.5
 0.5
 0.5
 0.5
 0.5
 0.5
 0.5
 0.5
 0.5
 0.5
 0.5
 0.5
 0.5
 0.5
 0.5
 0.5
 0.5
 0.5
 0.5
 0.5
 0.5
 0.5
 0.5
 0.5
 0.5
 0.5
 0.5
 0.5
 0.5
 0.5
 0.5
 0.5
 0.5
 0.5
 0.5
 0.5
 0.5
 0.5
 0.5
 0.5
 0.5
 0.5
 0.5
 0.5
 0.5
 0.5
 0.5
 0.5
 0.5
 0.5
 0.5
 0.5
 0.5
 0.5
 0.5</td

1.0 b.7 b.6 b.5 b.4 b.8 b.9 b.7 b.9 b.5 b.4 b.6 b.8 b.9

1.0 0.7 0.6 0.4 0.6 0.7 1.0 0.9 0.8 0.7 0.5 0.6 0.9 0.8

1 0.5 0.7 0.5 0.5 0.5 0.5 0.5 0.5 0.5 0.6 0.6 0.5 0.5 0.6 0.6 0.6 0.5

8.5 \$.6 \$.6 \$.4 \$.6 \$.6 \$.6 \$.6 \$.5 \$.5 \$.5 \$.6 \$.5 \$.5

8.9 8.7 8.7 8.6 8.6 8.9 8.9 8.7 8.7 8.4 8.5 8.6 8.6

1.1 b.9 b.7 b.6 b.6 b.8 b.8 b.8 b.7 b.6 b.4 b.5 b.7 b.8

1.4 1.0 0.8 0.5 0.5 0.7 0.6 0.6 0.7 0.5 0.6 0.5 0.5 0.8

1.0 5,9 5.5 5.5 5.7 5.8 1.0 5.7 5.5 5.5 5.6 5.8 1.0

0.8 | 0.7 | 0.6 | 0.4 | 0.5 | 0.5 | 0.6 | 0.5 | 0.5 | 0.3 | 0.3 | 0.4 | 0.6 | 0.9

 8,4
 8.6
 8,5
 8.4
 8.4
 8.4
 8.5
 8.5
 8.3
 8.4
 8.5
 8.5

0.8 0.7 0.5 0.3 <u>0.3</u> 0.4 0.4 0.3 0.5 0.5 0.4 <u>0.6 0.7</u>

8 8.9 8.7 8.6 8.4 8.4 8.7 8.7 8.5 8.7 8.4 8.5 8.6 8.7 8.9

1.0 0.6 0.5 0.4 0.5 0.7 0.8 0.7 0.4 0.4 0.5 0.8 1.2

8 0.8 0.4 0.4 0.4 0.4 0.4 0.5 0.4 0.3 0.4 0.5 0.4

LP1-2 MH: 25 0.9 0.6 0.4 0.5 0.8 1 0.2 0.7 0.5 0.4 0.5 0.7 0.6 MH: 25

LP1-2 1.0 8.7 8.5 8.4 8.6 122 4 8.7 8.5 8.4 8.6 8.5 MH: 25 MH: 25

OMH: 13.5 \$ .6 \$.5 \$ .6 \$.6 \$.6 \$.4 \$.5 \$ .3 \$ .4 \$ .5 -9 b.8 1.8 1.8 1.0 b.8 b.5 b.5 b.6 b.4 b.5 b.6 b.6 b.6 b.6 b.7

2.2 2.2 1.6 1.0 0.5 0.5 0.5 0.4 0.4 0.4 0.4 0.5 0.8 CMH: 13.5 0.6 0.5 (0.5 0.3 0.4 0.5 0.4 0.5 0.4 0.6 0.5

LP1-4 LP1-4 LP2-4 LP2-4 LP2-4 LP1-4 LP1-4

Printed Name - Discipline MO# A-License Number License Name: Berkebile Nelson Immenschuh McDowell Incorporated Profession Name: Architectural Corp.

Project No: 21028.00

Date Issued

SITE PHOTOMETRICS

Licensee Number: 000377

8/22/2023 1:23:44 PM