KAN MI	SAS CITY SSOURI	CITY OF KANSAS CITY, MISSOURI CERTIFICATE OF THE CITY CLERK DOCUMENT TO BE RECORDED JACKSON COUNTY
DATE OF DOCUMENT	: January 25	Sth 2024
DOCUMENT TITLE:	Vacation Or	zdinance 240022
Grantor(s): Name & Address:	SK Design G	Roup INC
Grantee(s) Name & Address:	City of Kare 414-E 12th Str Kame Couroc	as City, MO
LEGAL DESCRIPTION See Page(s)	l: of Exhibit	of the subject document.

The above appears in records and is on file in the Office of the City Clerk, 25th Floor, City Hall, and Kansas City, Missouri. I hereby, certify that this is a true and correct copy of the above ordinance.

IN TESTIMONY WHEREOF, I have set my ha	nd affixed the seal of the City on the 13- day of	
Marilyn Sanders City Clerk	ANS AN AND AND AND AND AND AND AND AND AND	
By Marilyn Sanders City Clerk	- 1850	
Return all Recorded Originals To:	Viscouel mu	

OFFICE OF THE CITY CLERK, 414 E. 12th Street, 25th Floor, Kansas City, Missouri 64106



Legislation Text

File #: 240022

ORDINANCE NO. 240022

Vacating a portion of public right-of-way in District MPD (Master Planned Development) of about 325 feet generally located on St. Louis Avenue west of Santa Fe Street to the Union Pacific Railroad right-of-way; and directing the City Clerk to record certain documents. (CD-ROW-2023-0004)

BE IT ORDAINED BY THE COUNCIL OF KANSAS CITY:

Section 1. That the Council of Kansas City does hereby find and declare that on the 19th day of December, 2023, a petition was filed with the City Clerk of Kansas City by West Bottoms- Propco Master LLC for the vacation of St. Louis Avenue west of Santa Fe Street to the Union Pacific Railroad right-of-way, being described as follows: Commencing At The Southeast Corner Of The Northwest Quarter Of Section 6, Township49 N, Range 33 W; Thence N 01°-55'-34" E Along The East Line Of The NW 1/4 Of Said Section. A Distance Of 999.47 Feet; Thence N 88°-00'-31" W, A Distance Of 200.93 Feet; Thence N 88°-00'-31" W, A Distance 6.00 Feet To The Point Of Beginning; Thence Along The North Right Of Way Line Of Tract WW-6 Described Below, N 88°-00'-31" W, A Distance Of 311.10 Feet; Thence N 61°-11'-45" E, A Distance Of 136.73 Feet; Thence S 88°-00'-31" E, A Distance Of 79.40 Feet; Thence N 02°-08'-43" E, A Distance Of 68.23 Feet; Thence S 87°-51'-17" E, A Distance Of 14.00 Feet; To The North-West Corner Of Tract "WW-7"Thence S 02°-08'-43" W Along The East Line Of Tract "Ww-7" A Distance Of 68.19 Feet To The South-West Corner Of Tract "WW-7" Thence S 88°-00'-31" E Along The South Line Of Tract "WW-7", A Distance Of 106.44 Feet To The South-East Corner Of Tract "WW-7" Thence S 02°-08'-43" W, A Distance

Of 70.00 Feet; To The Point Of Beginning, giving the distinct description of the street to be vacated, and also the names of the persons and corporations owning or claiming to own the property fronting thereon, and that the consent of the persons and corporations owning or claiming to own three-fourths of the front feet of the property immediately adjoining said right-of-way has been obtained in writing, that said consent has been acknowledged as deeds are acknowledged, and was duly filed with the petition for such vacation in the City Clerk's Office.

Section 2. That the Council finds that the City Plan Commission has duly endorsed its approval of this Ordinance hereon.

Section 3. That the Council finds that no private rights will be unreasonably injured or endangered by this vacation and that the public will suffer no unreasonable loss or inconvenience thereby.

Section 4. That the portion of right-of-way of St. Louis Avenue west of Santa Fe Street to the Union Pacific Railroad right-of-way, being described as follows: Commencing At The Southeast Corner Of The Northwest Quarter Of Section 6, Township49 N, Range 33 W; Thence N 01°-55'-34" E Along The East Line Of The NW ¼ Of Said Section, A Distance Of 999.47 Feet; Thence N 88°-00'-31" W, A Distance Of 200.93 Feet; Thence N 88°-00'-31" W, A Distance 6.00 Feet To The Point Of Beginning; Thence Along The North Right Of Way Line Of Tract WW-6 Described Below, N 88°-00'-31" W, A Distance Of 311.10 Feet; Thence N 61°-11'-45" E, A Distance Of 136.73 Feet; Thence S 88°-00'-31" E, A Distance Of 79.40 Feet; Thence N 02°-08'-43" E, A Distance Of 68.23 Feet; Thence S 87°-51'-17" E, A Distance Of 14.00 Feet; To The North-West Corner Of Tract "WW-7"Thence S 02°-08'-43" W Along The East Line Of Tract "Ww-7" A Distance Of 68.19 Feet To The South-West Corner Of Tract "WW-7" Thence S 88°-00'-31" E Along The South Line Of Tract "WW-7", A Distance Of 106.44 Feet To The South-East Corner Of Tract "WW-7" Thence S 02°-08'-43" W, A Distance Of 70.00 Feet; To The Point Of Beginning, be and the same is hereby vacated and subject to the following conditions:

- 1. That Spire has facilities or interests within the right-of-way and will waive objections to the vacation subject to the applicant retaining a utility easement and protecting facilities.
- 2. That Kansas City, Missouri Public Works Street Lighting has facilities or interests within the right-of-way and will waive objections to the vacation subject to the following:
 - a. Pole # SAD0551, arm and luminaire will have to be returned to the city. Flood lights mounted on the same pole, or any pole, do not belong to the City.
 - b. On Pole # SAD0552, luminaire, arm, and wood pole will have to be returned to the City, as well as the mounted traffic signs.
 - c. Overhead wire spans that currently power streetlights between SAD0551

and SAD0552 and between SAD0552 and SAD0553 will have to be removed and returned to the City.

- d. Power to Pole Nos. SAD0553, SAD0637 and SAD0664 will still need to be maintained.
- e. Plans will have to be reviewed and approved by the City's streetlighting engineer.
- f. Any and all costs of the removal of the streetlights and infrastructure will be the responsibility of the applicant.
- 3. That Spectrum Charter has facilities or interests within the right-of-way and will waive objections to the vacation subject to the applicant retaining a utility easement and protecting facilities.
- 4. That Kansas City, Missouri Water Services has facilities or interests within the right-of-way and will waive objections to the vacation subject to the applicant relocating facilities.
- 5. That Evergy has facilities or interests within the right-of-way and will waive objections to the vacation subject to the applicant retaining a utility easement and protecting facilities.

Section 5. That the City Clerk of Kansas City, Missouri, be and is hereby authorized and directed to acknowledge this ordinance as deeds are acknowledged, and to cause this ordinance and the consent of property owners hereinbefore referred to, to be filed for record in the Recorder's Office in Jackson County, Missouri.

Section 6. All Ordinances or parts of Ordinances in conflict with this Ordinance are, in so much as they conflict with this Ordinance, hereby repealed.

Approved as to form: Authenticated as Passed 1850 Sarah Baxter Quinto Senior Associate City Attorney Approved by the City Plan Commission Marilyn Sanders, City Clerk 5 2024 IAN Date Passed Secretary

STATE OF MISSOURI)) ss. COUNTY OF (gackoon)

On the <u>ist</u> day of <u>Aubruary</u>, 2024, before me, a Notary Public in and for said County, personally appeared <u>Marilyn Sanders</u> to me known to be the City Clerk of Kansas City, Missouri, in the above and foregoing ordinance mentioned, and acknowledged the said ordinance to be the act and deed of said Kansas City, duly passed by the Council of said City, and became effective as herein stated.

In Testimony Whereof, I have hereunto set my hand and affixed my official seal at my office in Kansas City, Missouri, the day and year first above written.

My term expires	gan. 23, 20 <u>28</u> .
MONICA SANDERS Notary Public - Notary Seal STATE OF MISSOURI Jackson County My Commission Expires: Jan. 23, 2028 Commission # 20228246	Monica Aandur Notary Public within and for County, Missouri

IN RECORDER'S OFFICE

STATE OF MISSOURI)) ss. COUNTY OF)

I, the undersigned, Recorder of Deeds within and for the County aforesaid, do hereby certify that the foregoing instrument of writing was on the _____ day of _____, A.D. 20____, at _____o'clock _____ minutes M., duly filed for record in this office, and with certificate of acknowledgment thereon endorsed, is recorded in the records of this office in Book ______, at page _____.

In Testimony Whereof, I hereunto set my hand and affix the seal of said office at Kansas City, Missouri, this day and year last aforesaid.

Recorder

By

Deputy



CITY PLAN COMMISSION STAFF REPORT

City of Kansas City, Missouri City Planning & Development Department <u>www.kcmo.gov/cpc</u>

December 19, 2023

Project Name St Louis Avenue- Street Vacation

Docket #9

Request

CD-ROW-2023-00004 Vacation of Public Right of Way

Applicant

Stephen Brefo SK Design Group, Inc 4600 College Ave Unit 100 Overland Park, Kansas 66211

Location Area Zoning Council District County School District 1250 St Louis Ave About 19047 SF Zoning 4th Jackson KANSAS CITY MISSOURI 110

Surrounding Land Uses

North: Mixed Use UR, Zoned UR South: Mixed Use UR, Zoned UR East: Mixed Use UR, Zoned UR West: Mixed Use UR, Zoned UR

Major Street Plan

The City's Major Street does not identify the requested right of way to be vacated

Land Use Plan

The Greater Downtown Area Plan recommends Downtown Mixed Use uses for the subject property.



PROJECT TIMELINE

The application for the subject request was filed on February 24, 2023. Vacations require consent from multiple utility companies. The applicant uploaded all required documents on November 15, 2024.

NEIGHBORHOOD AND CIVIC ORGANIZATIONS NOTIFIED

A public hearing notification is not required for Vacations therefore notice is not sent.

REQUIRED PUBLIC ENGAGEMENT

Public engagement as required by 88-505-12 does not apply to this request.

EXISTING CONDITIONS

The existing street is an improved street which connects Santa Fe Street to Mulberry Street. Union Pacific Railroad Right of Way cuts through this section of St Louis Avenue.

SUMMARY OF REQUEST + KEY POINTS

The applicant is seeking approve a vacation of public right of way of about 331 feet generally located between Santa Fe Street and Union Pacific Railroad Right of Way (Adjacent to Mulberry Street) along St Louis Avenue.

CONTROLLING CASE

Case Number CD-CPC-2022-00078- Ordinance 220555: On June 30, 2022, City Council approved an ordinance which rezoned an area of 22 acres from Districts DX-10, M3-5, and UR to District UR, and approving a development plan which also serves as a preliminary plat to allow for a multi-phase mixed use redevelopment, including a hotel.

PROFESSIONAL STAFF RECOMMENDATION

Docket #9 Recommendation: Approval Subject to Conditions

RELEVANT CASES

Case Number CD-CPC-2023-00051- Approved a Project Plan for the first phase of implementing an approved UR Development Plan on about 2 acres generally located at 1218 Union Ave.

THIS CASE REQUIRED APPROVAL OF A VACATION OF ST LOUIS AVENUE.

VACATION REVIEW

The street requested to be vacated is currently an improved street which connects Santa Fe and Mulberry Streets. Union Pacific Railroad Right of Way cuts through this section of St Louis Avenue. Case CD-CPC-2023-00051 approved a project plan of a mixed-use structure containing an apartment building. This proposal reconfigured the circulation on site and proposed a parking lot where St Louis Avenue is. This vacation is proposed to reduce conflicts with the railroad crossing which cuts diagonally through Mulberry Street and St Louis Avenue. The existing building on the corner of Mulberry Street and St Louis Avenue acts as a blind spot so that cars driving west on St Louis cannot see oncoming traffic or trains.

STREET, ALLEY OR PLAT VACATIONS

In order to determine that no private rights will be unreasonably injured or endangered by the vacation and the public will suffer no unreasonable loss or inconvenience, the city planning and development director, city plan commission, and city council must consider at least the following factors:

88-560-10-A. All property owners adjacent to the right-of-way shall have legal access to another public right-of-way. Such access shall be physically feasible and shall not result in an unreasonable burden or unsafe conditions on the alternate right-of-way.

All adjacent property owners will retain legal access to public right-of-way.

88-560-10-B. The retention of the public right-of-way or subdivision serves no current purposes and no future useful public purpose is anticipated.

The street in question does not serve any future public purpose. The area around the site is to be redeveloped into a mixed-use community.

88-560-10-C. The vacation will not result in a violation of 88-405.

The vacation will not be in violation of 88-405.

88-560-10-D. The vacation shall not disrupt the constructed street network or reduce existing physical connectivity.

The vacation will disrupt the existing street network. However, the request of this vacation will promote safety as the current right of way intersects with railroad right of way at an angle which has a blind spot from oncoming traffic and trains.

88-560-10-E. The vacation shall not result in a dead-end street or alley.

The proposed vacation will not result in a dead-end street or alley, as the proposed vacation eliminates an entire street.

88-560-10-F. The vacation shall not result in street traffic being routed through an alley.

No traffic will be routed through an alley as a result of this vacation.

88-560-10-G. The vacation shall not vacate half the width of a street or alley.

This vacation will not vacate half the width of any street or alley.

88-560-10-H. The right-of-way to be vacated is not on the Major Street Plan. The area being vacated is not on the Major Street Plan.

ATTACHMENTS

- 1. Conditions Report
- 2. Applicants Submittal

PROFESSIONAL STAFF RECOMMENDATION

City staff recommends Approval Subject to Conditions as stated in the conditions report.

Respectfully Submitted,

Matthew Barnes Planner



Plan Conditions

Report Date: December 13, 2023

Case Number: CD-ROW-2023-00004

Project: St Louis Avenue- Street Vacation

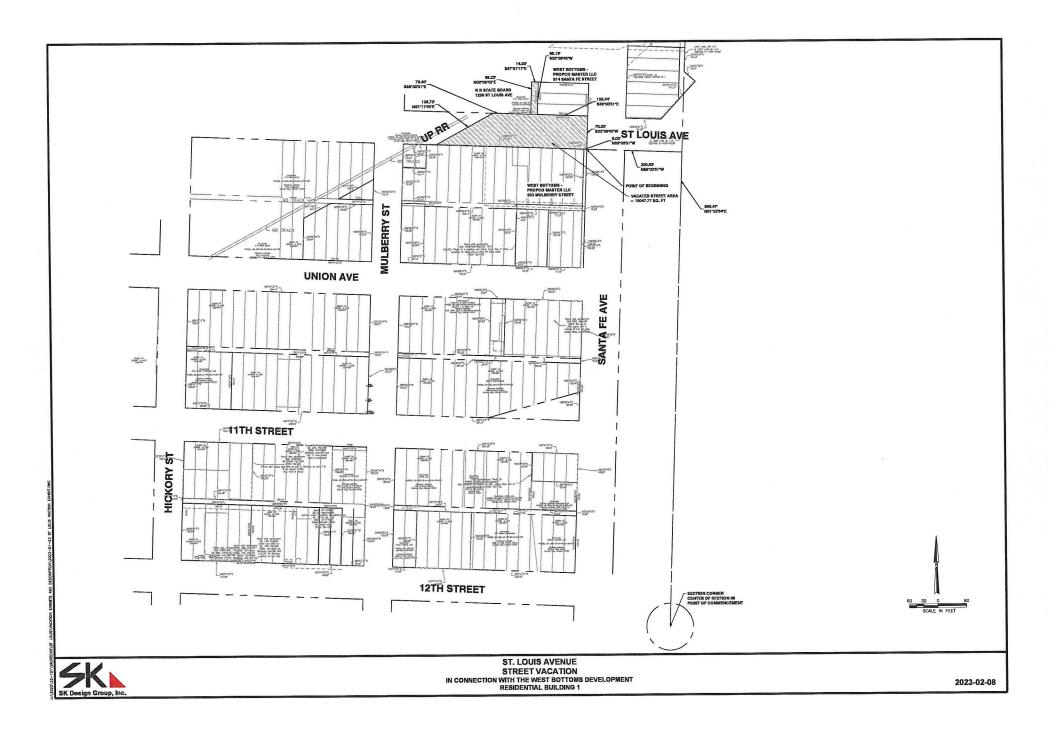
Condition(s) by City Planning and Development Department. Contact Matthew Barnes at (816) 513-8817 / matthew.barnes@kcmo.org with questions.

- 1. That Evergy has facilities or interest within the right of way and will waive objections to the vacation subject to the applicant retaining a utility easement and protecting facilities.
- 2. That KCMO Water Services has facilities or interest within the right of way and will waive objections to the vacation subject to the applicant relocating facilities.
- 3. That Spire has facilities or interest within the right of way and will waive objections to the vacation subject to the applicant retaining a utility easement and protecting facilities.
- 4. That KCMO Public Works- Street Lighting has facilities or interest within the right of way and will waive objections to the vacation subject to the following:
 - 1. Pole # SAD0551, arm & luminaire would have to be returned to the city. Flood lights mounted on same pole, or any pole for that matter, DO NOT belong to the city.

2. On pole # SAD0552, luminaire, arm, and wood pole would have to be returned to the city as well as the mounted traffic signs.

3. Overhead wire spans that currently power our streetlights between SAD0551 and SAD0552 & between SAD0552 and SAD0553 would have to be removed and returned to the city.

- 4. Power to streetlights pole numbers SAD0553, SAD0637 and SAD0664 will still need to be maintained.
- 5. Plans would have to be reviewed and approved by our streetlighting Engineer, Victor Pecina.
- 6. Any and all costs of vacancy of the streetlights and it's infrastructure will be cost to the project/developer
- 5. That Spectrum- Charter has facilities or interest within the right of way and will waive objections to the vacation subject to the applicant retaining a utility easement and protecting facilities.



West Bottoms Redevelopment

Project No. 21.70187.00

Kansas City, Missouri

St. Louis Avenue

STREET VACATION

A STREET VACATION IS PROPOSED OF FOR A STREET SECTION DESCRIBED BELOW, LOCATED IN THE NORTHWEST ¼ OF SECTION 6, TOWNSHIP 49 N, RANGE 33 W IN THE CITY OF KANSAS CITY, JACKSON COUNTY, MISSOURI, DESCRIBED AS:

COMMENCING AT THE SOUTHEAST CORNER OF THE NORTHWEST QUARTER OF SECTION 6, TOWNSHIP 49 N, RANGE 33 W;

THENCE N 01°-55'-34" E ALONG THE EAST LINE OF THE NW ¼ OF SAID SECTION, A DISTANCE OF 999.47 FEET;

THENCE N 88°-00'-31" W, A DISTANCE OF 200.93 FEET;

THENCE N 88°-00'-31" W, A DISTANCE 6.00 FEET TO THE POINT OF BEGINNING;

THENCE ALONG THE NORTH RIGHT OF WAY LINE OF TRACT WW-6 DESCRIBED BELOW, N 88°-00'-31" W, A DISTANCE OF 311.10 FEET;

THENCE N 61°-11'-45" E, A DISTANCE OF 136.73 FEET;

THENCE S 88°-00'-31" E, A DISTANCE OF 79.40 FEET;

THENCE N 02°-08'-43" E, A DISTANCE OF 68.23 FEET;

THENCE S 87°-51'-17" E, A DISTANCE OF 14.00 FEET; TO THE NORTH-WEST CORNER OF TRACT "WW-7";

THENCE S 02°-08'-43" W ALONG THE EAST LINE OF TRACT "WW-7" A DISTANCE OF 68.19 FEET TO THE SOUTH-WEST CORNER OF TRACT "WW-7"

THENCE S 88°-00'-31" E ALONG THE SOUTH LINE OF TRACT "WW-7", A DISTANCE OF 106.44 FEET TO THE SOUTH-EAST CORNER OF TRACT "WW-7"

THENCE S 02°-08'-43" W, A DISTANCE OF 70.00 FEET; TO THE POINT OF BEGINNING

West Bottoms Redevelopment

Project No. 21.70187.00

Kansas City, Missouri

St. Louis Avenue

TRACT "WW-6"

LOT 1 THRU 16, BOTH INCLUSIVE, TOGETHER WITH THE VACATED ALLEY LYING SOUTH OF AND ADJOINING SAID LOTS FROM THE EAST RIGHT OF WAY LINE OF MULBERRY STREET TO A LINE 0.51 FEET EAST OF THE WEST LINE OF LOT 22, EXCEPT THE SOUTH ½ OF SAID VACATED ALLEY THAT LIES NORTH OF AND ADJOINING LOTS 31 AND 32, AND EXCEPT THE NORTH 50 FEET OF LOTS 1 AND 2, AND EXCEPT THE EAST 6 FEET OF LOT 16 TAKEN FOR STREET PURPOSES, ALL IN BLOCK 40, TURNER & CO'S ADDITION, A SUBDIVISION IN KANSAS CITY, JACKSON COUNTY, MISSOURI, ACCORDING TO THE RECORDED PLAT THEREOF, EXCEPT PART IN ROADS AND STREETS.

TRACT "WW-7"

THAT PART OF LOTS 20, 21, AND 22, LYING EAST OF MISSOURI PACIFIC RAILWAY RIGHT OF WAY, BLOCK 29, WEST KANSAS, COMMONLY CALLED WEST KANSAS ADDITION NO. 1, A SUBDIVISION IN KANSAS CITY, JACKSON COUNTY, MISSOURI, ACCORDING TO THE RECORDED PLAT THEREOF.



PETITION FOR VACATION OF STREETS, ALLEYS AND PLATS

City Planning & Development Department City Hall, 414 E. 12th Street, 15th floor; Kansas City, MO 64106-2795 Phone (816) 513-2846 | Fax (816) 513-2838 | <u>www.kcmo.gov/planning</u>

To the Honorable Council of Kansas City, Missouri:

The undersigned, being an owner of real estate fronting and abutting on the portion of the area hereinafter described, for the vacation of which this petition is filed, does hereby petition the Council of Kansas City to pass an ordinance vacating:

Case No. CD-ROW-2023-00004 - A request to vacate a section of street and alley-way along St. Louis Avenue, located in the Northwest ¼ of Section 6, Township 49 North, Range 33 West in the City of Kansas City, Jackson County, Missouri, described as:

COMMENCING AT THE SOUTHEAST CORNER OF THE NORTHWEST QUARTER OF SECTION 6, TOWNSHIP 49 N, RANGE 33 W;

THENCE N 01°-55'-34" E ALONG THE EAST LINE OF THE NW ¼ OF SAID SECTION, A DISTANCE OF 999.47 FEET;

THENCE N 88°-00'-31" W, A DISTANCE OF 200.93 FEET;

THENCE N 88°-00'-31" W, A DISTANCE 6.00 FEET TO THE POINT OF BEGINNING;

THENCE ALONG THE NORTH RIGHT OF WAY LINE OF TRACT WW-6 DESCRIBED BELOW, N 88°-00'-31" W, A DISTANCE OF 311.10 FEET;

THENCE N 61°-11'-45" E, A DISTANCE OF 136.73 FEET; THENCE S 88°-00'-31" E, A DISTANCE OF 79.40 FEET; THENCE N 02°-08'-43" E, A DISTANCE OF 68.23 FEET;

THENCE \$ 87°-51'-17" E, A DISTANCE OF 14.00 FEET; TO THE NORTH-WEST CORNER OF TRACT "WW-7";

THENCE S 02°-08'-43" W ALONG THE EAST LINE OF TRACT "WW-7" A DISTANCE OF 68.19 FEET TO THE SOUTH-WEST CORNER OF TRACT "WW-7";

THENCE S 88°-00'-31" E ALONG THE SOUTH LINE OF TRACT "WW-7", A DISTANCE OF 106.44 FEET TO THE SOUTH-EAST CORNER OF TRACT "WW-7";

THENCE \$ 02°-08'-43" W, A DISTANCE OF 70.00 FEET; TO THE POINT OF BEGINNING.

The undersigned petitioner agrees in consideration of the vacation that if, because of said vacation, any public improvements are to be made, or repaired, or made or repaired by the City on any street, avenue, alley, thoroughfare or public property intersected by the area to be vacated, the cost of such improvements or repairs shall be paid by the undersigned petitioner upon demand from the City.

Filed	, 20	
	by	
City Clerk	Deputy	



PETITION FOR VACATION OF STREETS, ALLEYS AND PLATS

City Planning & Development Department City Hall, 414 E. 12th Street, 15th floor; Kansas City, MO 64106-2795 Phone (816) 513-2846 | Fax (816) 513-2838 | <u>www.kcmo.gov/planning</u>

Following are the names of the property owners owning or claiming to own all the property abutting said area proposed to be vacated:

Owner's name	Legal description of property	Residence of owner
West Bottoms – Propco Master, LLC	(attached)	One Hanover Square New York, NY 10004
(Fergus Campbell, Authorized Signatory)		(Entity Address)

(attach additional sheets if required)

Petitioner

STATE OF New York)ss.

On this <u>lit</u> day of <u>Neverber</u> in the year 2023 before me, a Notary Public in and for said state, personally appeared <u>Fergus</u> <u>Campbell</u>, known to me to be the person who executed the within instrument and acknowledged to me that he/she executed the same for the purposes therein stated, and that he/she knows personally that the persons named on the above and foregoing petition are the persons owning or claiming to own the property set opposite their names, and that they own or claim to own all the property abutting said area to be vacated.

Subscribed and sworn to before me on this 10^{17} day of <u>November</u>, 2023

Notary Public in and for Said County and State

My Commission Expires: 02/21/2027

11 11 11 11

. : /ł ^{is}

MICHELLE R BATTLES Notary Public - State of New York NO. 01BA0001B806 Qualified in Bronx County My Commission Expires Feb 21, 2027



CONSENT TO VACATION OF STREETS, ALLEYS AND PLATS

City Planning & Development Department City Hall, 414 E. 12th Street, 15th floor; Kansas City, MO 64106-2795 Phone (816) 513-2846 | Fax (816) 513-2838 | <u>www.kcmo.gov/planning</u>

Case No. CD-ROW-2023-00004

In the matter of the vacation of:

Case No. CD-ROW-2023-00004 - A request to vacate a section of street and alley-way along St. Louis Avenue, located in the Northwest ¼ of Section 6, Township 49 North, Range 33 West in the City of Kansas City, Jackson County, Missouri, described as:

COMMENCING AT THE SOUTHEAST CORNER OF THE NORTHWEST QUARTER OF SECTION 6, TOWNSHIP 49 N, RANGE 33 W;

THENCE N 01°-55'-34" E ALONG THE EAST LINE OF THE NW ¼ OF SAID SECTION, A DISTANCE OF 999.47 FEET;

THENCE N 88°-00'-31" W, A DISTANCE OF 200.93 FEET;

THENCE N 88°-00'-31" W, A DISTANCE 6.00 FEET TO THE POINT OF BEGINNING;

THENCE ALONG THE NORTH RIGHT OF WAY LINE OF TRACT WW-6 DESCRIBED BELOW, N 88°-00'-31" W, A DISTANCE OF 311.10 FEET;

THENCE N 61°-11'-45" E, A DISTANCE OF 136.73 FEET; THENCE S 88°-00'-31" E, A DISTANCE OF 79.40 FEET; THENCE N 02°-08'-43" E, A DISTANCE OF 68.23 FEET;

THENCE \$ 87°-51'-17" E, A DISTANCE OF 14.00 FEET; TO THE NORTH-WEST CORNER OF TRACT "WW-7";

THENCE \$ 02°-08'-43" W ALONG THE EAST LINE OF TRACT "WW-7" A DISTANCE OF 68.19 FEET TO THE SOUTH-WEST CORNER OF TRACT "WW-7";

THENCE S 88°-00'-31" E ALONG THE SOUTH LINE OF TRACT "WW-7", A DISTANCE OF 106.44 FEET TO THE SOUTH-EAST CORNER OF TRACT "WW-7";

THENCE \$ 02°-08'-43" W, A DISTANCE OF 70.00 FEET; TO THE POINT OF BEGINNING.

Know all men by these presents: That the undersigned, being owners of the real estate described below set opposite our names respectively and immediately adjoining the area for the vacation of which a petition has been filed, do as such abutting owners hereby consent that said area may be vacated in manner and form, as set out in said petition. We severally own the property set opposite our names printed and signed below.

Filed, 20,	
	by
City Clerk	Deputy

:



CONSENT TO VACATION OF STREETS, ALLEYS AND PLATS

City Planning & Development Department City Hall, 414 E. 12th Street, 15th floor; Kansas City, MO 64106-2795 Phone (816) 513-2846 | Fax (816) 513-2838 | www.kcmo.gov/planning

CONSENT OF LIMITED LIABILITY COMPANIES

Case No. CD-ROW-2023-00004

Owner's name	Legal description of property
West Bottoms – Propco Master, LLC (Fergus Campbell, Authorized Signatory) <u>Authorized Signatory</u> (sign)	(Multiple Neighboring Properties Owned by Same Entity) 933 Mulberry Street, Kansas City, MO 64101 Legal Description: TURNER & CO'S ADD LOTS 1 & 2 (EX N 50') & ALL LOTS 3-15 & ALL OF LOT 16 (EX 6') ALSO N 1/2 VAC ALLEY FROM E LI MULBERRY ST TO A PT .51' E OF W LI LOT 22 & TH S 1/2 OF VAC ALLEY FR A PT 914 Santa Fe Street, Kansas City, MO 64101 Legal Description: WEST KANSAS ADD NO 1 ALL THAT PT OF LOT 20 LY E OF ROW OF MISSOURI PAC RY LOTS 21 & 22 BLK 29

(additional sheets attached as required)

STATE OF New York }ss. COUNTY OF New York }ss. On this <u>16</u> day of <u>November</u>, 2023 before me, a Notary Public in and for said state, personally appeared Fergus Campbell, who being by me duly sworn did say that he/she is the managing member of West Bottoms - Propco Master, LLC, a Missouri limited liability company, and that the within instrument was signed and sealed in behalf of said limited liability company by authority of its members, and acknowledged said instrument to be the free act and deed of said limited liability company for the purposes therein stated.

Subscribed and sworn to before me on this <u>10th</u> day of <u>Nounber</u>, 202.3

Notary Public in and for Said County and State

Millhelle R Basser

My Commission Expires: 02/21/2027 ALLAND

3 1

2. 1¹

" (1; s) () ·

MICHELLE R BATTLES Notary Public - State of New York NO. 01BA0001806 **Qualified in Bronx County** Ay Commission Expires Feb 21, 2027



City Planning & Development Department City Hall, 414 E. 12th Street, 15th floor; Kansas City, MO 64106-2795 Phone (816) 513-2846 | Fax (816) 513-2838 | www.kcmo.gov/planning

Case No. CD-ROW-2023-00004

UTILITY CO. EVERGY

Be it known that West Bottoms - Propeo Master, LLC, being owners of real estate abutting on the below described street, alley or plat desires to petition the City of Kansas City, Missouri to pass an ordinance vacating:

A STREET VACATION IS PROPOSED OF FOR A STREET SECTION DESCRIBED BELOW, LOCATED IN THE NORTHWEST 1/4 OF SECTION 6, TOWNSHIP 49 N, RANGE 33 W IN THE CITY OF KANSAS CITY, JACKSON COUNTY, MISSOURI, DESCRIBED AS: COMMENCING AT THE SOUTHEAST CORNER OF THE NORTHWEST QUARTER OF SECTION 6, TOWNSHIP 49 N, RANGE 33 W; THENCE N 01°-55'-34" E ALONG THE EAST LINE OF THE NW 1/4 OF SAID SECTION, A DISTANCE OF 999.47 FEET; THENCE N 88°-00'-31" W, A DISTANCE OF 200.93 FEET;

THENCE N 88°-00'-31" W, A DISTANCE 6.00 FEET TO THE POINT OF BEGINNING;

THENCE ALONG THE NORTH RIGHT OF WAY LINE OF TRACT WW-6 DESCRIBED BELOW, N 889-00'-31" W, A DISTANCE OF 311,10 FEET:

THENCE N 61°-11'-45" E, A DISTANCE OF 136.73 FEET; THENCE S 88°-00'-31" E, A DISTANCE OF 79.40 FEET; THENCE N 02°-08'-43" E, A DISTANCE OF 68.23 FEET;

THENCE \$ 87°-51'-17" E, A DISTANCE OF 14.00 FEET; TO THE NORTH-WEST CORNER OF TRACT "WW-7";

THENCE \$ 02°-08'-43" W ALONG THE EAST LINE OF TRACT "WW-7" A DISTANCE OF 68.19 FEET TO THE SOUTH-WEST CORNER OF TRACT "WW-7"

THENCE \$ 88°-00'-31" E ALONG THE SOUTH LINE OF TRACT "WW-7", A DISTANCE OF 106.44 FEET TO THE SOUTH-EAST CORNER OF TRACT "WW-7"

THENCE \$ 02°-08'-43" W, A DISTANCE OF 70.00 FEET; TO THE POINT OF BEGINNING

For the following purpose: For Proposed Residential Development

1. Our utility/agency has facilities or interest within this right of way:

Yes (proceed to #2) No (form complete)

- 2. Our utility/agency:
 - □ has no objections
 - objects to the vacation and will not waive objection under any conditions (describe below)
 - will waive objections subject to the following conditions (describe below)
 - Retain utility easement and protect facilities
 - □ Relocate facilities Other:
- Please discuss objections or conditions with applicant and/or City Staff Prior to returning this form.
- Please return this form to the applicant within 30 days.

MAR CHEEMP Authorized Representative

Return this form to:

Stephen Brefo, PE, Project Manager **Applicant Name**

SK Design Group, Inc. 4600 College Boulevard, Suite 100

Overland Park, KS 66211 Address

doc do Date

913-451-1818 Phone

sbrefo@skdg.com Email



City Planning & Development Department City Hall, 414 E. 12th Street, 15th floor; Kansas City, MO 64106-2795 Phone (816) 513-2846 | Fax (816) 513-2838 | www.kcmo.gov/planning

Case No. <u>CD-ROW-2023-00004</u>

UTILITY CO. KCMO WATER SERVICES

Be it known that <u>West Bottoms - Propoo Master, LLC</u>, being owners of real estate abutting on the below described street, alley or plat desires to petition the City of Kansas City, Missouri to pass an ordinance vacating:

A STREET VACATION IS PROPOSED OF FOR A STREET SECTION DESCRIBED BELOW, LOCATED IN THE NORTHWEST ¼ OF SECTION 6, TOWNSHIP 49 N, RANGE 33 W IN THE CITY OF KANSAS CITY, JACKSON COUNTY, MISSOURI, DESCRIBED AS: COMMENCING AT THE SOUTHEAST CORNER OF THE NORTHWEST QUARTER OF SECTION 6, TOWNSHIP 49 N, RANGE 33 W; THENCE N 01°-55'-34" E ALONG THE EAST LINE OF THE NW ¼ OF SAID SECTION, A DISTANCE OF 999.47 FEET;

THENCE N 88°-00'-31" W, A DISTANCE OF 200.93 FEET;

THENCE N 88°-00'-31" W, A DISTANCE 6.00 FEET TO THE POINT OF BEGINNING;

THENCE ALONG THE NORTH RIGHT OF WAY LINE OF TRACT WW-6 DESCRIBED BELOW, N 88°-00'-31" W, A DISTANCE OF 311.10 FEET;

THENCE N 61°-11'-45" E, A DISTANCE OF 136.73 FEET; THENCE S 88°-00'-31" E, A DISTANCE OF 79.40 FEET; THENCE N 02°-08'-43" E, A DISTANCE OF 68.23 FEET;

THENCE S 87°-51'-17" E, A DISTANCE OF 14.00 FEET; TO THE NORTH-WEST CORNER OF TRACT "WW-7";

THENCE S 02°-08'-43" W ALONG THE EAST LINE OF TRACT "WW-7" A DISTANCE OF 68.19 FEET TO THE SOUTH-WEST CORNER OF TRACT "WW-7"

THENCE \$ 88°-00'-31" E ALONG THE SOUTH LINE OF TRACT "WW-7", A DISTANCE OF 106.44 FEET TO THE SOUTH-EAST CORNER OF TRACT "WW-7"

THENCE \$ 02°-08'-43" W, A DISTANCE OF 70.00 FEET; TO THE POINT OF BEGINNING

For the following purpose: For Proposed Residential Development

1. Our utility/agency has facilities or interest within this right of way:

□ Yes (proceed to #2) □ No (form complete)

2. Our utility/agency:

has no objections

□ objects to the vacation and will not waive objection under any conditions (describe below)

- vill waive objections subject to the following conditions (describe below)
 - □Retain utility easement and protect facilities
 - Relocate facilities
 - □Other:___

Please discuss objections or conditions with applicant and/or City Staff Prior to returning this form.

Please eturn this form to the applicant within 30 days.

Authorized Representative

126/2023

Stephen Brefo, PE, Project Manager	913-451-1818
Applicant Name	Phone
SK Design Group, Inc. 4600 College Boulevard, Suite 100	
Overland Park, KS 66211	sbrefo@skdg.com
Address	Email



City Planning & Development Department City Hall, 414 E. 12th Street, 15th floor; Kansas City, MO 64106-2795 Phone (816) 513-2846 | Fax (816) 513-2838 | www.kcmo.gov/planning

Case No. <u>CD-ROW-2023-00004</u>

UTILITY CO. SPIRE

Be it known that <u>West Bottoms - Propco Master, LLC</u>, being owners of real estate abutting on the below described street, alley or plat desires to petition the City of Kansas City, Missouri to pass an ordinance vacating:

A STREET VACATION IS PROPOSED OF FOR A STREET SECTION DESCRIBED BELOW, LOCATED IN THE NORTHWEST 1/4 OF SECTION 6, TOWNSHIP 49 N, RANGE 33 W IN THE CITY OF KANSAS CITY, JACKSON COUNTY, MISSOURI, DESCRIBED AS:

COMMENCING AT THE SOUTHEAST CORNER OF THE NORTHWEST QUARTER OF SECTION 6, TOWNSHIP 49 N, RANGE 33 W;

THENCE N 01°-55'-34" E ALONG THE EAST LINE OF THE NW ¼ OF SAID SECTION, A DISTANCE OF 999.47 FEET;

THENCE N 88°-00'-31" W, A DISTANCE OF 200.93 FEET;

THENCE N 88°-00'-31" W, A DISTANCE 6.00 FEET TO THE POINT OF BEGINNING;

THENCE ALONG THE NORTH RIGHT OF WAY LINE OF TRACT WW-6 DESCRIBED BELOW, N 88°-00'-31" W, A DISTANCE OF 311.10 FEET;

THENCE N 61°-11'-45" E, A DISTANCE OF 136.73 FEET; THENCE S 88°-00'-31" E, A DISTANCE OF 79.40 FEET; THENCE N 02°-08'-43" E, A DISTANCE OF 68.23 FEET;

THENCE \$ 87°-51'-17" E, A DISTANCE OF 14.00 FEET; TO THE NORTH-WEST CORNER OF TRACT "WW-7";

THENCE S 02°-08'-43" W ALONG THE EAST LINE OF TRACT "WW-7" A DISTANCE OF 68.19 FEET TO THE SOUTH-WEST CORNER OF TRACT "WW-7"

THENCE S 88°-00'-31" E ALONG THE SOUTH LINE OF TRACT "WW-7", A DISTANCE OF 106.44 FEET TO THE SOUTH-EAST CORNER OF TRACT "WW-7"

THENCE S 02°-08'-43" W, A DISTANCE OF 70.00 FEET; TO THE POINT OF BEGINNING

For the following purpose: For Proposed Residential Development

1. Our utility/agency has facilities or interest within this right of way:

2. Our utility/agency:

□ has no objections

, objects to the vacation and will not waive objection under any conditions (describe below)

will waive objections subject to the following conditions (describe below)

Retain utility easement and protect facilities Relocate facilities

- □Other:____
- Please discuss objections or conditions with applicant and/or City Staff Prior to returning this form.
- Please return this form to the applicant within 30 days.

Johnny Strauss - Right of Way Representative for Spire John L. Strauss Authorized Representative	March 20, 2023 Date
Return this form to:	
Stephen Brefo, PE, Project Manager	913-451-1818

Applicant Name

Phone

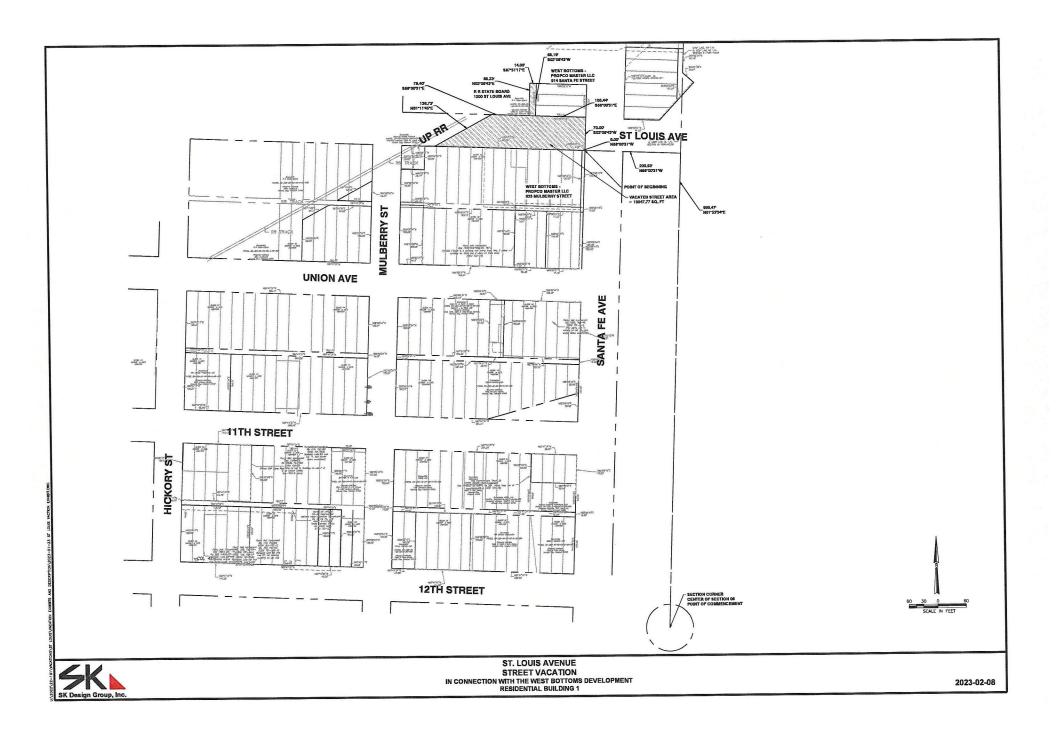
SK Design Group, Inc. 4600 College Boulevard, Suite 100

Overland Park, KS 66211

Address

sbrefo@skdg.com

Email





City Planning & Development Department City Hall, 414 E. 12th Street, 15th floor; Kansas City, MO 64106-2795 Phone (816) 513-2846 | Fax (816) 513-2838 | www.kcmo.gov/planning

CASE NO. CD-ROW-2023-00004

UTILITY CO. KCMO Fire Department

Be it known that West Bottoms - Propco Master, LLC, being owners of real estate abutting on the below described street, alley or plat desires to petition the City of Kansas City, Missouri to pass an ordinance vacating:

A STREET VACATION IS PROPOSED OF FOR A STREET SECTION DESCRIBED BELOW, LOCATED IN THE NORTHWEST ¼ OF SECTION 6, TOWNSHIP 49 N, RANGE 33 W IN THE CITY OF KANSAS CITY, JACKSON COUNTY, MISSOURI, DESCRIBED AS: COMMENCING AT THE SOUTHEAST CORNER OF THE NORTHWEST QUARTER OF SECTION 6, TOWNSHIP 49 N, RANGE 33 W; THENCE N 01°-55'-34" E ALONG THE EAST LINE OF THE NW ¼ OF SAID SECTION, A DISTANCE OF 999,47 FEET; THENCE N 88°-00'-31" W, A DISTANCE OF 200.93 FEET; THENCE N 88°-00'-31" W, A DISTANCE 6.00 FEET TO THE POINT OF BEGINNING;

THENCE ALONG THE NORTH RIGHT OF WAY LINE OF TRACT WW-6 DESCRIBED BELOW, N 88°-00'-31" W, A DISTANCE OF 311.10 FEET;

THENCE N 61°-11'-45" E, A DISTANCE OF 136.73 FEET; THENCE S 88°-00'-31" E, A DISTANCE OF 79.40 FEET; THENCE N 02°-08'-43" E. A DISTANCE OF 68.23 FEET:

THENCE S 87°-51'-17" E, A DISTANCE OF 14.00 FEET; TO THE NORTH-WEST CORNER OF TRACT "WW-7";

THENCE S 02°-08'-43" W ALONG THE EAST LINE OF TRACT "WW-7" A DISTANCE OF 68.19 FEET TO THE SOUTH-WEST CORNER OF TRACT "WW-7"

THENCE \$ 88°-00'-31" E ALONG THE SOUTH LINE OF TRACT "WW-7", A DISTANCE OF 106.44 FEET TO THE SOUTH-EAST CORNER OF TRACT "WW-7"

THENCE S 02°-08'-43" W, A DISTANCE OF 70.00 FEET; TO THE POINT OF BEGINNING

for the following purpose: Proposed residential development

1. Our utility/agency has facilities or interest within this right of way: 💢 No (form complete)

 \Box Yes (proceed to #2)

Our utility/agency: 2.

has no objections N

objects to the vacation and will not waive objection under any conditions (describe below)

- will waive objections subject to the following conditions (describe below)
 - □Retain utility easement and protect facilities **D**Relocate facilities

□Other:

- Please discuss objections or conditions with applicant and/or City Staff Prior to returning this form.
- Please return this form to the applicant within 30 days.

M Schroeder	03/01/2023
Authorized Representative	Date
Return this form to:	
Stephen Brefo, PE, Project Manager Applicant Name SK Design Group, Inc. 4600 College Boulevard, Suite 100	913-451-1818 Phone
Overland Park, KS 66211 Address	sbrefo@skdg.com Email



City Planning & Development Department City Hall, 414 E. 12th Street, 15th floor; Kansas City, MO 64106-2795 Phone (816) 513-2846 | Fax (816) 513-2838 | <u>www.kcmo.gov/planning</u>

Case No. <u>CD-ROW-2023-00004</u>

UTILITY CO. KCMO PUBLIC WORKS - STREETS & TRAFFIC

Be it known that <u>West Bottoms - Propco Master, LLC</u>, being owners of real estate abutting on the below described street, alley or plat desires to petition the City of Kansas City, Missouri to pass an ordinance vacating:

A STREET VACATION IS PROPOSED OF FOR A STREET SECTION DESCRIBED BELOW, LOCATED IN THE NORTHWEST ¼ OF SECTION 6, TOWNSHIP 49 N, RANGE 33 W IN THE CITY OF KANSAS CITY, JACKSON COUNTY, MISSOURI, DESCRIBED AS: COMMENCING AT THE SOUTHEAST CORNER OF THE NORTHWEST QUARTER OF SECTION 6, TOWNSHIP 49 N, RANGE 33 W; THENCE N 01°-55'-34" E ALONG THE EAST LINE OF THE NW ¼ OF SAID SECTION, A DISTANCE OF 999.47 FEET; THENCE N 88°-00'-31" W, A DISTANCE OF 200.93 FEET;

THENCE N 88°-00'-31" W, A DISTANCE 6.00 FEET TO THE POINT OF BEGINNING;

THENCE ALONG THE NORTH RIGHT OF WAY LINE OF TRACT WW-6 DESCRIBED BELOW, N 88°-00'-31" W, A DISTANCE OF 311.10 FEET;

THENCE N 61°-11'-45" E, A DISTANCE OF 136.73 FEET; THENCE S 88°-00'-31" E, A DISTANCE OF 79.40 FEET; THENCE N 02°-08'-43" E, A DISTANCE OF 68.23 FEET;

THENCE S 87°-51'-17" E, A DISTANCE OF 14.00 FEET; TO THE NORTH-WEST CORNER OF TRACT "WW-7";

THENCE S 02°-08'-43" W ALONG THE EAST LINE OF TRACT "WW-7" A DISTANCE OF 68.19 FEET TO THE SOUTH-WEST CORNER OF TRACT "WW-7"

THENCE S 88°-00'-31" E ALONG THE SOUTH LINE OF TRACT "WW-7", A DISTANCE OF 106.44 FEET TO THE SOUTH-EAST CORNER OF TRACT "WW-7"

THENCE S 02°-08'-43" W, A DISTANCE OF 70.00 FEET; TO THE POINT OF BEGINNING

For the following purpose: For Proposed Residential Development

1. Our utility/agency has facilities or interest within this right of way:

2. Our utility/agency:

- 🕅 has no objections
- □ objects to the vacation and will not waive objection under any conditions (describe below)
- □ will waive objections subject to the following conditions (describe below)
 - □ Retain utility easement and protect facilities
 - □ Relocate facilities
 - □Other:_
- Please discuss objections or conditions with applicant and/or City Staff Prior to returning this form.
- Please return this form to the applicant within 30 days.

 Sam Akula, P.E. KCMO, Public Works Dept,
 7/6/2023

 Authorized Representative
 Date

Stephen Brefo, PE, Project Manager	913-451-1818
Applicant Name	Phone
SK Design Group, Inc. 4600 College Boulevard, Suite 100	
Overland Park, KS 66211	sbrefo@skdg.com
Address	Email



City Planning & Development Department City Hall, 414 E. 12th Street, 15th floor; Kansas City, MO 64106-2795 Phone (816) 513-2846 | Fax (816) 513-2838 | <u>www.kcmo.gov/planning</u>

Case No. CD-ROW-2023-00004

UTILITY CO. KCMO PUBLIC WORKS - STREET LIGHTING

Be it known that <u>West Bottoms - Propco Master, LLC</u>, being owners of real estate abutting on the below described street, alley or plat desires to petition the City of Kansas City, Missouri to pass an ordinance vacating:

A STREET VACATION IS PROPOSED OF FOR A STREET SECTION DESCRIBED BELOW, LOCATED IN THE NORTHWEST ¼ OF SECTION 6, TOWNSHIP 49 N, RANGE 33 W IN THE CITY OF KANSAS CITY, JACKSON COUNTY, MISSOURI, DESCRIBED AS:

COMMENCING AT THE SOUTHEAST CORNER OF THE NORTHWEST QUARTER OF SECTION 6, TOWNSHIP 49 N, RANGE 33 W;

THENCE N 01°-55'-34" E ALONG THE EAST LINE OF THE NW 1/4 OF SAID SECTION, A DISTANCE OF 999.47 FEET;

THENCE N 88°-00'-31" W, A DISTANCE OF 200.93 FEET;

THENCE N 88°-00'-31" W, A DISTANCE 6.00 FEET TO THE POINT OF BEGINNING;

THENCE ALONG THE NORTH RIGHT OF WAY LINE OF TRACT WW-6 DESCRIBED BELOW, N 88°-00'-31" W, A DISTANCE OF 311.10 FEET;

THENCE N 61°-11'-45" E, A DISTANCE OF 136.73 FEET; THENCE S 88°-00'-31" E, A DISTANCE OF 79.40 FEET; THENCE N 02°-08'-43" E, A DISTANCE OF 68.23 FEET;

THENCE \$ 87°-51'-17" E, A DISTANCE OF 14.00 FEET; TO THE NORTH-WEST CORNER OF TRACT "WW-7";

THENCE S 02°-08'-43" W ALONG THE EAST LINE OF TRACT "WW-7" A DISTANCE OF 68.19 FEET TO THE SOUTH-WEST CORNER OF TRACT "WW-7"

THENCE S 88°-00'-31" E ALONG THE SOUTH LINE OF TRACT "WW-7", A DISTANCE OF 106.44 FEET TO THE SOUTH-EAST CORNER OF TRACT "WW-7"

THENCE S 02°-08'-43" W, A DISTANCE OF 70.00 FEET; TO THE POINT OF BEGINNING

For the following purpose: For Proposed Residential Development

1. Our utility/agency has facilities or interest within this right of way:

Yes (proceed to #2)
No (form complete)

2. Our utility/agency:

- has no objections
- □ objects to the vacation and will not waive objection under any conditions (describe below)
- - Relocate facilities

✓Other: See email for instructions

- Please discuss objections or conditions with applicant and/or City Staff Prior to returning this form.
- Please return this form to the applicant within 30 days.

Octavio Moncada Authorized Representative

March 20, 2023 Date

Stephen Brefo, PE, Project Manager	913-451-1818
Applicant Name	Phone
SK Design Group, Inc.	
4600 College Boulevard, Suite 100	
Overland Park, KS 66211	sbrefo@skdg.com
Address	Email

From:	Moncada, Octavio <octavio.moncada@kcmo.org></octavio.moncada@kcmo.org>
Sent:	Monday, March 20, 2023 1:39 PM
То:	Ann Lintecum
Cc:	Stephen Brefo; File; Pecina, Victor; Hadjian, Mahmoud
Subject:	RE: West Bottoms - Vacation at 1200 St Louis Ave Revised Comment Form - KC Streetlighting (22-101)
Attachments:	2023-03-17 Revised Utility Comment Sheet-KC Streetlighting.pdf

Hello,

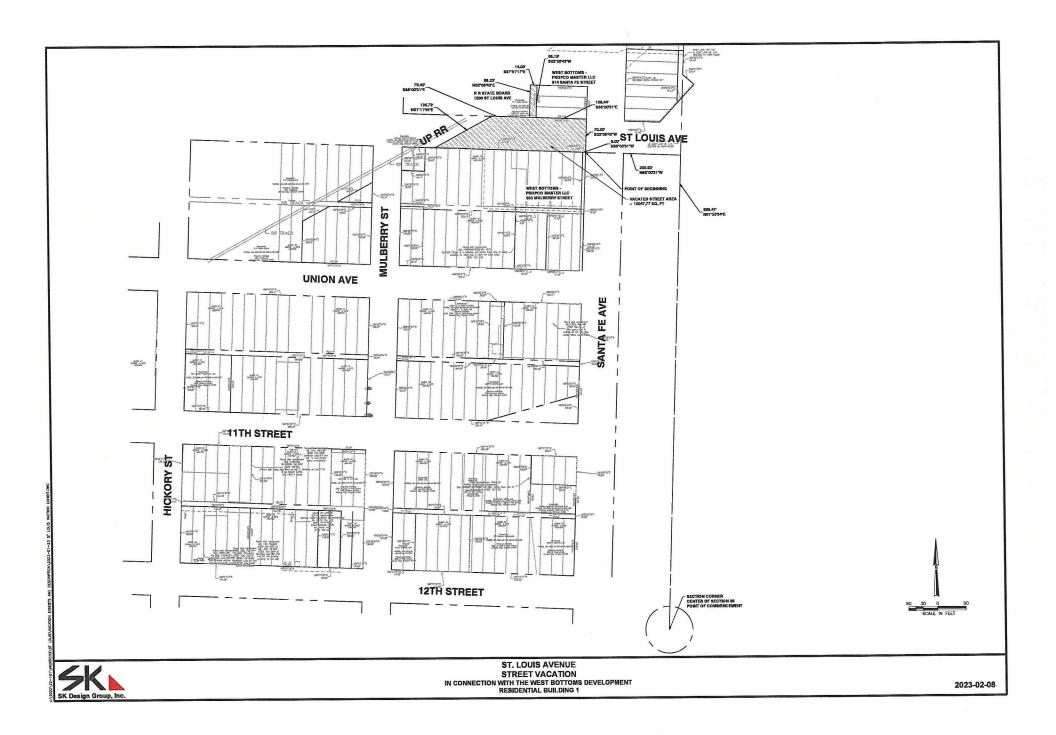
Attached is your vacation form. If approved, the following steps would have to take place for the vacancy of streetlights:

- 1. Pole # SAD0551, arm & luminaire would have to be returned to the city. Flood lights mounted on same pole, or any pole for that matter, *DO NOT* belong to the city.
- 2. On pole # SAD0552, luminaire, arm, and wood pole would have to be returned to the city as well as the mounted traffic signs.
- 3. Overhead wire spans that currently power our streetlights between SAD0551 and SAD0552 & between SAD0552 and SAD0553 would have to be removed and returned to the city.
- 4. Power to streetlights pole numbers SAD0553, SAD0637 and SAD0664 will still need to be maintained.
- 5. Plans would have to be reviewed and approved by our streetlighting Engineer, Victor Pecina.
- 6. Any and all costs of vacancy of the streetlights and it's infrastructure will be cost to the project/developer.

If you have any further question, contact KCMO Public Works Streetlighting personnel.

Thank you,







City Planning & Development Department City Hall, 414 E. 12th Street, 15th floor; Kansas City, MO 64106-2795 Phone (816) 513-2846 | Fax (816) 513-2838 | <u>www.kcmo.gov/planning</u>

Case No. CD-ROW-2023-00004

UTILITY CO. AT&T

Be it known that <u>West Bottoms - Propco Master, LLC</u>, being owners of real estate abutting on the below described street, alley or plat desires to petition the City of Kansas City, Missouri to pass an ordinance vacating:

A STREET VACATION IS PROPOSED OF FOR A STREET SECTION DESCRIBED BELOW, LOCATED IN THE NORTHWEST ¼ OF SECTION 6, TOWNSHIP 49 N, RANGE 33 W IN THE CITY OF KANSAS CITY, JACKSON COUNTY, MISSOURI, DESCRIBED AS:

COMMENCING AT THE SOUTHEAST CORNER OF THE NORTHWEST QUARTER OF SECTION 6, TOWNSHIP 49 N, RANGE 33 W;

THENCE N 01°-55'-34" E ALONG THE EAST LINE OF THE NW 1/4 OF SAID SECTION, A DISTANCE OF 999.47 FEET;

THENCE N 88°-00'-31" W, A DISTANCE OF 200.93 FEET;

THENCE N 88°-00'-31" W, A DISTANCE 6.00 FEET TO THE POINT OF BEGINNING;

THENCE ALONG THE NORTH RIGHT OF WAY LINE OF TRACT WW-6 DESCRIBED BELOW, N 88°-00'-31" W, A DISTANCE OF 311.10 FEET;

THENCE N 61°-11'-45" E, A DISTANCE OF 136.73 FEET; THENCE S 88°-00'-31" E, A DISTANCE OF 79.40 FEET; THENCE N 02°-08'-43" E, A DISTANCE OF 68.23 FEET;

THENCE \$ 87°-51'-17" E, A DISTANCE OF 14.00 FEET; TO THE NORTH-WEST CORNER OF TRACT "WW-7";

THENCE S 02°-08'-43" W ALONG THE EAST LINE OF TRACT "WW-7" A DISTANCE OF 68.19 FEET TO THE SOUTH-WEST CORNER OF TRACT "WW-7"

THENCE S 88°-00'-31" E ALONG THE SOUTH LINE OF TRACT "WW-7", A DISTANCE OF 106.44 FEET TO THE SOUTH-EAST CORNER OF TRACT "WW-7"

THENCE \$ 02°-08'-43" W, A DISTANCE OF 70.00 FEET; TO THE POINT OF BEGINNING

For the following purpose: For Proposed Residential Development

1. Our utility/agency has facilities or interest within this right of way:

Yes	(proceed to #2)	NO.	(form comple	te
			from comple	10

2. Our utility/agency:

- has no objections
- □ objects to the vacation and will not waive objection under any conditions (describe below)
- □ will waive objections subject to the following conditions (describe below)

□ Retain utility easement and protect facilities □ Relocate facilities

- □Other:____
- Please discuss objections or conditions with applicant and/or City Staff Prior to returning this form.
- Please return this form to the applicant within 30 days.

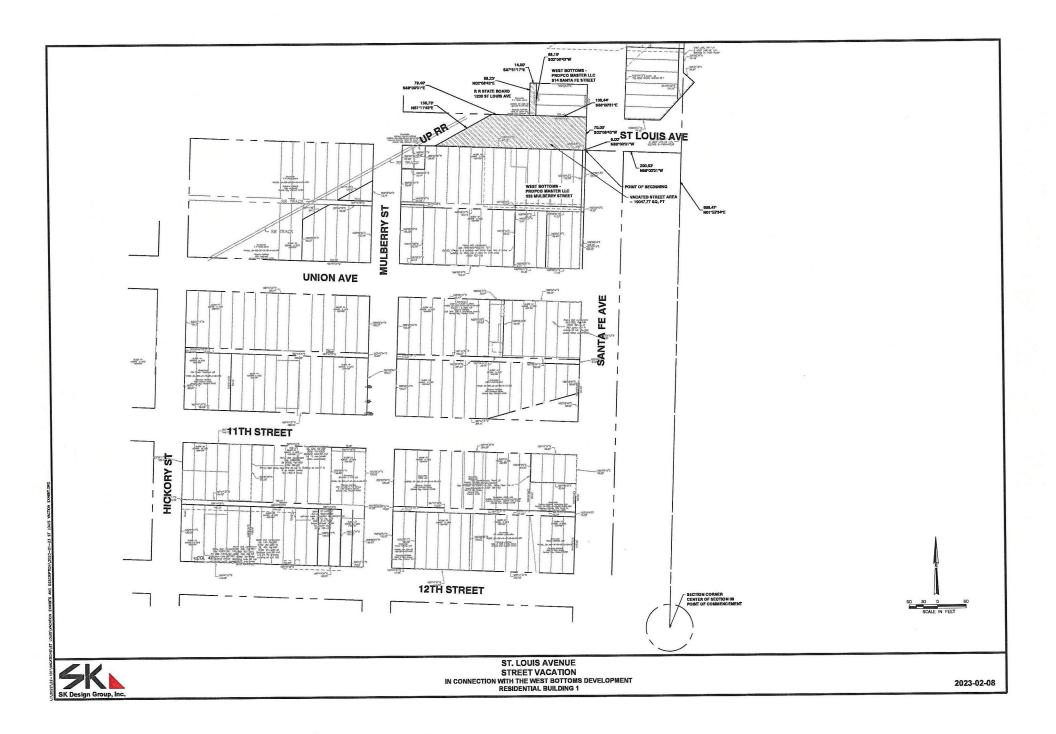
Jeremy Watson

Authorized Representative

Date

7/3/2023

Stephen Brefo, PE, Project Manager	913-451-1818
Applicant Name	Phone
SK Design Group, Inc.	
4600 College Boulevard, Suite 100	
Overland Park, KS 66211	sbrefo@skdg.com
Address	Email





City Planning & Development Department City Hall, 414 E. 12th Street, 15th floor; Kansas City, MO 64106-2795 Phone (816) 513-2846 | Fax (816) 513-2838 | <u>www.kcmo.gov/planning</u>

Case No. CD-ROW-2023-00004

UTILITY CO. SPECTRUM-CHARTER

Be it known that <u>West Bottoms - Propco Master, LLC</u>, being owners of real estate abutting on the below described street, alley or plat desires to petition the City of Kansas City, Missouri to pass an ordinance vacating:

A STREET VACATION IS PROPOSED OF FOR A STREET SECTION DESCRIBED BELOW, LOCATED IN THE NORTHWEST ¼ OF SECTION 6, TOWNSHIP 49 N, RANGE 33 W IN THE CITY OF KANSAS CITY, JACKSON COUNTY, MISSOURI, DESCRIBED AS:

COMMENCING AT THE SOUTHEAST CORNER OF THE NORTHWEST QUARTER OF SECTION 6, TOWNSHIP 49 N, RANGE 33 W;

THENCE N 01°-55'-34" E ALONG THE EAST LINE OF THE NW ¼ OF SAID SECTION, A DISTANCE OF 999.47 FEET;

THENCE N 88°-00'-31" W, A DISTANCE OF 200.93 FEET;

THENCE N 88°-00'-31" W, A DISTANCE 6.00 FEET TO THE POINT OF BEGINNING;

THENCE ALONG THE NORTH RIGHT OF WAY LINE OF TRACT WW-6 DESCRIBED BELOW, N 88°-00'-31" W, A DISTANCE OF 311.10 FEET;

THENCE N 61°-11'-45" E, A DISTANCE OF 136.73 FEET; THENCE S 88°-00'-31" E, A DISTANCE OF 79.40 FEET; THENCE N 02°-08'-43" E, A DISTANCE OF 68.23 FEET;

THENCE \$ 87°-51'-17" E, A DISTANCE OF 14.00 FEET; TO THE NORTH-WEST CORNER OF TRACT "WW-7";

THENCE \$ 02°-08'-43" W ALONG THE EAST LINE OF TRACT "WW-7" A DISTANCE OF 68.19 FEET TO THE SOUTH-WEST CORNER OF TRACT "WW-7"

THENCE \$ 88°-00'-31" E ALONG THE SOUTH LINE OF TRACT "WW-7", A DISTANCE OF 106.44 FEET TO THE SOUTH-EAST CORNER OF TRACT "WW-7"

THENCE \$ 02°-08'-43" W, A DISTANCE OF 70.00 FEET; TO THE POINT OF BEGINNING

For the following purpose: For Proposed Residential Development

1. Our utility/agency has facilities or interest within this right of way:

X Yes (proceed to #2) □ No (form complete)

2. Our utility/agency:

- has no objections
- objects to the vacation and will not waive objection under any conditions (describe below)
- 🕅 will waive objections subject to the following conditions (describe below)

Retain utility easement and protect facilities Relocate facilities

- Please discuss objections or conditions with applicant and/or City Staff Prior to returning this form.
- Please return this form to the applicant within 30 days.

Authorized Representative

-5-2023

Stephen Brefo, PE, Project Manager	913-451-1818
Applicant Name	Phone
SK Design Group, Inc. 4600 College Boulevard. Suite 100	
Overland Park, KS 66211	sbrefo@skdg.com
Address	Email



City Planning & Development Department City Hall, 414 E. 12th Street, 15th floor; Kansas City, MO 64106-2795 Phone (816) 513-2846 | Fax (816) 513-2838 | <u>www.kcmo.gov/planning</u>

Case No. CD-ROW-2023-00004

UTILITY CO. VICINITY

Be it known that <u>West Bottoms - Propco Master, LLC</u>, being owners of real estate abutting on the below described street, alley or plat desires to petition the City of Kansas City, Missouri to pass an ordinance vacating:

A STREET VACATION IS PROPOSED OF FOR A STREET SECTION DESCRIBED BELOW, LOCATED IN THE NORTHWEST ¹/₄ OF SECTION 6, TOWNSHIP 49 N, RANGE 33 W IN THE CITY OF KANSAS CITY, JACKSON COUNTY, MISSOURI, DESCRIBED AS:

COMMENCING AT THE SOUTHEAST CORNER OF THE NORTHWEST QUARTER OF SECTION 6, TOWNSHIP 49 N, RANGE 33 W;

THENCE N 01°-55'-34" E ALONG THE EAST LINE OF THE NW ¼ OF SAID SECTION, A DISTANCE OF 999.47 FEET;

THENCE N 88°-00'-31" W, A DISTANCE OF 200.93 FEET;

THENCE N 88°-00'-31" W, A DISTANCE 6.00 FEET TO THE POINT OF BEGINNING;

THENCE ALONG THE NORTH RIGHT OF WAY LINE OF TRACT WW-6 DESCRIBED BELOW, N 88°-00'-31" W, A DISTANCE OF 311.10 FEET;

THENCE N 61°-11'-45" E, A DISTANCE OF 136.73 FEET; THENCE S 88°-00'-31" E, A DISTANCE OF 79.40 FEET; THENCE N 02°-08'-43" E, A DISTANCE OF 68.23 FEET;

THENCE S 87°-51'-17" E, A DISTANCE OF 14.00 FEET; TO THE NORTH-WEST CORNER OF TRACT "WW-7";

THENCE S 02°-08'-43" W ALONG THE EAST LINE OF TRACT "WW-7" A DISTANCE OF 68.19 FEET TO THE SOUTH-WEST CORNER OF TRACT "WW-7"

THENCE S 88°-00'-31" E ALONG THE SOUTH LINE OF TRACT "WW-7", A DISTANCE OF 106.44 FEET TO THE SOUTH-EAST CORNER OF TRACT "WW-7"

THENCE \$ 02°-08'-43" W, A DISTANCE OF 70.00 FEET; TO THE POINT OF BEGINNING

For the following purpose: For Proposed Residential Development

1. Our utility/agency has facilities or interest within this right of way:

	(proceed to #2)	(former consulate)
L Les		(form complete)

2. Our utility/agency:

- has no objections
- □ objects to the vacation and will not waive objection under any conditions (describe below)
- □ will waive objections subject to the following conditions (describe below)

□ Retain utility easement and protect facilities □ Relocate facilities

- □Other:
- Please discuss objections or conditions with applicant and/or City Staff Prior to returning this form.
- Please return this form to the applicant within 30 days.

Craig McNiel, Vicinity Distribution Supervisor	Craig Mcnisl	3/20/2023
Authorized Representat	ive /	Date

Stephen Brefo, PE, Project Manager	913-451-1818
Applicant Name	Phone
SK Design Group, Inc. 4600 College Boulevard, Suite 100	-
Overland Park, KS 66211	sbrefo@skdg.com
Address	Email