

# **CITY PLAN COMISSION REPORT**

City of Kansas City, Missouri City Panning & Development Department <u>www.kcmo.gov/cpc</u>

#### **Project Name**

Belleview Mixed Use Development Hearing Date August 2, 2022

#### Docket # Request

9

CD-CPC-2022-00107 Rezoning to UR/MPD

#### Applicant

Sean Slattery Eldorado Inc

#### Owner

The Dylan at 4711 Belleview LLC Vantrust Real Estate II LLC

Location4711 Belleview AveAreaAbout 1.3 acresZoningMPD & R-1.5Council District4thCountyJacksonSchool DistrictKansas City MO 110

#### Surrounding Land Uses

North – residential use, zoned R-1.5, R-0.5 South – office, commercial use, zoned UR East – residential use, zoned R-0.5 West – residential use, zoned R-1.5, R-0.5

#### Land Use Plan

The Midtown/Plaza Area Plan recommends Office/Residential. Long Range Planning is not requiring an area plan amendment.

#### Major Street Plan

The subject site is not adjacent to any rights of way on the Major Street Plan

#### APPROVAL PROCESS



#### NEIGHBORHOOD AND CIVIC ORGANIZATIONS NOTIFIED

The subject property is located within the West Plaza Neighborhood Association. Notice of the public hearing was sent to surrounding properties within 300 feet.

#### **REQUIRED PUBLIC ENGAGEMENT**

Public engagement as required by 88-505-12 applies to this request. The applicant hosted a public meeting on July 26, 2022. A summary of the meeting is attached to this report.

#### **EXISTING CONDITIONS**

The subject site is currently eight parcels that are a mix of vacant land, parking lot, and existing buildings. The site is zoned MPD, with the southernmost parcel zoned R-1.5. There is a small portion of public alley located at the southeasternmost portion of the site that extended north at some point in time but was previously vacated.

#### SUMMARY OF REQUEST

CD-CPC-2022-00107 - A request to approve a Rezoning to MPD (Master Planned Development) from District MPD and District R-1.5 and approving a preliminary development plan to allow the construction of a mixed-use building containing 320 dwelling units and retail/restaurant space on about 1.3 acres generally located at the northeast corner of Belleview Ave and W 48th St.

#### **KEY POINTS**

Mixed Use Development

#### **PROFESSIONAL STAFF RECOMMENDATION**

Docket # Recommendation 9 Approval with conditions

#### CONTROLLING CASE

**14292-MPD-1 – Ordinance No. 170343** - To consider approval of a major amendment to an MPD development plan in District MPD (Master Planned Development), to allow for 170 unit multi-family apartment building.

#### RELATED RELEVANT CASES

No relevant cases found

#### HISTORY

The subject site is made up of eight parcels. There have been multiple attempts to develop a high density residential project using seven parcels within the subject site. The previously approved MPD zoning and preliminary development plan (Case no. 14292-MPD-1) for this site was approved in 2017. This project proposed a six-story building with 170 units. There was another proposed development that was reviewed by City staff, but never heard by the City Plan Commission.

#### **PLAN REVIEW**

The proposed plan consists of a 12-story mixed-use building containing 320 dwelling units as well as ground floor retail and restaurant space. The proposed development will span across eight existing parcels that will be combined by the developer through the County. In addition to the above ground development, four levels of parking will be provided—three of which will be underground, and one will be at-grade to provide a total of 414 parking stalls. The underground parking garage can be accessed at two points on Belleview Ave. One access point is in the middle the subject property, for both ingress and egress. The second access point is at the northwest corner of the subject site, which is an entrance-only to the parking garage. There is an exit point on the development. The plans show the main retail space will be at the southwest corner of the development and accessible at street-level. The other retail/restaurant, amenity space, and leasing office will be located along the elevated amenity deck on the second level of the building. Multiple sets of stairs are shown to extend from the sidewalk up to the leasing office and elevated amenity deck, which also includes outdoor space and pool for residents. This property is located within the Plaza Bowl Concept area, and not within the Plaza Bowl Overlay.

A Traffic Impact Study (TIS) was required by the Public Works Department for this project. Currently, W 48<sup>th</sup> St is a one-way street; however, the scope of the TIS is based on W 48<sup>th</sup> St being a two-way street. At this time, the applicant is still working to gather the required signatures of adjacent property owners to allow the section of W 48<sup>th</sup> St, between Belleview Ave and Roanoke Pkwy, to become a two-way street. Until all the signatures are obtained, the TIS cannot be approved. Staff has conditioned the need for TIS approval prior to submitting an MPD Final Plan, which is required prior to building permit.

Landscaping is shown on the plans primarily in the amenity deck area, as well as the required street trees in the public right of way. Some of the street tree species proposed include Maple, Oak, and Elm. The landscape plan will be subject to further review upon the submittal of an MPD Final Plan.

Proposed elevations show the use of fiber cement panel, exposed concrete, transparent glazing, ceramic tile for accent, brick patterns, and metal fabrications to screen the parking garage area. Building materials will be subject to further review during the MPD Final Plan process.

Use-specific (88-300) and Dev	elopment stand	1aras (88-400)	
Standards	Applicability	Meets	More Information
Boulevard and Parkway Standards (88-323)	No	N/A	
Parkland Dedication (88-408)	Yes	Subject to conditions	
Parking and Loading Standards (88-420)	Yes	Yes	
Landscape and Screening Standards (88-425)	Yes	Subject to conditions	Landscaping affidavit required prior to Certificate of Occupancy.

#### Use-Specific (88-300) and Development Standards (88-400)

4711 Belleview Mixed Use Developme	ent	City Plan Commission Staff Repo August 2, 2022	Docket #9
Outdoor Lighting Standards (88-430)	Yes	Yes	
Sign Standards (88-445)	Yes	Subject to conditions	All future proposed signage shall comply with 88-445.
Pedestrian Standards (88-450)	Yes	Yes	

#### PLAN ANALYSIS

#### **Rezoning Analysis**

In reviewing and making decisions on proposed zoning map amendments, the city planning and development director, city plan commission, and city council must consider at least the following factors:

#### 88-515-08-A. Conformance with adopted plans and planning policies;

The Area Plan recommends Office/Residential. Mixed use is generally encouraged throughout the Midtown/Plaza Area Plan, therefore, the Long Range Planning Division did not require an area plan amendment.

#### 88-515-08-B. Zoning and use of nearby property;

The subject site is surrounded by a variety of residential districts that allow for different densities. Additionally, there are commercial districts nearby. The proposed zoning of MPD to allow for a mixed-use development is consistent with the surrounding uses.

#### 88-515-08-C. Physical character of the area in which the subject property is located;

The surrounding area contains a variety of building types at varying heights. Both the proposed building type and height will conform to the physical context of the Plaza area.

#### 88-515-08-D. Whether public facilities (infrastructure) and services will be adequate to

#### serve development allowed by the requested zoning map amendment;

The existing infrastructure is in place to serve the proposed use and will be updated if required by the corresponding City department.

# 88-515-08-E. Suitability of the subject property for the uses to which it has been restricted under the existing zoning regulations;

The existing zoning of the majority of the site is MPD. There was a previously approved MPD preliminary development plan that allowed a residential development containing 170 units. Without rezoning the to a new MPD, the only development permitted on the site is the previously approved project that was designed by a different developer. Additionally, the previously approved MPD did not include the southernmost parcel on Belleview Ave and W 48<sup>th</sup>. Now that the additional parcel has been acquired, the project can extend all the way to W 48<sup>th</sup> St, but it must be included in the rezoning to MPD as well, as it is currently zoned R-1.5.

#### 88-515-08-F. Length of time the subject property has remained vacant as zoned;

There are some existing buildings on the southern portion of the site that will be demolished; however most of the subject site has been vacant since about 2012, or has contained parking lots with nothing built on the parcels.

#### 88-515-08-G. The extent to which approving the rezoning will detrimentally affect nearby properties;

In staff's opinion, the proposed rezoning would not detrimentally affect nearby properties. This development will increase rental housing opportunities, while providing street activation.

88-515-08-H. The gain, if any, to the public health, safety, and welfare due to denial of the application, as compared to the hardship imposed upon the landowner, if any, as a result of denial of the application.

City Plan Commission Staff Report August 2, 2022

Denial of the rezoning would restrict the type of development permitted on the site. The previous developer abandoned the MPD plan project, so the site remains as undeveloped land with some parking lots and buildings in disrepair. Allowing the rezoning will provide a more useable site that users will benefit from, as most people do not benefit from the site in its current state.

#### Plan Review Criteria (88-516-05)

In order to be approved, the plan must comply with all of the following criteria:

88-516-05-A. The plan must comply with all standards of this zoning and development code and all other applicable city ordinances and policies, (Note: this provision is not intended to prohibit an applicant from seeking a variance or other form of relief authorized under this zoning and development code or other applicable ordinances, when authorized.)

The development plan complies with the applicable sections of the Zoning and Development Code and Area Plan recommendation subject to the conditions attached to this report. Additionally, the Midtown/Plaza Area Plan shows the subject site within the Plaza Bowl Concept area, not the Plaza Bowl Overlay District. The Bowl Concept is a height recommendation for new buildings based on their location. On the subject site, the height recommendation is a maximum of 130 ft. The proposed building exceeds this recommendation; however, it is difficult to design a building to comply with the Bowl Concept in this area due to the grade change and the surrounding context. Many other buildings nearby the subject site also exceed the Bowl Concept. The applicant has worked well with staff to bring the height down slightly to get closer to the recommended height maximum even though it is not a requirement and the MPD zoning allows flexibility from standards in the Zoning and Development Code and accompanying plans.

88-516-05-B. The proposed use must be allowed in the district in which it is located.

The proposed rezoning to MPD will allow for the development plan including the building and all its proposed uses. Eligibility for this proposed rezoning to MPD is granted by 88-280-01-A-3 – Mixed Use Development.

88-516-05-C. Vehicular ingress and egress to and from the site, and circulation within the site must provide for safe, efficient and convenient movement of traffic not only within the site but on adjacent roadways.

Proposed vehicular ingress and egress to the site is located on Belleview Ave and the private drive on the east side of the subject site. There are two access points propose off Belleview Ave that will lead to the underground parking garage. The access through the private drive area will be a right-out exit only. W 48<sup>th</sup> St is currently a one-way street, and the applicant has provided a traffic impact study (TIS) with the scope of it being a two-way street. The applicant must receive enough signatures from adjacent property owners consenting to changing W 48<sup>th</sup> St, between Belleview Ave and Roanoke Pkwy, to have two-way traffic instead of one-way traffic. Because the applicant has not received all the necessary signatures yet, required approval of the TIS will be conditioned prior to the developer submitting for an MPD Final Plan.

# 88-516-05-D. The plan must provide for safe, efficient, and convenient non-motorized travel opportunities, being pedestrian and bicycle movement, on the subject site.

Due to the limited right of way available to provide both sidewalk and street trees, the proposed pedestrian section on Belleview will have sidewalk less than five feet wide in order to also accommodate for the required street trees. To help create a wider-feeling sidewalk, the street trees will have grates that pedestrians can walk over, as shown on the plans. Pedestrian area on W 48<sup>th</sup> St will be similar, with a slightly wider sidewalk. **88-516-05-E. The plan must provide for adequate utilities based on City standards for the particular development proposed.**  Adequate utilities exist to serve this site. Modifications or improvements will be made if required by the corresponding City department.

88-516-05-F. The location, orientation, and architectural features, including design and material, of buildings and other structures on the site must be designed to be compatible with adjacent properties.

The proposed building materials are fiber cement panel, exposed concrete, transparent glazing, and brick patterns. One condition of approval for this project is that the building materials will be reviewed more in-depth at the time of MPD Final Plan review. Staff has also conditioned that architectural and aesthetic design elements from the County Club Plaza should be included in this project.

88-516-05-G. Landscaping, berms, fences and/or walls must be provided to buffer the site from undesirable views, noises, lighting or other off-site negative influences and to buffer adjacent properties from negative influences that may be created by the plan.

The plan lists only proposed species for street trees, which are in compliance with the Code. The landscape plan, including details about vegetation for the amenity deck, planters, etc. will be subject to further review during the MPD Final Plan process.

88-516-05-H. The design of streets, drives, and parking areas within the project should result in a minimum of area devoted to asphalt or other impervious surfaces consistent with the needs of the project and city code requirements.

The proposed development will increase impervious surface of the site as the proposed building will cover 100 percent of the subject site. All parking will be underground, with one level at-grade. Underground stormwater detention is proposed for this site; however, the Water Services staff did not complete a review in the allotted time for this project.

88-516-05-1. The plan must identify trees to be removed and trees to be preserved during the development of the subject property with the goal of saving trees that are not required to be removed for the development of the property.

There is little to no existing vegetation on the site. Any existing vegetation will be removed.

#### **PROFESSIONAL STAFF RECOMMENDATION**

Based on the applications submitted by the applicant, staff recommends **APPROVAL WITH CONDITIONS** as stated in the Conditions Report

Respectfully submitted,

Aunin Khin

Genevieve Kohn Staff Planner

### **Plan Conditions**



Report Date: July 28, 2022 Case Number: CD-CPC-2022-00107 Project: 4711 Belleview Mixed Use Development

Condition(s) by City Planning and Development Department. Contact Genevieve Kohn at (816) 513-8808 / Genevieve.Kohn@kcmo.org with questions.

- 1. That the developer shall submit an affidavit, prepared by an engineer licensed in the State of Missouri, verifying that all outdoor lighting has been installed in accordance with approved plans and that lighting levels do not exceed that shown on the approved lighting plan at the property lines prior to Certificate of Occupancy.
- 2. That all signage shall conform to 88-445 and shall require a sign permit prior to installation.
- 3. The developer shall submit an affidavit, completed by a landscape architect licensed in the State of Missouri, verifying that all landscaping required of the approved plan has been installed in accordance with the plan and is healthy prior to Certificate of Occupancy.
- 4. The developer shall submit an affidavit, completed by a landscape architect licensed in the State of Missouri, verifying that street trees have been installed in accordance with the approved street tree planting plan and are healthy prior to Certificate of Occupancy.
- 5. The developer shall secure approval of an MPD Final Plan from the City Plan Commission prior to building permit. Features needing further collaboration during the MPD Final Plan process: pedestrian/amenity areas with additional planters, murals/artwork, characteristics of the Plaza (tiles, southwest theme), architectural design/ materials and metal screening of parking garage, landscaping and other decorative planting elements on and adjacent to the building.
- 6. Updated lighting plan in compliance with Section 88-430 shall be provided at the time of MPD Final Plan submittal.
- 7. The developer shall obtain approval of the Traffic Impact Study by the Public Works Department allowing two-way traffic on W 48th St between Belleview Ave and Roanoke Pkwy prior to approval of an MPD Final Plan

Condition(s) by City Planning and Development Department. Contact Lucas Kaspar at (816) 513-2558 / Lucas.Kaspar@kcmo.org with questions.

- 8. The developer shall cause the lots to be combined prior to issuance of Certificate of Occupancy for any building permits.
- 9. The developer shall submit a Storm Drainage analysis from a Missouri-licensed civil engineer to the Land Development Division evaluating proposed improvements and impact to drainage conditions. Since this project is within a "Combined Sewer Overflow" (CSO) district, the project shall be designed to retain rainfall of 1.5 inch depth over the disturbed area to simulate natural runoff conditions and reduce small storm discharge to the combined sewer system. Manage the 10-year storm and 100-year storm per currently adopted APWA standards. The analysis shall be submitted prior to issuance of any building permits, and the developer secure permits to construct any improvements required by the Land Development Division prior to issuance of any certificate of occupancy.
- 10. The developer must pay impact fees as required by Chapter 39 of the City's Code of ordinances as required by the Land Development Division.
- 11. The developer shall submit a letter to the Land Development Division from a Licensed Civil Engineer, Licensed Architect, or Licensed Landscape Architect, who is registered in the State of Missouri, that identifies sidewalks, curbs, and gutters in disrepair as defined by Public Works Department's "OUT OF REPAIR CRITERIA FOR SIDEWALK, DRIVEWAY AND CURB revised 11/5/2013" and based on compliance with Chapters 56 and 64 of the Code of Ordinances for the sidewalks, curbs, and gutters where said letter shall identify the quantity and location of sidewalks, curbs, gutters that need to be constructed, repaired, or reconstructed to remedy deficiencies and/or to remove existing approaches no longer needed by this project. The developer shall secure permits to repair or reconstruct the identified sidewalks, curbs, and gutters as necessary along all development street frontages as required by the Land Development Division and prior to issuance of any certificate of occupancy permits including temporary certificate occupancy permits.

Condition(s) by City Planning and Development Department. Contact Lucas Kaspar at (816) 513-2558 / Lucas.Kaspar@kcmo.org with questions.

- 12. The developer must submit a plan for approval and permitting by the Land Development Division prior to beginning construction of any improvements in the public right of way, and construct ADA compliant ramps at all required locations where new private drives are being added, or where existing sidewalks are modified or repaired.
- 13. The owner/developer must submit plans for grading, siltation, and erosion control to Land Development Division for review and acceptance, and secure a Site Disturbance permit for any proposed disturbance area equal to one acre or more prior to beginning any construction activities.

Condition(s) by Fire Department. Contact Michael Schroeder at (816) 513-4604 / michael.schroeder@kcmo.org with questions.

- 14. The project shall meet the fire flow requirements as set forth in Appendix B of the International Fire Code 2018. (IFC-2018 § 507.1)
- 15. Buildings equipped with a fire standpipe system shall have an operable fire hydrant within 100 feet of the Fire Department Connection (FDC). (IFC2018 § 507.5.1.1)
- 16. Fire hydrant distribution shall follow IFC-2018 Table C102.1

Fire hydrants shall be installed and operable prior to the arrival of any combustible building materials onto the site. (IFC-2018 § 501.4 and 3312.1; NFPA -2013 § 8.7.2)

- New buildings shall have approved radio coverage for emergency responders within the building based on the existing coverage levels of the public safety communication systems utilized by the jurisdiction, measured at the exterior of the building. This section shall not require improvement of the existing public safety communication systems. (IFC 2018 510.1) and (NFPA1221)
- 18. Buildings which have an occupiable floor greater than 75 feet above grade shall meet high-rise requirements.
- 19. Shall provide fire lane signage on fire access drives.

Condition(s) by Parks & Recreation. Contact Justin Peterson at (816) 513-7599 / Justin.Peterson@kcmo.org with questions.

- 20. The developer is responsible for dedication of parkland, private open space in lieu of parkland, or payment of cash-in-lieu of either form of dedication, or any combination thereof in accordance with 88-408. Should the developer choose to pay cash-in-lieu of dedicating all or a portion of the required area, the amount due shall be based upon the (2020) acquisition rate of (\$48,801.37) per acre. This requirement shall be satisfied prior to recording the final plat or certificate of occupancy (whichever is applicable to the project).
- 21. The developer shall submit a streetscape plan with street tree planting plan per 88-425-03 for approval by the Parks & Recreation Department's Forestry Division prior to beginning work in the public right-of-way.
- 22. Recreational amenity space serving to satisfy the parkland dedication requirements shall be platted into private open space tract(s) via Final Plat.

Condition(s) by Public Works Department. Contact Bailey Waters at / bailey.waters@kcmo.org with questions.

23. The developer shall maintain tree grates so that they are kept up to accessibility standards.

Condition(s) by Water Services Department. Contact Heather Massey at (816) 513-2111 / heather.massey@kcmo.org with questions.

- 24. The developer shall have a water flow test done to ensure there is adequate water pressure to serve the development.
   South of River contact Sean Allen 816-513-0318
   North of River contact Todd Hawes 816-513-0296
- 25. No water service line will be less than 1-1/2" in diameter where three or more units or Commercial building will be served by one domestic service line and meter.
- 26. The developer shall ensure that water and fire service lines should meet current Water Services Department Rules and Regulations. Prior to C of O. https://www.kcwater.us/wp-content/uploads/2022/05/2022-Rules-and-Regulations-for-Water-Service-Lines-Final.pdf
- 27. All existing service lines shall be killed at the main.

# **Public Meeting Notice**

Plana isin
Please join
for a meeting about
case number
proposed for the following address:
Meeting Date:
Meeting Time:
Meeting Location:
Project Description:
If you have any questions, please contact:
Name:
Phone:
Email:
You are receiving this notice in accordance with city code that requires a public meeting with neighborhoods for certain types of development projects. You can read more about the process requirements at kcmo.gov/publicengagement

If you would like further information on this proposed project, please visit the city's planning and permitting system, Compass KC, at Compasskc.kcmo.org. You may search by project type and address/case number to find project details.

#### Sincerely,

### Meeting Sign-In Sheet

### Project Name and Address

### **4711 Belleview Mixed-Use Development**

### Kansas City, MO 64112

Name	Address	Phone	Email
Jim Caccamo			
Karen Miller			
Matt Fuoco			
Spencer Stewart			
Janet Busher			
Joseph Busher			
Jonathan Dandurand			
Tom Nichols			
Bob Doll			
Ray James			
Ricardo Puente			





# Public Meeting Summary Form

Project Case #

Meeting Date:

Meeting Location:

Meeting Time (include start and end time):

Additional Comments (optional):

# 4711 BELLEVIEW CITY PLANNING RESUBMITTAL // JULY 18, 2022



CHARACTER RENDERING

**PROJECT TEAM** 

**OWNER** 



LANE4 4705 CENTRAL STREET KANSAS CITY, MO, 64112

PROJECT CONTACT: Brandon Buckley TEL. 816.268.9112

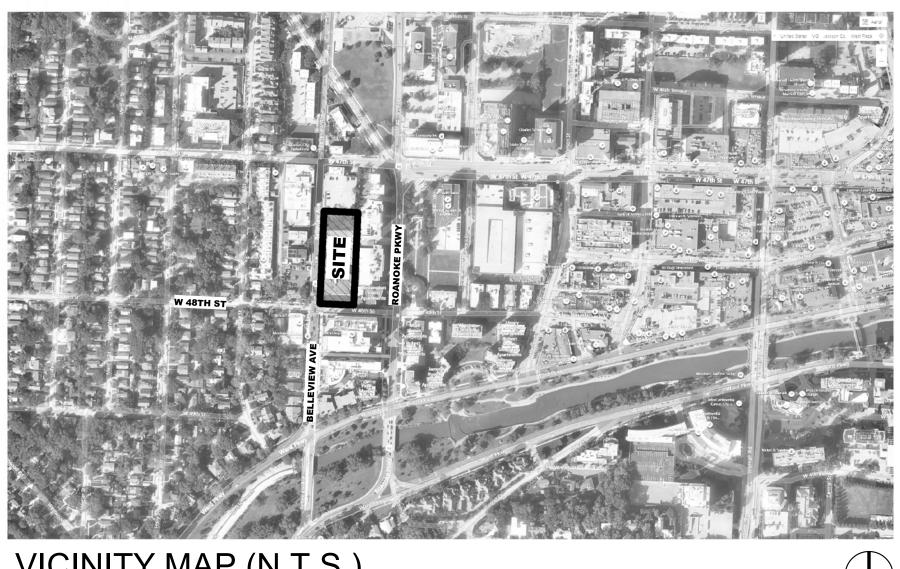
# **OWNER**



MANAGEMENT

EMERALD MANAGEMENT 4949 BROADWAY UNIT 105 **BOULDER**, CO, 80304

**PROJECT CONTACT:** Andrew Ghadimi TEL. 303.444.4552



VICINITY MAP (N.T.S.)

4711 Belleview is a mixed-use project located at the intersection of 48th Street and Belleview Avenue. The building includes four levels of parking below-grade, a park level amenity deck with multiple pedestrian connections, commercial activation, and high-quality residential offerings. The design is inspired by vernacular spanish architecture and local plaza design precedents.

PROJECT DESCRIPTION

# CIVIL

# ARCHITECT

# ELDORADO

EL DORADO 805 PENNSYLVANIA AVE, SUITE 150 KANSAS CITY, MO, 64105 TEL. 816.652.2334

PROJECT CONTACT: Sean Slattery, AIA, LEED AP BD+C TEL. 816.888.7841

# LANDSCAPE

Hoerr Schaudt

HOERR SCHAUDT 1901 BALTIMORE AVE SUITE 203 KANSAS CITY, MO, 64108 TEL. 314.492.6501

PROJECT CONTACT: Mark O'Hara, PLA, LEED AP TEL. 312.283.4527

# Kimley »Horn

**KIMLEY-HORN** 805 PENNSYLVANIA AVE, SUITE 150 KANSAS CITY, MO, 64105

**PROJECT CONTACT:** Tyler Wysong, P.E. TEL. 816.652.2334

DRAWING INDEX	TE 203
A-CS COVER SHEET A00 APPLICATION CHECKLIST SURVEY C1 EXISTING CONDITIONS C2 SITE PLAN C3 GRADING & UTILITY PLAN	LANDSCAPE ARCHITECT: HOERR SCHAUDT 1901 BALTIMORE AVE SUITE KANSAS CITY, MO, 64108 TEL. 314.492.6501
A1-00CONCEPTUAL RENDERINGSA1-10P1 PARKING PLANA1-11P2 PARKING PLANA1-12P3 PARKING PLANA1-13LEVEL 1 / P4 PARKING PLANA1-14LEVEL 2 FLOOR PLANA1-15LEVEL 3 FLOOR PLANA1-16LEVEL 4 FLOOR PLANA1-17LEVEL 5 FLOOR PLANA1-18LEVEL 6 FLOOR PLAN	<b>STRUCTURAL:</b> LEIGH & O'KANE 250 NE MULBERRY SUITE 201 LEE'S SUMMIT, MO, 64086 TEL. 816.444.3144
A1-19LEVEL 7 FLOOR PLANA1-20LEVEL 8 FLOOR PLANA1-21LEVEL 9 FLOOR PLANA1-22LEVEL 10 FLOOR PLANA1-23LEVEL 11 FLOOR PLANA1-24LEVEL 12 FLOOR PLANA1-25ROOF PLANA2-01BUILDING ELEVATIONSA2-02BUILDING ELEVATIONS	<b>CIVIL</b> KIMLEY-HORN 805 PENNSYLVANIA AVE, SUITE 150 KANSAS CITY, MO, 64105 TEL. 816.652.2334
A2-03 BUILDING ELEVATIONS A2-04 BUILDING ELEVATIONS	<b>CIVIL</b> KIMLEY-HC 805 PENNS 150 KANSAS CI TEL. 816.65
L0.03RENDERED LANDSCAPE PLANL4.01OVERALL MATERIALS PLANL5.00OVERALL LANDSCAPE PLANL6.00STREET SECTIONSL6.01STREETSCAPE EXAMPLESE1.00LIGHTING PLAN	CONSULTANTS MIE/P: PKMR 13300 WEST 98TH STREET 13300 WEST 98TH STREET LENEXA, KS, 66215 TEL. 913.492.2400 TEL. 913.492.2400 CODE CONSULTANT SERVICE 5050 MALCOLM LAKE ROAD EDGERTON, MO, 64444 TEL. 816.985.9669
	DATE: 06/13/2022 07/18/2022
	REV. NO.
	ISSUE PACKAGE: CITY PLANNING SUBMITTAL CITY PLANNING RESUBMITTAL
	<b>4711 BELLEVIEV</b> <i>4711 Belleview, Kansas City, MO 64112</i> PROJECT #2201 DRAWN BY: KyS CHECKED BY: SSL / DD CHECKED BY: SSL / DD <b>FLDORADO</b> ARCHITECTURAL <b>ELDORADO</b> ARCHITECTURAL <b>510</b> avenida cesar e chavez, kansas city, missour 64108 v: 816.474.3838 f: 816.474.0836 www.eldo.us

## 88-517-04 Application Filing Checklist

FROM THE CITY OF KANSAS CITY, MO. ZONING AND DEVELOPMENT CODE

1	REQUIREMENT Name of the development.	PROVIDED	NOTES / COMMENTS See Titleblock	P.
2	Name, address, and phone number of person or firm that prepared the plan.	Yes	See Titleblock	ז   ז
3	Date plan prepared and any revision dates.	Yes	See Titleblock	
4	Graphic and written scale of one inch equals 10-60 or 100 feet. A scale of one inch equals 200			
	feet may be used for applications consisting of over 200 acres.	Yes	Where Applicable	1
5	A legal description of the property.	Yes	Land Title Survey	
6	North arrow.	Yes	Where Applicable	1
_	A location map identifying boundaries of property in relation to major streets.	Yes	Land Title Survey	<b> </b>
	Existing property lines identifying point of beginning and distances and bearings of property lines, consistent with the legal description. Identification and written dimensions of the width from centerline and total width of existing	Yes	Land Title Survey	
9	perimeter and interior streets, other rights-of-way, and all existing easements.	Yes	<b>Existing Conditions</b>	í
0	Identification and written dimensions of the total width of pavement of existing streets.	Yes	Existing Conditions	
_	Existing medians within the public right-of-way shall be shown including turn lanes and all other pertinent information within the right-of-way to provide a complete understanding of existing conditions.	Yes	Existing Conditions	
12	Identification and written dimensions of additional street right-of-way to be dedicated and width of any proposed interior streets and easements (reference Major Street Plan).	N/A	Proposed interior drives are private.	N
3	Location and written dimensions of the widths of existing or proposed private vehicular access into the property from perimeter streets and location of existing or approved accesses on properties adjacent or opposite the property, with off-set dimension from the centerlines of such streets and private access.	Yes	Site Plan	9
_	Show existing conditions of surrounding property within 300 feet.	Yes	Existing Conditions	
5	Name of adjacent platted subdivision and identification of lot number and tracts.	Yes	Land Title Survey	
.6 .7	Location, identification, and dimension of proposed lots and tracts.	Yes	Land Title Survey	-
	Location of proposed buildings and structures and existing buildings and structures to remain, with written dimensions of setback from proposed street right-of-way and adjacent property lines, dimensions of building width and length, number of floors, gross floor area per floor, and total building area. Residential buildings shall identify, in addition, the number of dwelling units per floor and the total number of dwelling units.	Yes	See plans for proposed buildings and structures. See tabulations for number of floors, gross floor area per floor, total building area, dwelling units per floor and total number of dwelling units.	C1 & A A1
18	Identification of proposed or existing use or uses within each building, building entrances and exits, docks or other service entrances, outdoor storage and sales areas, and other paved areas.	Yes		C1, A1- 25 &
9	Location of proposed or existing parking spaces, aisles, and drives with written setback dimensions from proposed street rights-of-way and adjacent property lines; typical width and length of parking spaces; number of parking spaces per row; and width of parking aisles. (Parking & Loading - 88-420)	Yes		A1-10
0	Location and identification of boundaries and phase numbers of the development if proposed to be platted or developed in phases, showing the buildings, structures, access, and parking areas in each phase.	N/A	The proposed project is a single phase project.	n
1	Existing and proposed topography, with contours at an interval of not less than 5 feet and with approximate first floor elevations of buildings and top of wall and bottom of wall for all retaining walls proposed.	Yes	Grading & Utility Plan	,
2	Location and identification of any proposed and any existing site features to be retained, including detention areas, retaining walls, and other pertinent site features. Retaining walls should include materials and top and bottom of wall heights.	Yes	Site Plan	
3	A plan for landscaping & screening (88-425); outdoor lighting including fixture design. (88-430)	Yes	Overall Landscape Plan & Materials Plan	L4.01
24	Identification of all public and private existing and proposed sidewalks, trails and/or bicycle facilities. (see Trails KC and Bike KC plans)	N/A		
25	Building elevations, in color, with materials and architectural detailing.	Yes		A2-01
26	Signage plan. (88-445)	DEFERRED	RE: NOTES ON A2-01.	1
7	Written information shall be provided in the following order on the plan and in tabular form for each phase and in total. The plan shall identify buildings, phases of development, and other graphic information by numbers or letters to allow easy reference to the following information:			
1	<ul> <li>Existing zoning of property and any proposed zoning, including type of any planned district requested.</li> </ul>	Yes		
	b. Total land area in square feet or acre.	Yes		
	c. Land area or acres for existing and proposed street right of way.	Yes		
	d. Net land area or acres.	Yes		<u> </u>
	<ul><li>e. Proposed use or uses of each building and structure.</li><li>f. Height above grade of buildings and structures and number of floors of each building.</li></ul>	Yes		
	<ul><li>g. Gross floor area per floor and total for each building. Residential buildings shall also include type</li></ul>	Tes		
	of dwelling units, number of dwelling units per floor, and total number of dwelling units.	Yes		C2 & / A:
	h. Building coverage and floor area ratio.	Yes		
	<ul> <li>Residential development shall, in addition, identify gross and net density.</li> <li>Ratio of required number of parking spaces for each use and amount of required, proposed parking spaces.</li> </ul>	Yes Yes		AOC
	<ul> <li>k. Ratio of required number of short term and long term bicycle parking spaces for each use and amount of required, proposed short term and long term bicycle parking spaces.</li> </ul>	Yes		AOC
	<ol> <li>Applications for amendments to development plans shall include a written description of the changes to the approved development plan, including any changes in use, phases, parking, signage, or site arrangement.</li> </ol>	Yes		
	<ul> <li>m. Applications for amendments to development plans shall include a written description of the changes to the approved development plan, including any changes in use, phases, parking,</li> </ul>	Yes		
	signage, or site arrangement.			1

CONSULTANTS

#### M/E/P: PKMR 13300 WEST 98TH STREET LENEXA, KS, 66215 TEL. 913.492.2400

CODE CONSULTANT: CODE CONSULTANT SERVICE 5050 MALCOLM LAKE ROAD EDGERTON, MO, 64444 TEL. 816.985.9669

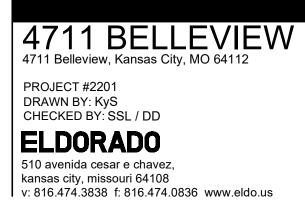
CIVIL<br/>KIMLEY-HORNSTRUCTURAL:<br/>LEIGH & O'KANELANDSCAPE ARCHITECT:<br/>HOERR SCHAUDT805 PENNSYLVANIA AVE, SUITE 150<br/>KANSAS CITY, MO, 64105<br/>TEL. 816.652.2334STRUCTURAL:<br/>LEIGH & O'KANEHOERR SCHAUDT<br/>1901 BALTIMORE AVE SUITE 201<br/>KANSAS CITY, MO, 64108<br/>TEL. 314.492.6501

PAGE N/A	
N/A	
N/A	
N/A	
N/5	
N/A	
10	
-	
C1	
C1	
C1	
N/A	
C2	
C1	
- 1	
]	
C1 & A1-10 to A1-25	
C1 A1-10 to A1	
C1, A1-10 to A1 25 & L5.00	
A1-10 to A1-14	
N/A	
C3	
C2	
L4.01 & L5.00	
N/A	
A2-01 to A2-04	
C2	
C2 & A1-10 to	
A1-24	
C2	
C2	
A00 & C2	
A00 & C2	
C2	
C2	

BUILDING DATA	REQUIRED	PROPOSED	DEVIATION REQUESTED?	APPROVED
Rear Setback	N/A			
Front Setback	N/A	· · · · · · · · · · · · · · · · · · ·		
Side Setback	N/A	4		
Side Setback (abutting street)	N/A			
Height (Measured from top of grade to top of roof):				
>> Northeast Corner	130' - 0" / 10 Stories	146 - 0" / 12 Stories	Yes	
>> Northwest Corner	130' - 0" / 10 Stories	134' - 6" / 12 Stories	Yes	
>> Southeast Corner	130' - 0" / 10 Stories	159' - 0" / 11 Stories	Yes	
>> Southwest Corner	130' - 0" / 10 Stories	149' - 0" / 11 Stories	Yes	

88-420 - PARKING	VEHICLE SP	VEHICLE SPACES		SHORT-TERM BIKE SPACES		LONG-TERM BIKE SPACES	
	Required	Proposed	Required	Proposed	Required	Proposed	ALTERNATIVES PROPOSED?
Proposed Uses:							
Retail (Eating & Drinking Establishments)	<b>10 per 1,000 ft2</b> (5,217 ft2 / 1,000 ft2) * 10 = 53 Spaces Req'd	54 Spaces	See Below	See Below	1 + 1 per 5,000 ft2	2	No
Retail (Food & Beverage Retail Sales)	<b>2.5 per 1,000 ft2</b> (2,200 ft2 / 1,000 ft2) * 2.5 = 6 Spaces Req'd	6 Spaces	See Below	See Below	1 + 1 per 5,000 ft2	1	No
1 per Dwelling Unit (320	254 Season	a) 3 short-term spaces or 10% of the off-street parking spaces provided, whichever is greater	40 Spaces	1 per 3 dwelling units (150 DU's / 3 DU's = 50 Req'd)	87	No	
Residential	Req'd)	354 Spaces	c) 50% of the required ratio after the first 50 spaces	40 spaces	50% of the required ratio after the first 50 spaces ((320- 150) / 6 = 29 Req'd)	07	NO
Total	380 Spaces	414 Spaces	40 Spaces	40 Spaces	79 Spaces	90 Spaces	No

DATE: 06/13/2022 07/18/2022





LEGAL	DESCRIPTION:
TRACT	1:

LOTS 93 AND 94, AND THE SOUTH 10 FEET OF LOT 95, PENN PARK, A SUBDIVISION IN KANSAS CITY, JACKSON COUNTY, MISSOURI, TOGETHER WITH THE WEST 1/2 OF THE VACATED ALLEY LYING EAST OF AND ADJACENT TO SAID LOT 94 AND THE SOUTH 10 FEET OF LOT 95. TRACT 2:

LOT 96 AND THE NORTH 30 FEET OF LOT 95, PENN PARK, A SUBDIVISION IN KANSAS CITY, JACKSON COUNTY, MISSOURI, TOGETHER WITH THE WEST 1/2 OF THE VACATED ALLEY LYING EAST OF AND ADJACENT TO SAID LOTS. TRACT 3:

LOT 97. PENN PARK. A SUBDIVISION IN KANSAS CITY. JACKSON COUNTY. MISSOURI, TOGETHER WITH THE WEST 1/2 OF THE VACATED ALLEY LYING EAST OF AND ADJACENT. TRACT 4:

LOT 98, PENN PARK, A SUBDIVISION IN KANSAS CITY, JACKSON COUNTY, MISSOURI, TOGETHER WITH THE WEST 1/2 OF THE VACATED ALLEY LYING EAST OF AND ADJACENT. TRACT 5:

LOT 99. PENN PARK. A SUBDIVISION IN KANSAS CITY, JACKSON COUNTY. MISSOURI, TOGETHER WITH THE WEST 1/2 OF THE VACATED ALLEY LYING EAST OF AND ADJACENT. TRACT 6:

LOT 100, PENN PARK, A SUBDIVISION IN KANSAS CITY, JACKSON COUNTY, MISSOURI, TOGETHER WITH THE WEST 1/2 OF THE VACATED ALLEY LYING EAST OF AND ADJACENT. TRACT 7:

LOT 101, PENN PARK, A SUBDIVISION IN KANSAS CITY, JACKSON COUNTY, MISSOURI, TOGETHER WITH THE WEST 1/2 OF THE VACATED ALLEY LYING EAST OF AND ADJACENT. TRACT 8:

THE EAST 1/2 OF THE VACATED ALLEY LYING WEST OF AND ADJACENT TO LOTS 82. 83 AND 84, PENN PARK, A SUBDIVISION OF LAND IN KANSAS CITY, JACKSON COUNTY, MISSOURI, ALSO DESCRIBED AS FOLLOWS: ALL THAT PART OF THE EXISTING 15 FOOT ALLEY LYING ADJACENT TO LOTS

82 THRU 84, PENN PARK, A SUBDIVISION OF LAND IN KANSAS CITY, JACKSON COUNTY, MISSOURI, BEING BOUNDED AND DESCRIBED AS FOLLOWS: BEGINNING AT THE NORTHWEST CORNER OF SAID LOT 82; THENCE SOUTH 02°31'53" WEST, ALONG THE WEST LINE OF SAID LOTS 82 THRU 84, 120.00

FEET TO THE SOUTHWEST CORNER OF SAID LOT 84; THENCE NORTH 87°28'07" WEST, 7.50 FEET; THENCE NORTH 02°31'53" EAST 120.00 FEET; THENCE SOUTH 87°28'07" EAST, 7.50 FEET TO THE POINT OF BEGINNING. TRACT 9:

LOT 92, PENN PARK, A SUBDIVISION IN KANSAS CITY, JACKSON COUNTY, ACCORDING TO THE RECORDED LAT THEREOF.

TITLE COMMITMENT: TITLE COMMITMENT NUMBER: NCS-1114382-KCTY (TRACTS 1-8) LIVE DATES FEBRUARY 11 FIRST AMERICAN TITLE INSURANCE COMPANY TITLE COMMITMENT NUMBER: NCS-1091821-KCTY (TRACT 9)

EFFECTIVE DATE: FEBRUARY 23, 2022 FIRST AMERICAN TITLE INSURANCE COMPANY <u>SCHEDULE B:</u>

- (8) EASEMENTS, RESTRICTIONS AND SETBACK LINES AS PER PLAT, RECORDED IN PLAT BOOK 13, PAGE 42. (NO PLATTED EASEMENTS OR SETBACK LINES TO PLOT)
- 9 AN EASEMENT TO KANSAS CITY POWER & LIGHT COMPANY, A MISSOURI CORPORATION RECORDED NOVEMBER 9, 1953 AS DOCUMENT NO. B105950 IN BOOK B4775, PAGE 384. (TRACT 7) (ITEM IS SHOWN ON THE SURVEY)
- (10) EASEMENTS IN THAT PART OF THE PREMISES IN QUESTION IN THE VACATED ALLEY HEREIN DESCRIBED, RESERVED IN ORDINANCE NO. 130011, OF THE CITY OF KANSAS CITY, MISSOURI, RECORDED MARCH 18, 2013 AS DOCUMENT NO. 2013E0026370 (ALL) (ITEM IS SHOWN ON THE SURVEY)
- TERMS AND PROVISIONS AS SET OUT IN CROSS ACCESS AND EASEMENT AGREEMENT BY AND BETWEEN SANTA FE INVESTMENTS, LLC, A MISSOURI LIMITED LIABILITY COMPANY AND PLAZA HOUSE, LLC, A MISSOURI LIMITED LIABILITY COMPANY, RECORDED MARCH 21, 2013 AS DOCUMENT NO. 2013E0028285. (ALL) (ITEM IS SHOWN ON THE SURVEY)
- (12) TERMS AND PROVISIONS AS SET OUT IN AGREEMENT TO CONSENT TO VACATE ALLEY AND TO GRANT EASEMENT BY AND BETWEEN SANTA FE INVESTMENTS, LLC, A MISSOURI LIMITED LIABILITY COMPANY AND CARLTON PLAZA CONDOMINIUM ASSOCIATION, A MISSOURI NON-FOR-PROFIT RECORDED AUGUST 27, 2013 AS DOCUMENT NO. 2013E0091037. (ALL) (ITEM IS SHOWN ON THE SURVEY)
- (13) TERMS AND PROVISIONS AS SET OUT IN CROSS ACCESS EASEMENT AGREEMENT BY AND BETWEEN SANTA FE INVESTMENTS, LLC, A MISSOURI LIMITED LIABILITY COMPANY AND CARLTON PLAZA CONDOMINIUM ASSOCIATION, A MISSOURI NON-FOR-PROFIT CORPORATION, RECORDED AUGUST 27, 2013 AS DOCUMENT NO. 2013E0091038. (ALL) (ITEM IS SHOWN ON THE SURVEY)
- 80 THE FOLLOWING MATTERS DISCLOSED BY AN ALTA/ACSM SURVEY MADE BY ANDERSON SURVEY COMPANY ON JUNE 26 2014 DESIGNATED FOR NO ANDERSON SURVEY COMPANY ON JUNE 26, 2014, DESIGNATED JOB NO. 41569dw1: a) ENCROACHMENT OF 3 STORY BUILDING, ADJOINING TO THE NORTH, ONTO THE SUBJECT PROPERTY, WITHOUT BENEFIT OF EASEMENT.

b) ENCROACHMENT OF CONCRETE, CONCRETE WALL AND STEP ONTO WEST 48TH STREET RIGHT OF WAY, WITHOUT BENEFIT OF EASEMENT. (COPY OF SURVEY NOT PROVIDED, ITEM NOT SHOWN ON SURVEY)

SURVEYOR'S CERTIFICATION

TO: TO CHICAGO TITLE INSURANCE COMPANY, TO THE DYLAN AT 4711 BELLEVIEW, LLC, AND TO VANTRUST REAL ESTATE II, LLC: THIS IS TO CERTIFY THAT THIS MAP OR PLAT AND THE SURVEY ON WHICH IT IS BASED WERE MADE IN ACCORDANCE WITH THE 2021 MINIMUM STANDARD DETAIL REQUIREMENTS FOR ALTA/NSPS LAND TITLE SURVEYS, JOINTLY ESTABLISHED AND ADOPTED BY ALTA AND NSPS. AND INCLUDES ITEMS 1, 2, 3, 4, 5, 6(A), 7(A), 7(B)(1), 7(C), 8, 9, 10, 11(B)-ONE CALL LOCATE ONLY, 13 AND 17 OF TABLE A THEREOF. THE FIÈLÓ WORK WAS COMPLETED ON MARCH 21, 2022.

DATE OF PLAT OR MAP: MARCH 22, 2022



ANNE M. SMOKE . MISSOURI PLS 2016019010

(AN ORIGINAL SEAL AND SIGNATURE IN BLUE INK, SIGNIFIES THE CERTIFICATION OF THE ENTIRE FACE OF THIS DOCUMENT AND ALL OF ITS CONTENT) FLOOD ZONE:

THE SUBJECT PROPERTY LIES WITHIN FLOOD ZONE X (UNSHADED), DEFINED BY THE NATIONAL FLOOD INSURANCE PROGRAM AS "AREAS DETERMINED TO BE OUTSIDE THE 0.2% ANNUAL CHANCE FLOODPLAIN", AS SHOWN ON THE FLOOD INSURANCE RATE MAP FOR THE COMMUNITY OF THE CITY OF KANSAS CITY, MISSOURI, COMMUNITY NUMBER 290173, MAP NUMBER 29095C0261G, EFFECTIVE DATE 01-20-2017.

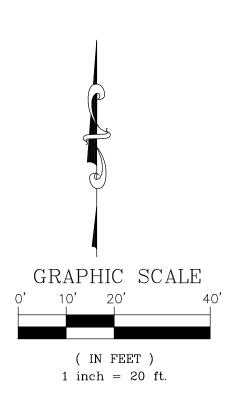
BASIS OF BEARINGS: MISSOURI COORDINATE SYSTEM OF 1983 WEST ZONE HORIZONTAL DATUM: <u>JA-106 2 RESET (PID 095106)</u> MISSOURI STATE PLANE (WEST ZONE) NORTHING: 320,733.830 METERS EASTING: 842,759.924 METERS CAF = 0.9999048

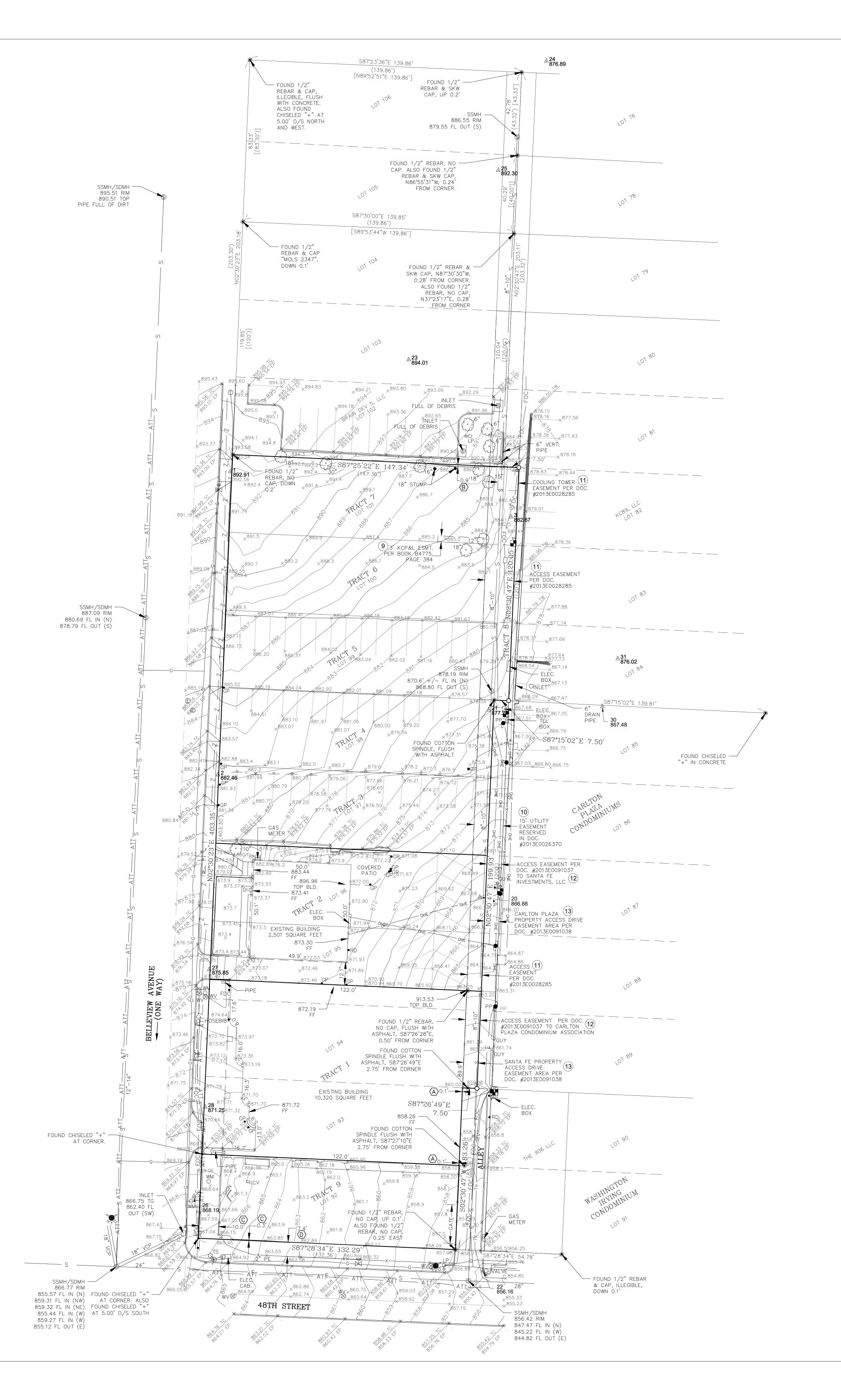
SCALED AROUND 0,0 1 METER = 3.28083333 U.S. SURVEY FEET ALL DISTANCES SHOWN ARE GROUND DISTANCES VERTICAL DATUM:

<u>5035L7S1 (PID 095300)</u> CITY OF KANAS CITY BRASS DISK STAMPED "KCMO BM" LOCATED ON A CONCRETE BRIDGE OVER BRUSH CREEK NEAR THE INTERSECTION OF 47TH STREET AND THE PASEO. IT IS SET ON TOP OF THE EAST CONCRETE BARRIER CURB JUST SOUTH OF THE METAL EXPANSION JOINT OVER THE NORTH ABUTMENT FOR THE SOUTHBOUND BRIDGE OVER BRUSH CREEK AT 47TH AND PASEO..

NAVD88 ELEVATION=812.85 FEET

ZONING INFORMATION: NO ZONING INFORMATION OR REPORT WAS PROVIDED TO THE SURVEYOR. PER CITY OF KCMO GIS SITE, ALL PARCELS EXCEPT FOR THE PARCEL IMMEDIATELY ADJACENT TO 48TH STREET ARE ZONED MPD. THE PARCEL IMMEDIATELY ADJACENT TO 48TH STREET IS ZONED R1.5.





ALTA/NSPS LAND TITLE SURVEY A PORTION OF LOTS 93 THROUGH 101 OF PENN PARK, AND A PORTION OF THE ADJACENT VACATED ALLEY, IN THE CITY OF KANSAS CITY, JACKSON COUNTY, MISSOURI

> NOTES 1. TOTAL GROSS LAND AREA IS 1.30 ACRES. 2. THERE ARE 56 REGULAR MARKED PARKING SPACES ON THE SUBJECT PROPERTY. 3. NO PROPOSED CHANGES TO STREET RIGHT OF WAY LINES WERE MADE AVAILABLE TO THE SURVEYOR. PROPERTY ADDRESS:

SHOWN COMPRISE ALL SUCH UTILITIES IN THE AREA, EITHER IN SERVICE

OR ABANDONED. FURTHERMORE, THE SURVEYOR DOES NOT WARRANT THAT THE UNDERGROUND UTILITIES SHOWN ARE IN THE EXACT

LOCATION INDICATED ALTHOUGH SHE DOES CERTIFY THAT THEY ARE

THE SURVEYOR HAS NOT PHYSICALLY LOCATED THE UNDERGROUND

LOCATED AS ACCURATELY AS POSSIBLE FROM INFORMATION AVAILABLE.

UTILITIES BY EXCAVATION UNLESS OTHERWISE NOTED ON THIS SURVEY.

4711, 4713, 4715, 4723, 4731, 4737, & 4739 BELLEVIEW AVENUE KANSAS CITY, MO 64112 UTILITY STATEMENT: THE UNDERGROUND UTILITIES SHOWN HEREON ARE FROM FIELD SURVEY INFORMATION OF ONE-CALL LOCATED UTILITIES, FIELD SURVEY INFORMATION OF ABOVE GROUND OBSERVABLE EVIDENCE. AND/OR THE SCALING AND PLOTTING OF EXISTING UTILITY MAPS AND DRAWINGS AVAILABLE TO THE SURVEYOR AT THE TIME OF SURVEY. THE SURVEYOR MAKES NO GUARANTEE THAT THE UNDERGROUND UTILITIES

MISSOURI ONE CALL TICKET #220680583, #220680584.

POTENTIAL ENCROACHMENTS  $\overline{}$  The southerly existing building appears to  $^{
m CP}$  encroach in to the right of way of the alley.

THE EXISTING RETAINING WALL ON THE ADJOINING PROPERTY TO THE NORTH APPEARS TO ENCROACH

ONTO THE SUBJECT PROPERTY. C THE EXISTING CONCRETE SIDEWALK APPEARS TO ENCROACH ONTO THE SUBJECT PROPERTY. NO EASEMENT OF RECORD LISTED IN THE TITLE REPORT.  $\langle \overline{D} \rangle$  The existing cable fence appears to encroach  $^{\prime\prime}$  onto the existing right of way of 48th street.

$\bigtriangleup$	FOUND SECTION CORNER AS DESCRIBED
۲	FOUND MONUMENT AS DESCRIBED
0	SET 1/2" X 24" REBAR &
( )	CAP "PLS 2016019010" RECORD DATA PER PLAT OF PENN PARK
[]	RECORD DATA PER CERTIFICATE OF SURVEY
	FILED IN BOOK T36, PAGE 49, DOC. #2011E0087461
FDC •	FIRE DEPARTMENT CONNECTION
	FIRE HYDRANT
WMO	WATER METER
$\otimes \lor \forall W$	WATER VALVE
P	POWER POLE
<u> </u>	GUY ANCHOR
0¢	LIGHT POLE
S	SANITARY SEWER MANHOLE
	SIGN
	TELEPHONE PEDESTAL
ATT	UNDERGROUND ATT LINE
	UNDERGROUND ELECTRIC LINE
	UNDERGROUND FIBEROPTIC LINE
	UNDERGROUND GAS LINE OVERHEAD ELECTRIC LINE
S	UNDERGROUND SEWER LINE
TV	UNDERGROUND CABLE TELEVISION LINE
W	UNDERGROUND WATER LINE
Z	UNDERGROUND ZAYO LINE
CLF	CHAIN LINK FENCE
CONC	CONCRETE
DI	DRAIN INLET
ELEC.	ELECTRIC
EP	EDGE OF PAVEMENT
FF	FINISHED FLOOR
FL	FLOWLINE
GP	GUARD POST
LP	LIGHT POLE
PP	POWER POLE
RD	ROOF DRAIN
TC	TOP OF CURB
ΤW	TOP OF WALL
WM	WATER METER
WV	WATER VALVE
(12)	PLOTTED EXCEPTION
$\overbrace{\Delta}$	PER TITLE COMMITMENT POTENTIAI

<u>LEGEND:</u>

SITE BENCHMARKS & CONTROL								
CONTROL POINT #	NORTHING	EASTING	ELEVATION	DESCRIPTION				
1	1,047,020.80'	2,760,998.67'	892.91'	SET CHISELED "+" IN CONCRETE WALK ON EAST SIDE OF BELLEVIEW; 0.6' WEST OF BACK OF WALK; 11.1' NE'LY OF GAS VALVE				
2	1,046,865.02'	2,760,992.30'	882.46'	SET CHISELED "+" IN CONCRETE WALK ON EAST SIDE OF BELLEVIEW; 0.3' WEST OF BACK OF WALK; 5.8' SW'LY OF GUARD POST.				
3	1,046,997.54'	2,761,143.13'	882.67'	SET 60D NAIL 6.4' WEST OF WEST EDGE OF CONCRETE RETAINING WALL; 13.6' N'LY OF TELEPHONE PEDESTAL.				
20	1,046,802.06'	2,761,127.00'	866.87'	SET MAG NAIL IN ASPHALT; 20.0' WEST OF BUILDING FACE; 10.6' WEST OF POWER POLE.				
21	1,046,898.30'	2,761,131.59'	877.28'	SET MAG NAIL IN ASPHALT; 11.9' WEST OF WEST EDGE OF CONCRETE RETAINING WALL; 9.8' S'LY OF SEWER MANHOLE.				
22	1,046,609.92'	2,761,128.59'	856.16'	SET CHISELED "+" IN TOP OF CONCRETE CURB AT BEGIN CURVE; NORTH SIDE 48TH STREET; EAST SIDE OF ALLEY.				
23	1,047,078.44'	2,761,090.41'	894.01'	SET MAG NAIL IN ASPHALT PARKING LOT; 49.9' NORTH OF SOUTH CURB OF PARKING LOT; 88.3' EAST OF BACK OF WALK.				

 $\langle A \rangle$ 

POTENTIAL

ENCROACHMENT




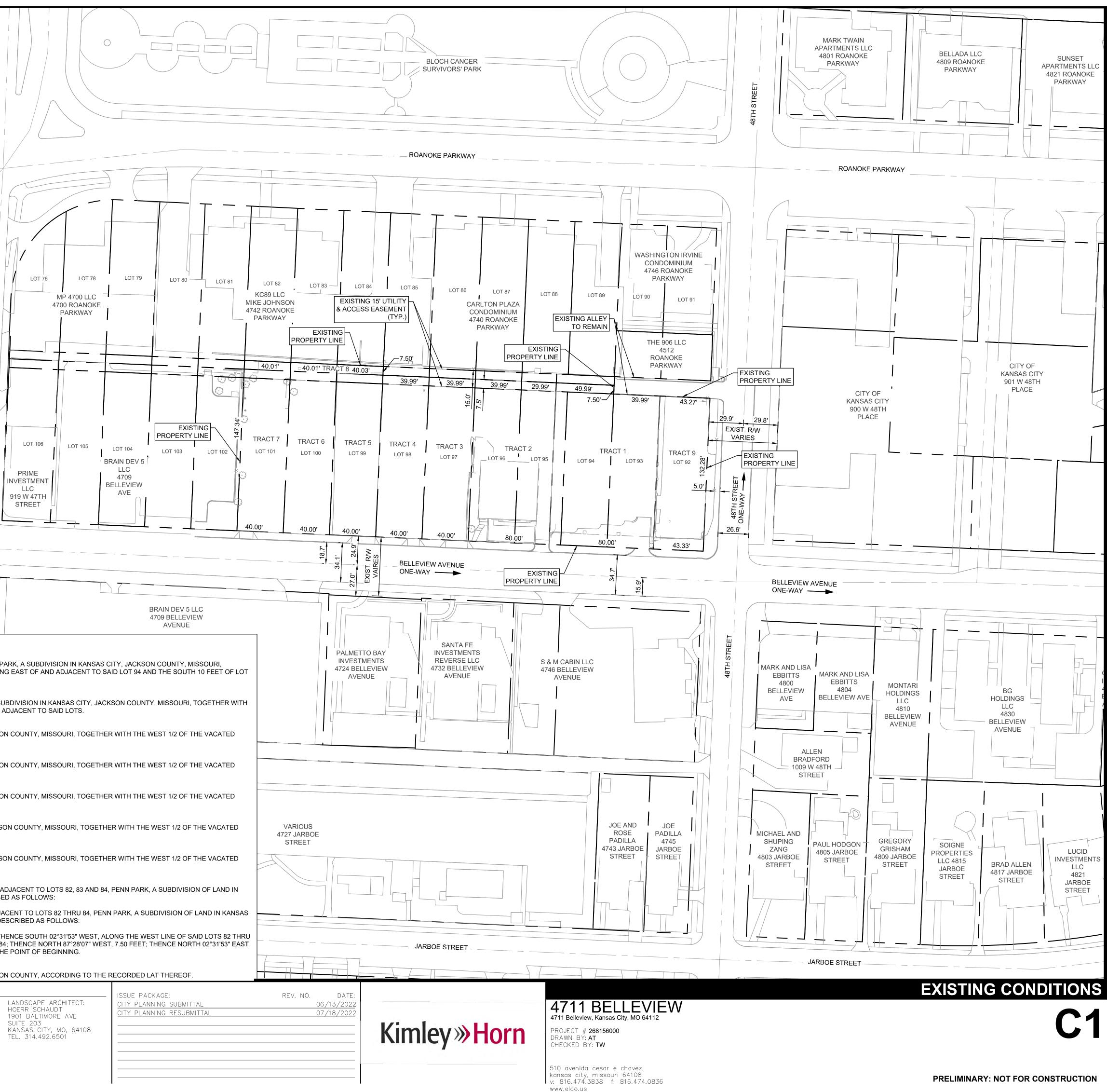
$\land$	SURVEY LEGEND	
	FOUND SECTION CORNER AS DESCRIBED	
	FOUND MONUMENT AS DESCRIBED	
	SET 1/2" X 24" REBAR & CAP "PLS 2016019010"	
()	RECORD DATA PER PLAT OF PENN PARK RECORD DATA PER CERTIFICATE OF SURVEY	
	FILED IN BOOK T36, PAGE 49, DOC. #2011E0087461	
FDC •	FIRE DEPARTMENT CONNECTION	
×y∽	FIRE HYDRANT	
WM O	WATER METER	MADISON AVE
w∨⊗	WATER VALVE POWER POLE	
<u> </u>	GUY ANCHOR	KDM 4600 SPE LLC 4651 ROANOKE
Оф	LIGHT POLE	PARKWAY
s	SANITARY SEWER MANHOLE	
TP	SIGN TELEPHONE PEDESTAL	
	- UNDERGROUND ATT LINE	
	- UNDERGROUND ELECTRIC LINE - UNDERGROUND FIBEROPTIC LINE	ROANOKE PARKWAY
	- UNDERGROUND GAS LINE	OANOKET
	- OVERHEAD ELECTRIC LINE - UNDERGROUND SEWER LINE	Ru
TV	- UNDERGROUND CABLE TELEVISION LINE	
	- UNDERGROUND WATER LINE - UNDERGROUND ZAYO LINE	
CLF	CHAIN LINK FENCE	
CONC	CONCRETE	Line to the second seco
DI	DRAIN INLET	W 47TH STREET
ELEC.	ELECTRIC	PLAZA LEGACY -
EP	EDGE OF PAVEMENT	PROPERTIES II LLC
FF	FINISHED FLOOR	PLAZA 4645 BELLEVIEW LEGACY AVE
FL	FLOWLINE	PROPERTIES II LOT 106
GP LP	GUARD POST LIGHT POLE	4646 ROANOKE
PP	POWER POLE	PARKWAY PRIME INVESTMENT
RD	ROOF DRAIN	LLC 919 W 47TH
TC	TOP OF CURB	STREET
TW	TOP OF WALL WATER METER	
WV	WATER VALVE	
(12)	PLOTTED EXCEPTION PER TITLE COMMITMENT	
$\langle A \rangle$	POTENTIAL ENCROACHMENT	
	VICINITY MAP	
W 43rd Ave	Westport Rd	
		LEGAL DESCRIPTION
	2 PLAZA WESTPORT	TRACT 1: LOTS 93 AND 94, AND THE SOUTH 10 FEET OF LOT 95, PENN PARK, A SUBDIV
	WEST PLAZA The Nelson Museur	
KANSA	W 47th St	
0	PROJECT	LOT 96 AND THE NORTH 30 FEET OF LOT 95, PENN PARK, A SUBDIVISION IN THE WEST 1/2 OF THE VACATED ALLEY LYING EAST OF AND ADJACENT TO TRACT 3:
Westwood Hills	LOCATION	LOT 97, PENN PARK, A SUBDIVISION IN KANSAS CITY, JACKSON COUNTY, MI ALLEY LYING EAST OF AND ADJACENT. TRACT 4:
Mission Woods	WESTWOOD	LOT 98, PENN PARK, A SUBDIVISION IN KANSAS CITY, JACKSON COUNTY, MI ALLEY LYING EAST OF AND ADJACENT. TRACT 5:
Contraction of the second seco	Jacob L	LOT 99, PENN PARK, A SUBDIVISION IN KANSAS CITY, JACKSON COUNTY, MI ALLEY LYING EAST OF AND ADJACENT.
	Loose Park	TRACT 6: LOT 100, PENN PARK, A SUBDIVISION IN KANSAS CITY, JACKSON COUNTY, M ALLEY LYING EAST OF AND ADJACENT.
		TRACT 7: LOT 101, PENN PARK, A SUBDIVISION IN KANSAS CITY, JACKSON COUNTY, M ALLEY LYING EAST OF AND ADJACENT.
	HINN HINN	TRACT 8: THE EAST 1/2 OF THE VACATED ALLEY LYING WEST OF AND ADJACENT TO L KANSAS CITY, JACKSON COUNTY, MISSOURI, ALSO DESCRIBED AS FOLLOW
		ALL THAT PART OF THE EXISTING 15 FOOT ALLEY LYING ADJACENT TO LOTS CITY, JACKSON COUNTY, MISSOURI, BEING BOUNDED AND DESCRIBED AS F
	GRAPHIC SCALE IN FEET	
		BEGINNING AT THE NORTHWEST CORNER OF SAID LOT 82; THENCE SOUTH 84, 120.00 FEET TO THE SOUTHWEST CORNER OF SAID LOT 84; THENCE NOF 120.00 FEET; THENCE SOUTH 87°28'07" EAST, 7.50 FEET TO THE POINT OF BE
		84, 120.00 FEET TO THE SOUTHWEST CORNER OF SAID LOT 84; THENCE NOF
	0 20 40 80 CONSULTANTS M/E/P:	84, 120.00 FEET TO THE SOUTHWEST CORNER OF SAID LOT 84; THENCE NO 120.00 FEET; THENCE SOUTH 87°28'07" EAST, 7.50 FEET TO THE POINT OF B TRACT 9:

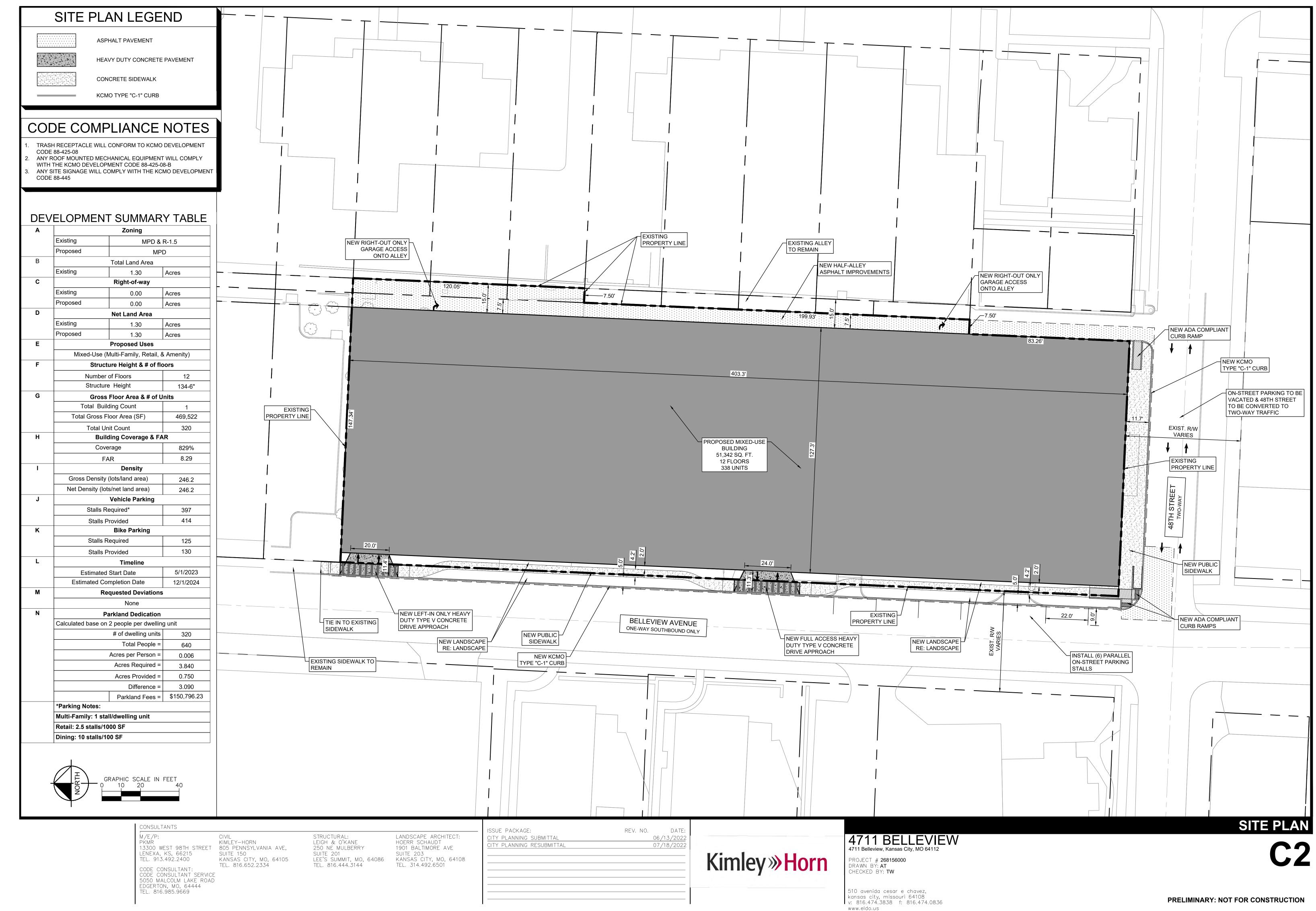
M/E/P: PKMR 13300 WEST 98TH STREET 805 PENNSYLVANIA AVE, LENEXA, KS, 66215 TEL. 913.492.2400 CODE CONSULTANT: CODE CONSULTANT SERVICE 5050 MALCOLM LAKE ROAD EDGERTON, MO, 64444 TEL. 816.985.9669

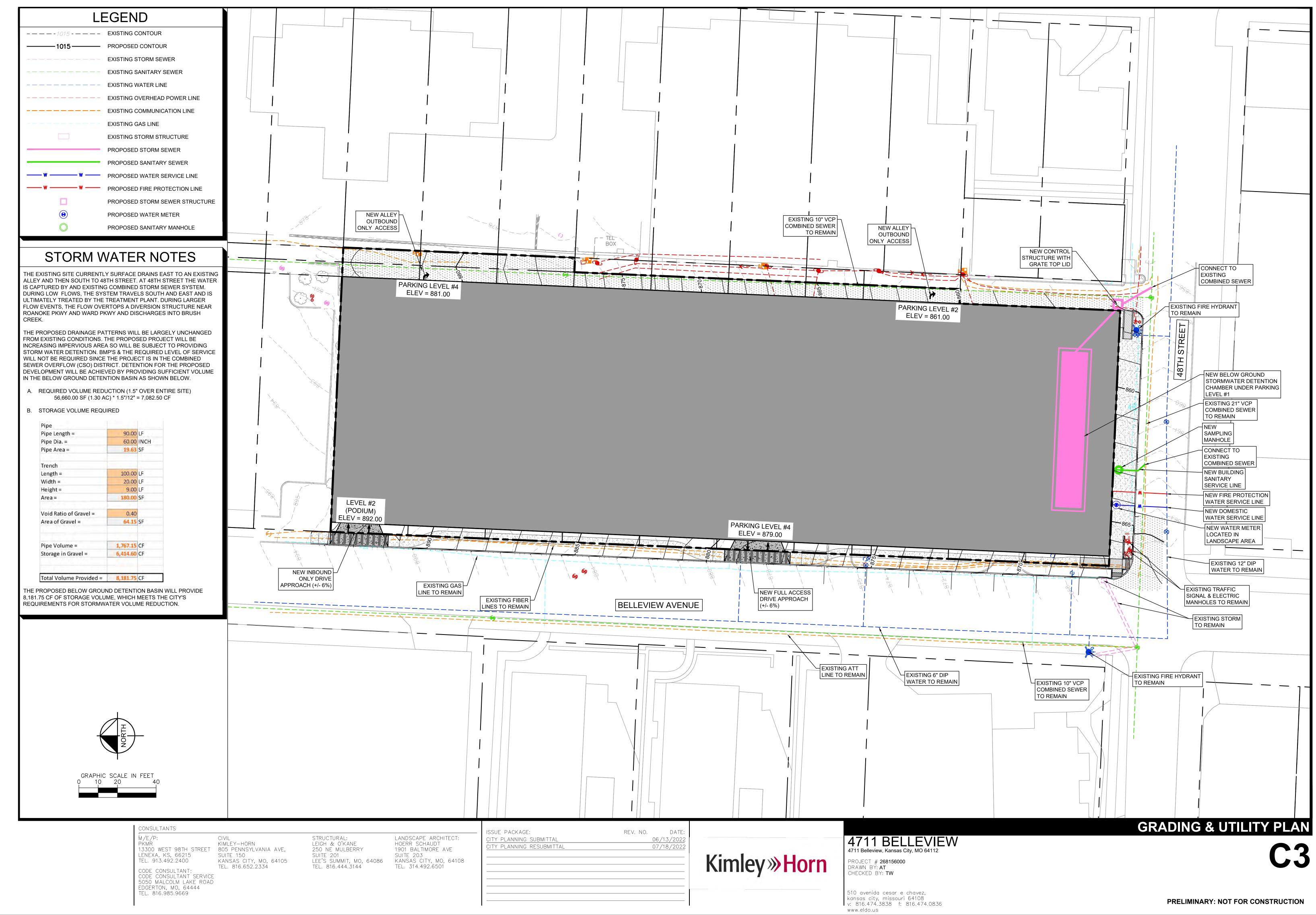
CIVIL KIMLEY—HORN SUITE 150 KANSAS CITY, MO, 64105 TEL. 816.652.2334

STRUCTURAL: LEIGH & O'KANE 250 NE MULBERRY SUITE 201 LEE'S SUMMIT, MO, 64086 TEL. 816.444.3144













VIEW 04 - BELLEVIEW LOOKING SOUTH



VIEW 03 - BELLEVIEW ELEVATION, LOOKING EAST

M/E/P: PKMR 13300 WEST 98TH STREET LENEXA, KS, 66215 TEL. 913.492.2400

CODE CONSULTANT: CODE CONSULTANT SERVICE 5050 MALCOLM LAKE ROAD EDGERTON, MO, 64444 TEL. 816.985.9669

**CIVIL** KIMLEY-HORN 805 PENNSYLVANIA AVE, SUITE 150 KANSAS CITY, MO, 64105 TEL. 816.652.2334

STRUCTURAL: LEIGH & O'KANE 250 NE MULBERRY SUITE 201 LEE'S SUMMIT, MO, 64086 TEL. 816.444.3144

LANDSCAPE ARCHITECT: HOERR SCHAUDT 1901 BALTIMORE AVE SUITE 203 KANSAS CITY, MO, 64108 TEL. 314.492.6501



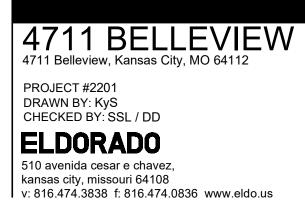


VIEW 01 - 48TH ST & ROANOKE PKWY, LOOKING NORTHWEST

ISSUE PACKAGE: CITY PLANNING SUBMITTAL CITY PLANNING RESUBMITTAL

REV. NO.

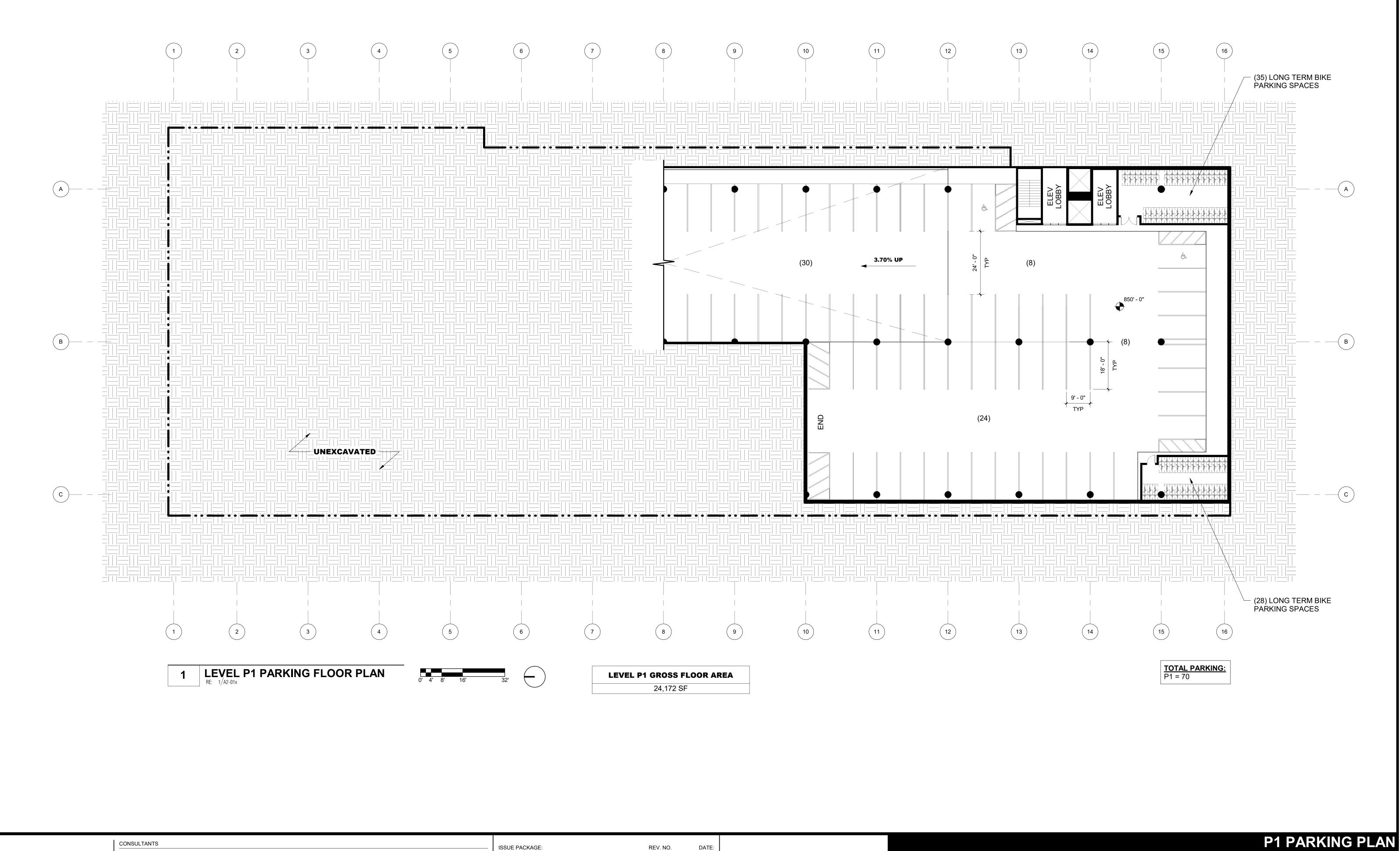
DATE: 06/13/2022 07/18/2022



NOTE: RENDERINGS ARE INTENDED TO SHOW CONCEPTUAL INTENT ONLY.








#### M/E/P: PKMR 13300 WEST 98TH STREET LENEXA, KS, 66215 TEL. 913.492.2400

CODE CONSULTANT: CODE CONSULTANT SERVICE 5050 MALCOLM LAKE ROAD EDGERTON, MO, 64444 TEL. 816.985.9669

**CIVIL** KIMLEY-HORN 805 PENNSYLVANIA AVE, SUITE 150 KANSAS CITY, MO, 64105 TEL. 816.652.2334

STRUCTURAL: LEIGH & O'KANE 250 NE MULBERRY SUITE 201 LEE'S SUMMIT, MO, 64086 TEL. 816.444.3144

LANDSCAPE ARCHITECT: HOERR SCHAUDT 1901 BALTIMORE AVE SUITE 203 KANSAS CITY, MO, 64108 TEL. 314.492.6501

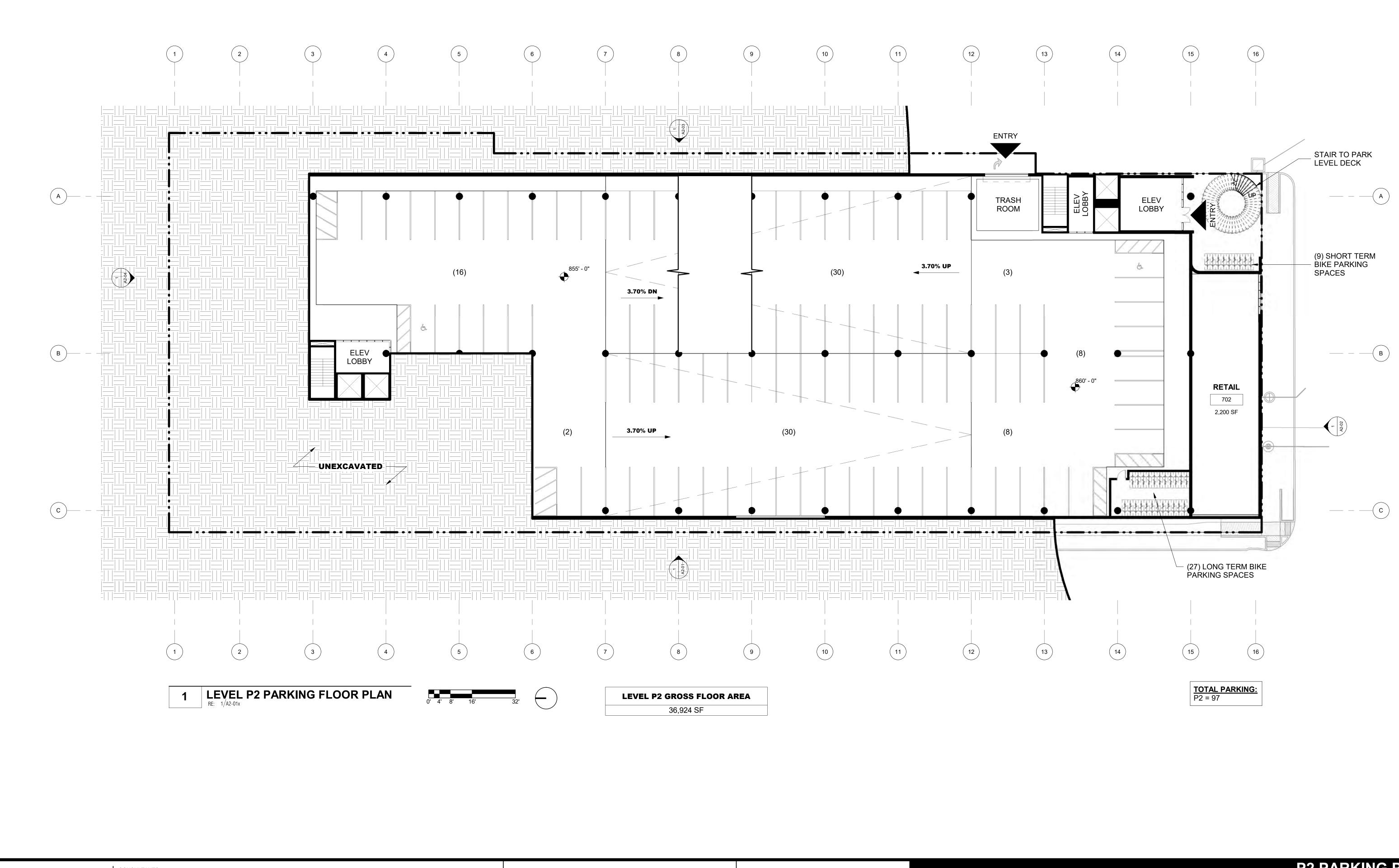


ISSUE PACKAGE: CITY PLANNING SUBMITTAL CITY PLANNING RESUBMITTAL REV. NO. DATE: 06/13/2022 07/18/2022



v: 816.474.3838 f: 816.474.0836 www.eldo.us

ARCHITECTURAL CORPORATION



#### M/E/P: PKMR 13300 WEST 98TH STREET LENEXA, KS, 66215 TEL. 913.492.2400

CODE CONSULTANT: CODE CONSULTANT SERVICE 5050 MALCOLM LAKE ROAD EDGERTON, MO, 64444 TEL. 816.985.9669

**CIVIL** KIMLEY-HORN 805 PENNSYLVANIA AVE, SUITE 150 KANSAS CITY, MO, 64105 TEL. 816.652.2334

STRUCTURAL: LEIGH & O'KANE 250 NE MULBERRY SUITE 201 LEE'S SUMMIT, MO, 64086 TEL. 816.444.3144

TEL. 314.492.6501



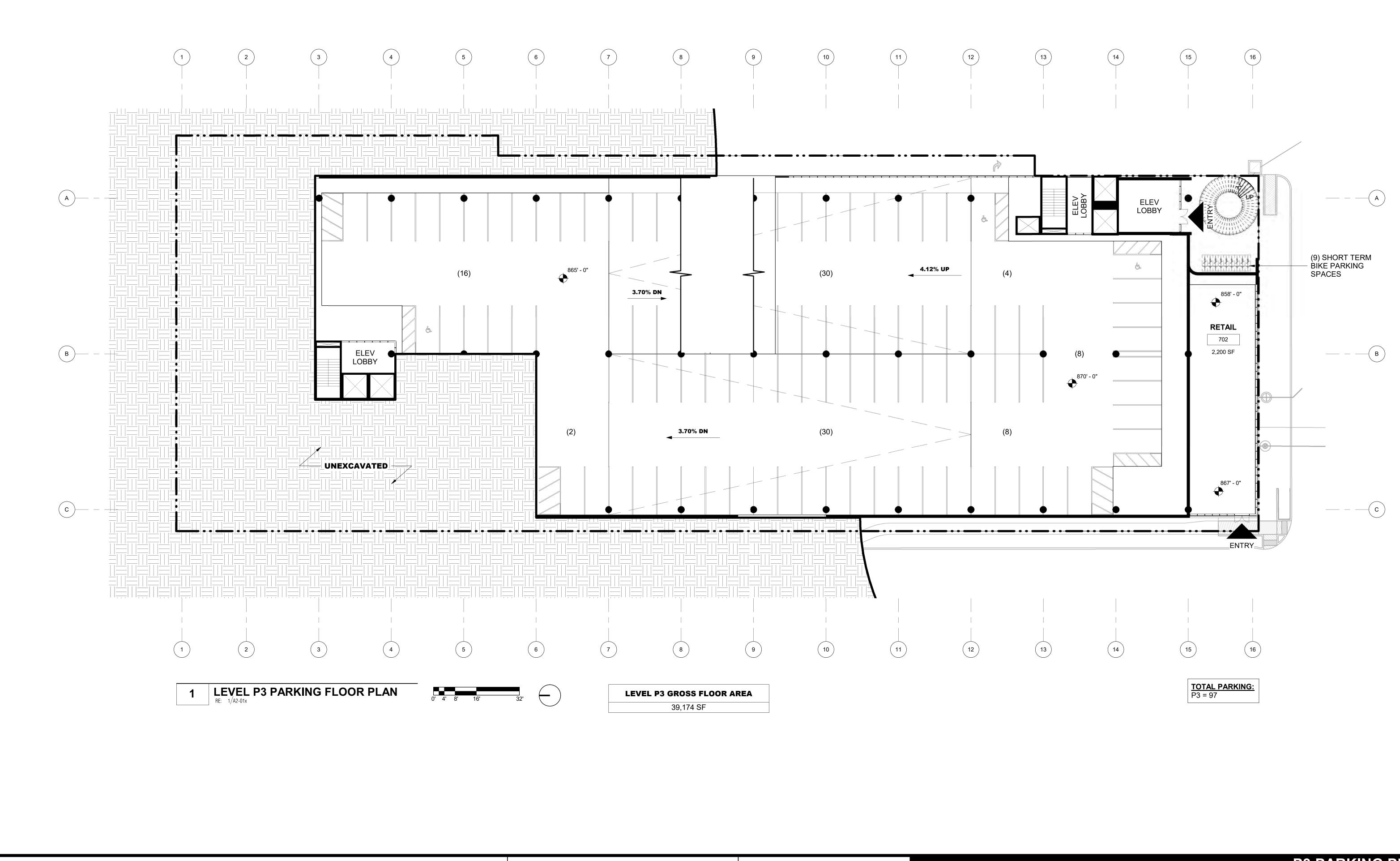
ISSUE PACKAGE: CITY PLANNING SUBMITTAL CITY PLANNING RESUBMITTAL REV. NO. DATE: 06/13/2022 07/18/2022





v: 816.474.3838 f: 816.474.0836 www.eldo.us

ARCHITECTURAL CORPORATION



#### M/E/P: PKMR 13300 WEST 98TH STREET LENEXA, KS, 66215 TEL. 913.492.2400

CODE CONSULTANT: CODE CONSULTANT SERVICE 5050 MALCOLM LAKE ROAD EDGERTON, MO, 64444 TEL. 816.985.9669

**CIVIL** KIMLEY-HORN

STRUCTURAL: LEIGH & O'KANE 805 PENNSYLVANIA AVE, SUITE 150 KANSAS CITY, MO, 64105 TEL. 816.652.2334 TEL. 816.444.3144

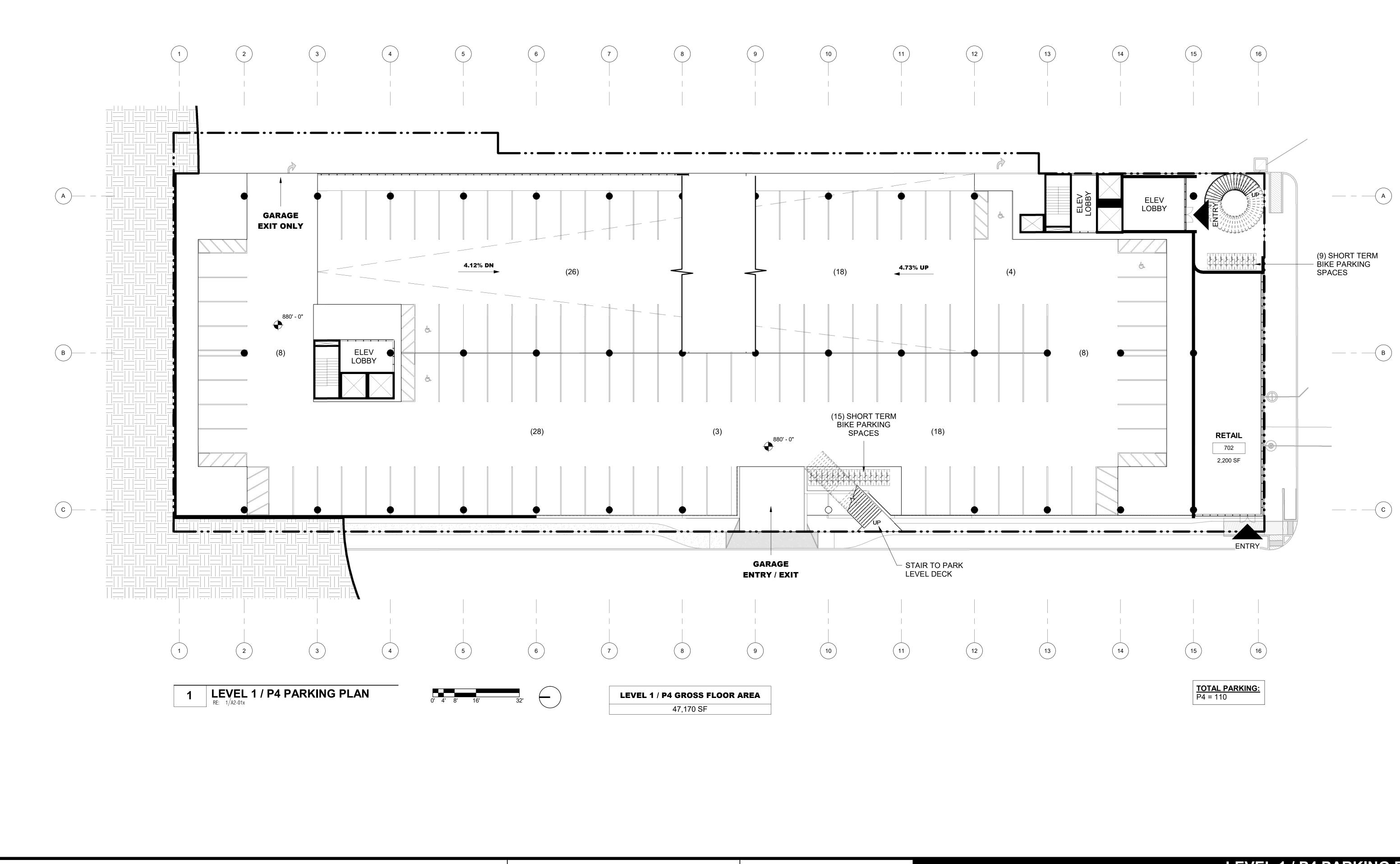
250 NE MULBERRY SUITE 201 LEE'S SUMMIT, MO, 64086

LANDSCAPE ARCHITECT: HOERR SCHAUDT 1901 BALTIMORE AVE SUITE 203 KANSAS CITY, MO, 64108 TEL. 314.492.6501

ISSUE PACKAGE: CITY PLANNING SUBMITTAL CITY PLANNING RESUBMITTAL REV. NO. DATE: 06/13/2022 07/18/2022







#### M/E/P: PKMR 13300 WEST 98TH STREET LENEXA, KS, 66215 TEL. 913.492.2400

TEL. 816.985.9669


CODE CONSULTANT: CODE CONSULTANT SERVICE 5050 MALCOLM LAKE ROAD EDGERTON, MO, 64444

805 PENNSYLVANIA AVE, SUITE 150 KANSAS CITY, MO, 64105 TEL. 816.652.2334

**CIVIL** KIMLEY-HORN

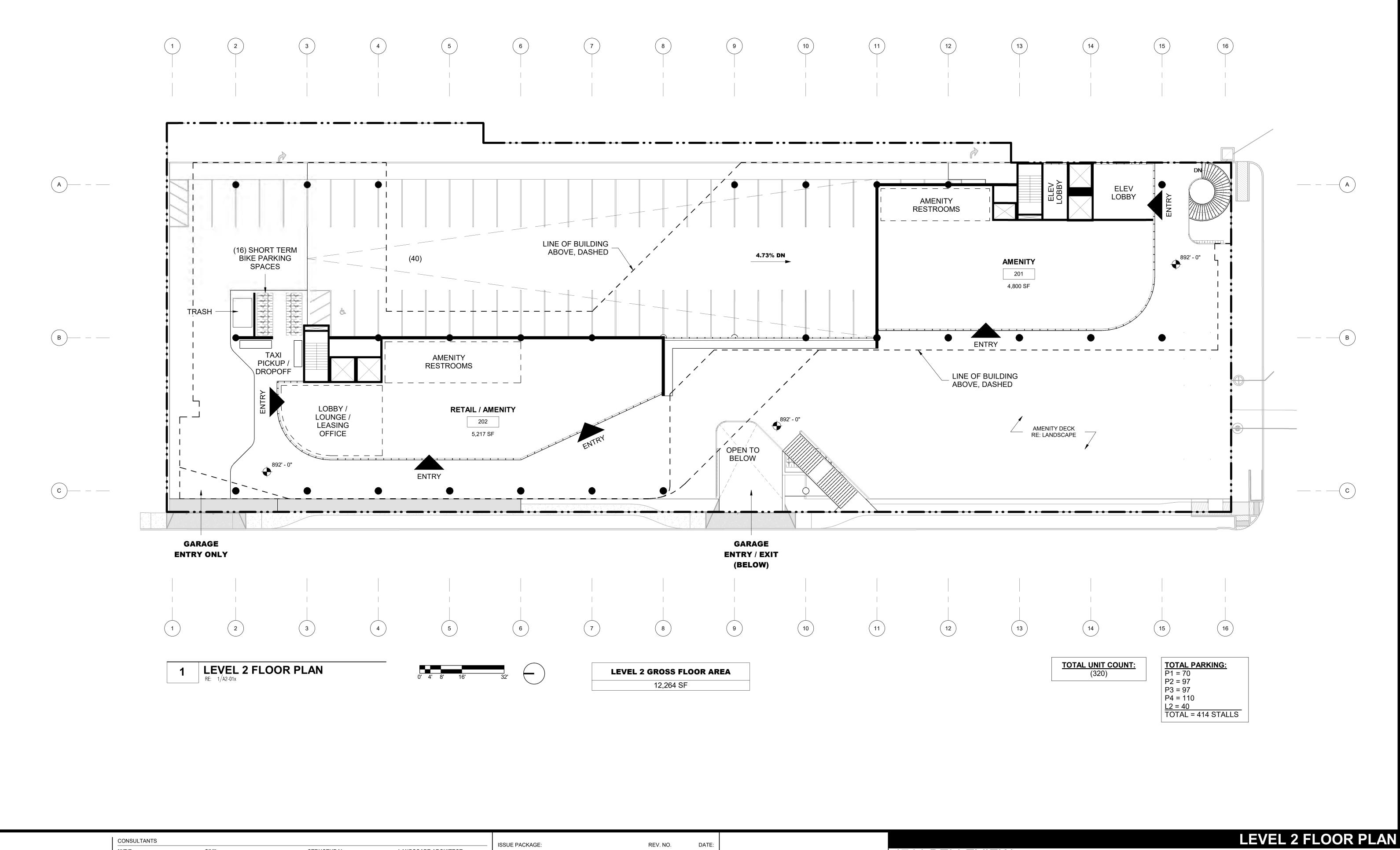
STRUCTURAL: LEIGH & O'KANE 250 NE MULBERRY SUITE 201 LEE'S SUMMIT, MO, 64086 TEL. 816.444.3144

LANDSCAPE ARCHITECT: HOERR SCHAUDT 1901 BALTIMORE AVE SUITE 203 KANSAS CITY, MO, 64108 TEL. 314.492.6501



ISSUE PACKAGE: CITY PLANNING SUBMITTAL CITY PLANNING RESUBMITTAL REV. NO. DATE: 06/13/2022 07/18/2022





M/E/P: PKMR 13300 WEST 98TH STREET LENEXA, KS, 66215 TEL. 913.492.2400

**CIVIL** KIMLEY-HORN 805 PENNSYLVANIA AVE, SUITE 150 KANSAS CITY, MO, 64105 TEL. 816.652.2334

STRUCTURAL: LEIGH & O'KANE 250 NE MULBERRY SUITE 201 LEE'S SUMMIT, MO, 64086 TEL. 816.444.3144

LANDSCAPE ARCHITECT: HOERR SCHAUDT 1901 BALTIMORE AVE SUITE 203 KANSAS CITY, MO, 64108 TEL. 314.492.6501

CODE CONSULTANT: CODE CONSULTANT SERVICE 5050 MALCOLM LAKE ROAD EDGERTON, MO, 64444 TEL. 816.985.9669

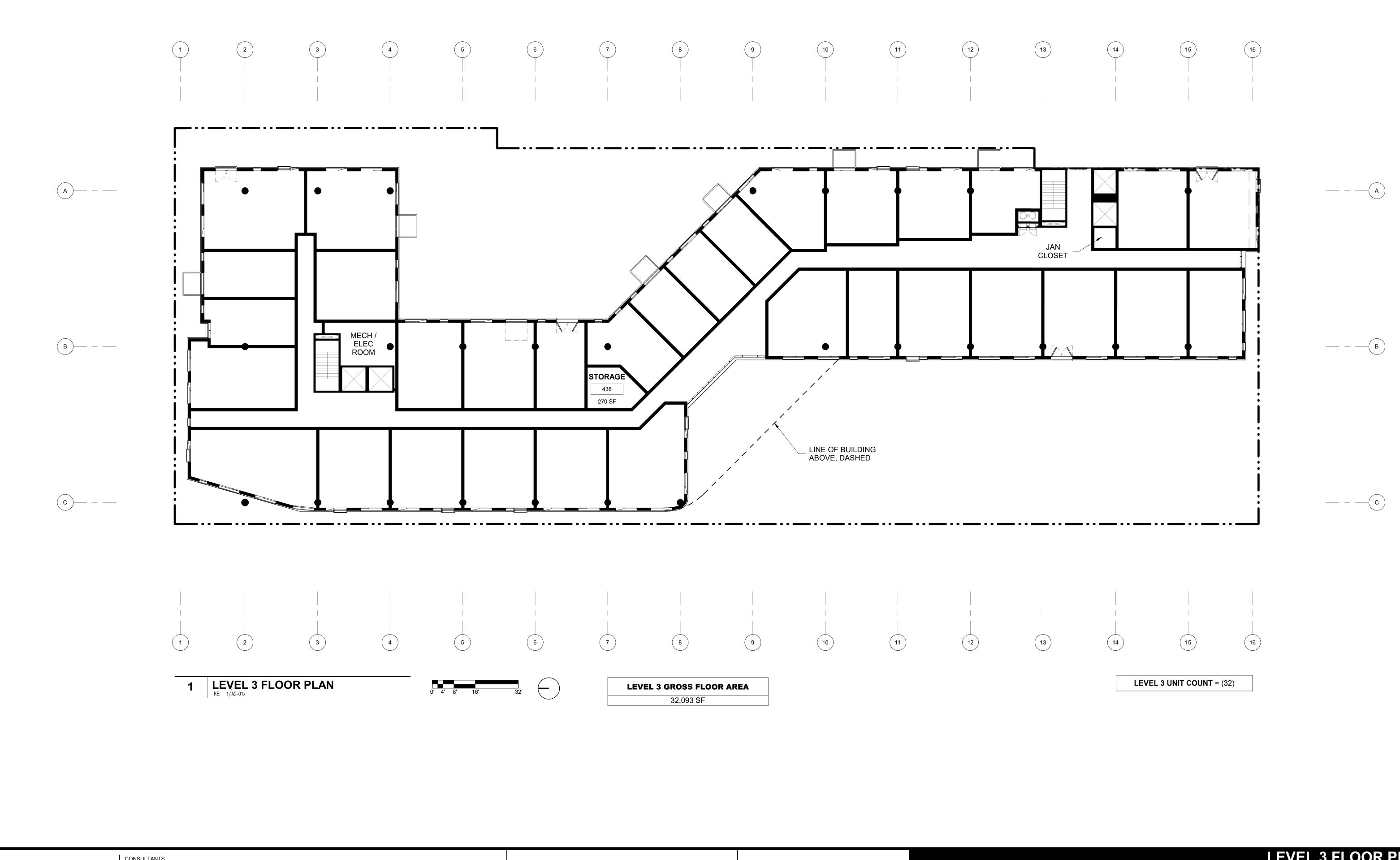


CITY PLANNING SUBMITTAL CITY PLANNING RESUBMITTAL

06/13/2022 07/18/2022



ARCHITECTURAL CORPORATION



M/E/P: PKMR 13300 WEST 98TH STREET LENEXA, KS, 66215 TEL. 913.492.2400

CODE CONSULTANT: CODE CONSULTANT SERVICE 5050 MALCOLM LAKE ROAD EDGERTON, MO, 64444 TEL. 816.985.9669

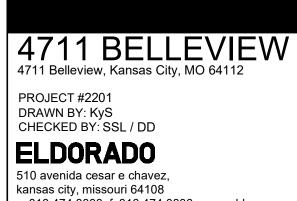
**CIVIL** KIMLEY-HORN 805 PENNSYLVANIA AVE, SUITE 150250 NE MULBERRY SUITE 201KANSAS CITY, MO, 64105LEE'S SUMMIT, MO, 64086 TEL. 816.652.2334

STRUCTURAL: LEIGH & O'KANE TEL. 816.444.3144

TEL. 314.492.6501



ISSUE PACKAGE: CITY PLANNING SUBMITTAL CITY PLANNING RESUBMITTAL REV. NO. DATE: 06/13/2022 07/18/2022

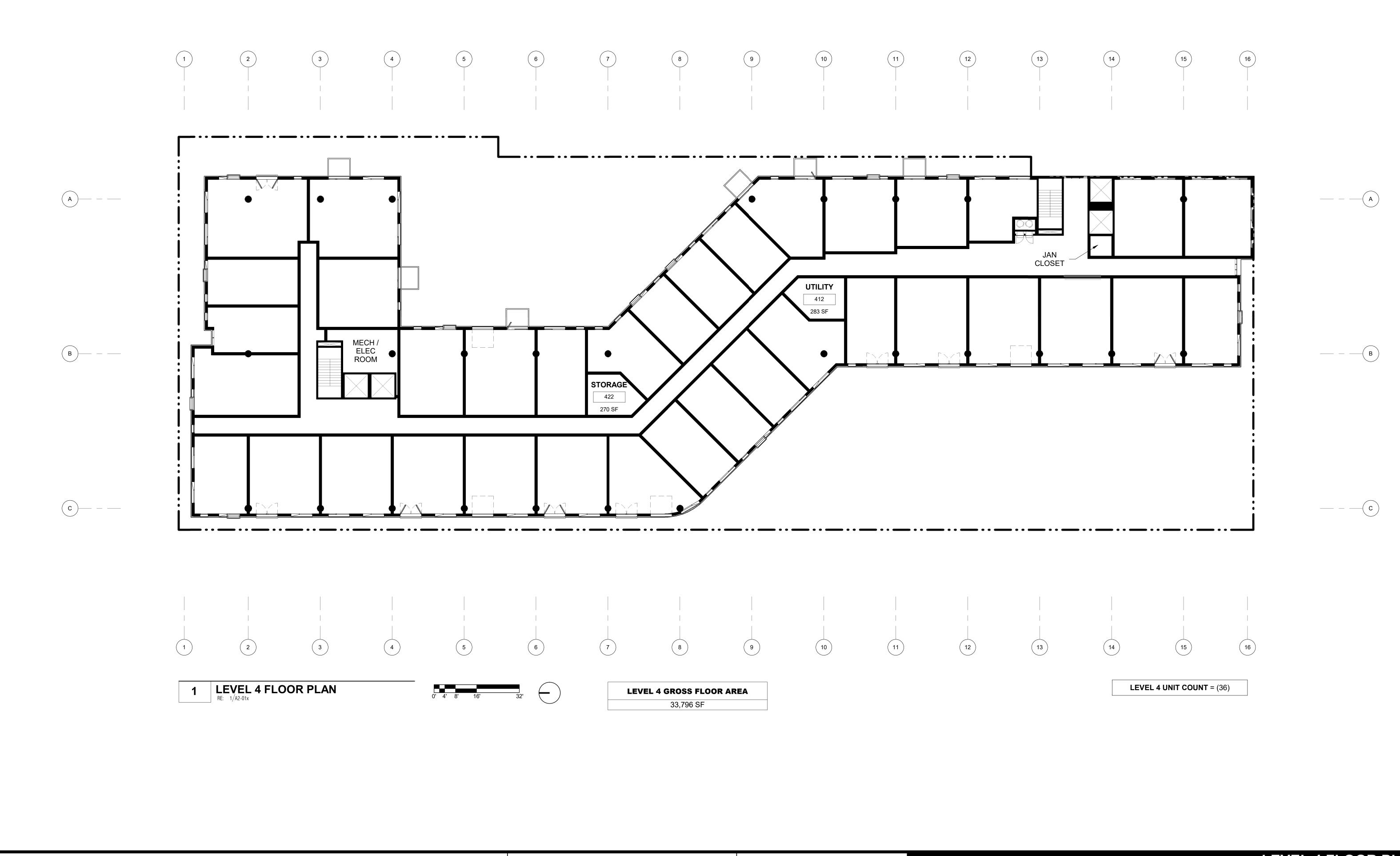






v: 816.474.3838 f: 816.474.0836 www.eldo.us

ARCHITECTURAL CORPORATION



M/E/P: PKMR 13300 WEST 98TH STREET LENEXA, KS, 66215 TEL. 913.492.2400

TEL. 816.985.9669

TEL. 816.652.2334 CODE CONSULTANT: CODE CONSULTANT SERVICE 5050 MALCOLM LAKE ROAD EDGERTON, MO, 64444

CIVIL

KIMLEY-HORN 805 PENNSYLVANIA AVE, SUITE 150 KANSAS CITY, MO, 64105

STRUCTURAL: LEIGH & O'KANE 250 NE MULBERRY SUITE 201 LEE'S SUMMIT, MO, 64086 TEL. 816.444.3144

TEL. 314.492.6501



ISSUE PACKAGE: CITY PLANNING SUBMITTAL CITY PLANNING RESUBMITTAL REV. NO. DATE: 06/13/2022 07/18/2022

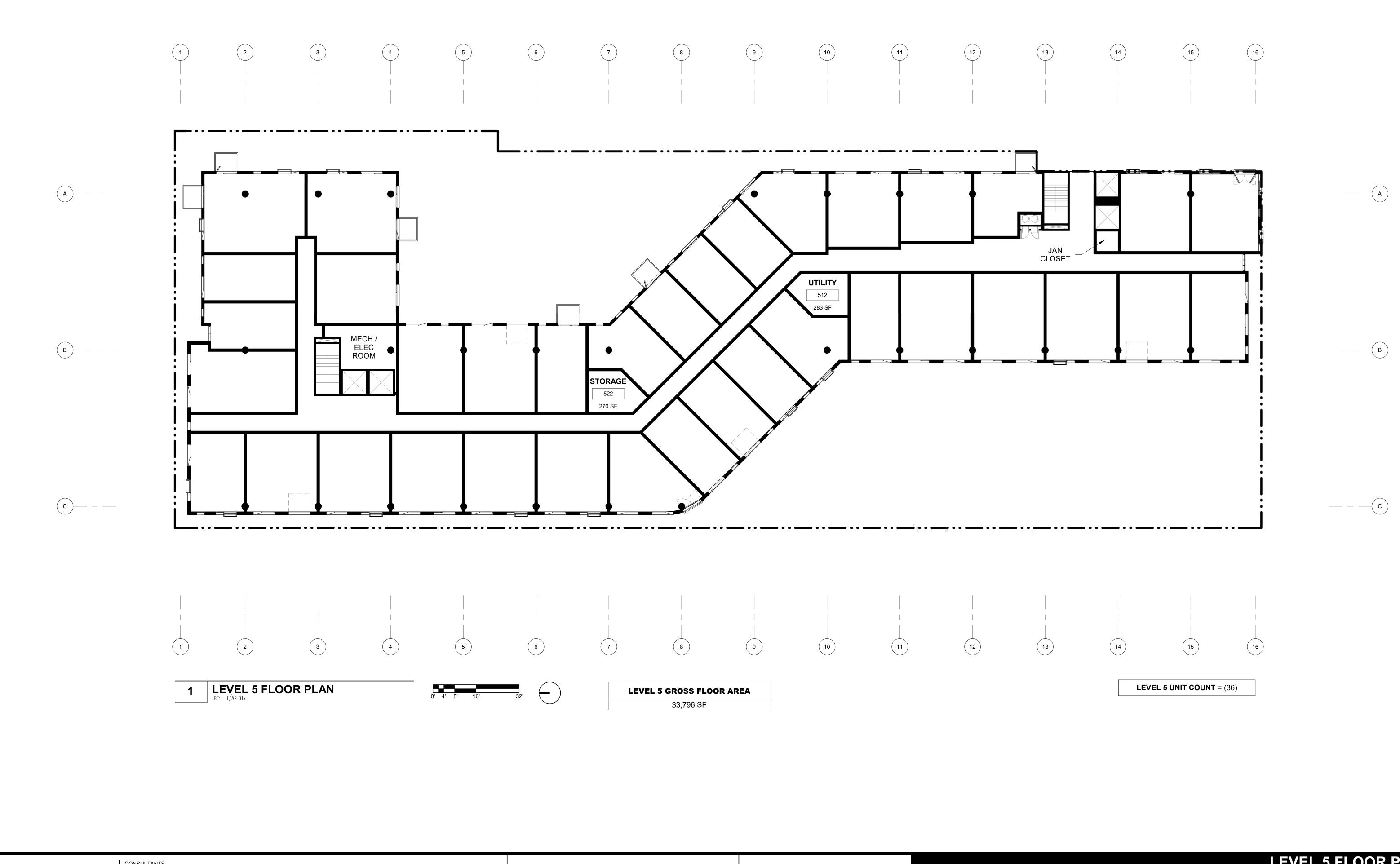






PRELIMINARY: NOT FOR CONSTRUCTION

ARCHITECTURAL CORPORATION



M/E/P: PKMR 13300 WEST 98TH STREET LENEXA, KS, 66215 TEL. 913.492.2400

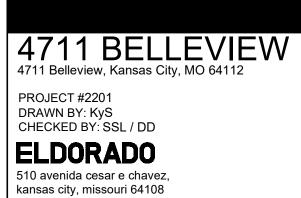
KIMLEY-HORN 805 PENNSYLVANIA AVE, SUITE 150 KANSAS CITY, MO, 64105 TEL. 816.652.2334

CIVIL

STRUCTURAL: LEIGH & O'KANE 250 NE MULBERRY SUITE 201 LEE'S SUMMIT, MO, 64086 TEL. 816.444.3144

LANDSCAPE ARCHITECT: HOERR SCHAUDT 1901 BALTIMORE AVE SUITE 203 KANSAS CITY, MO, 64108 TEL. 314.492.6501

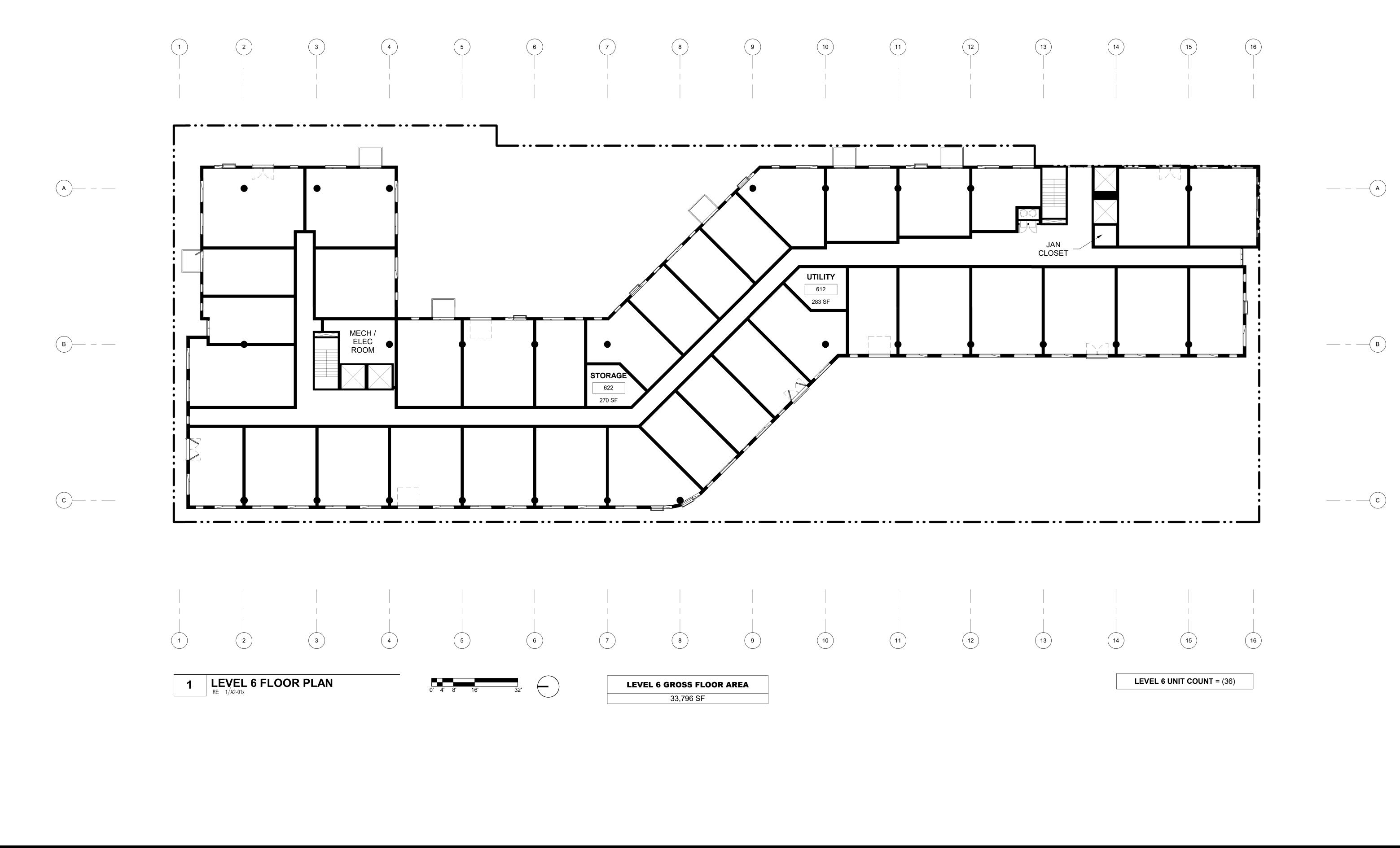
CODE CONSULTANT: CODE CONSULTANT SERVICE 5050 MALCOLM LAKE ROAD EDGERTON, MO, 64444 TEL. 816.985.9669



ISSUE PACKAGE: CITY PLANNING SUBMITTAL CITY PLANNING RESUBMITTAL

DATE: REV. NO. 06/13/2022 07/18/2022





M/E/P: PKMR 13300 WEST 98TH STREET LENEXA, KS, 66215 TEL. 913.492.2400

CIVIL KIMLEY-HORN 805 PENNSYLVANIA AVE, SUITE 150 KANSAS CITY, MO, 64105 TEL. 816.652.2334

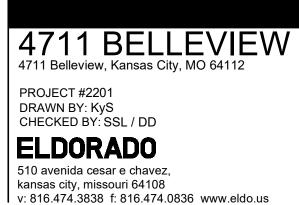
STRUCTURAL: LEIGH & O'KANE 250 NE MULBERRY SUITE 201 LEE'S SUMMIT, MO, 64086 TEL. 816.444.3144

TEL. 314.492.6501

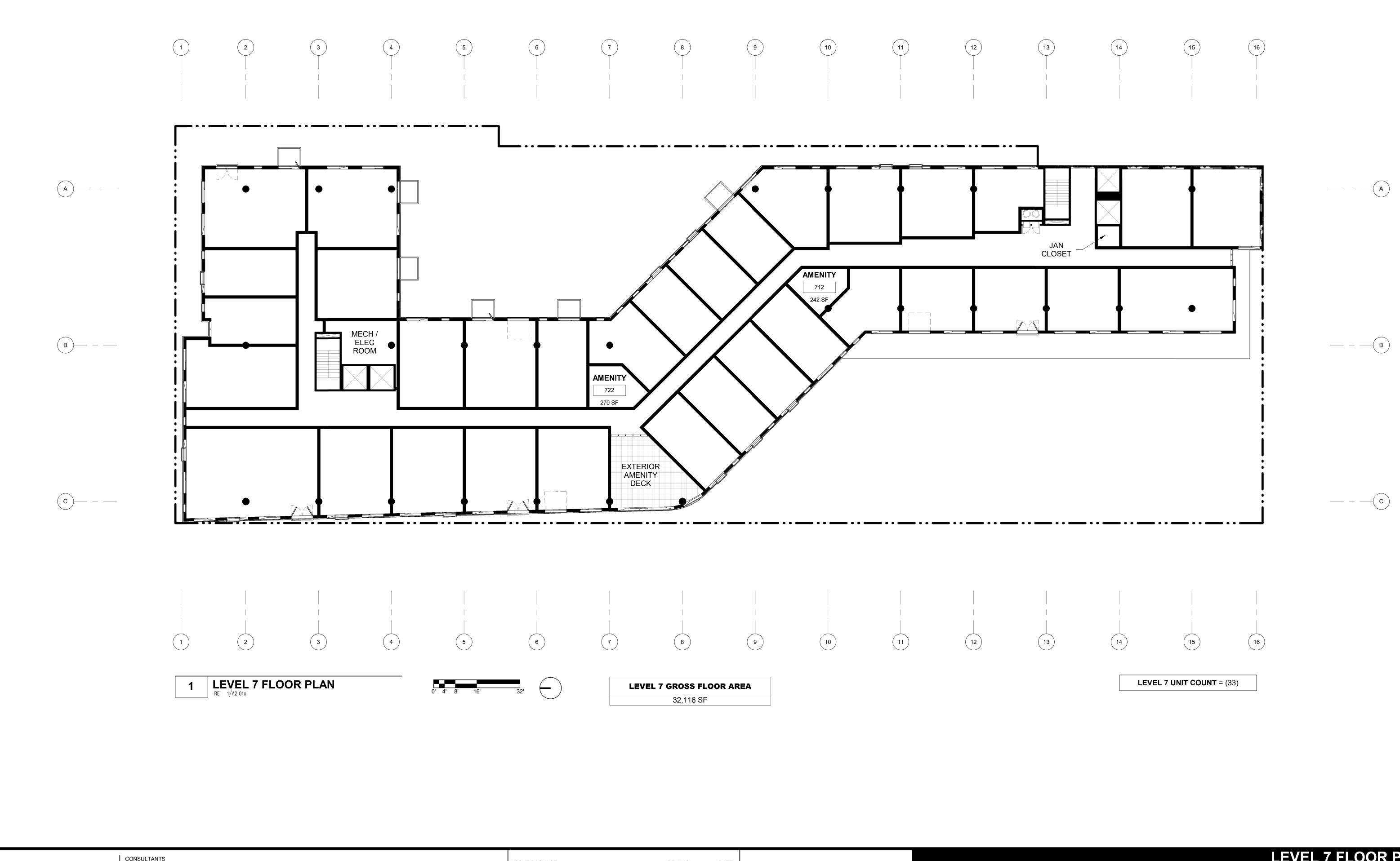
CODE CONSULTANT: CODE CONSULTANT SERVICE 5050 MALCOLM LAKE ROAD EDGERTON, MO, 64444 TEL. 816.985.9669



ISSUE PACKAGE: CITY PLANNING SUBMITTAL CITY PLANNING RESUBMITTAL REV. NO. DATE: 06/13/2022 07/18/2022







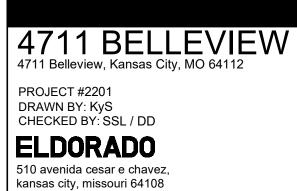
M/E/P: PKMR 13300 WEST 98TH STREET LENEXA, KS, 66215 TEL. 913.492.2400

CODE CONSULTANT: CODE CONSULTANT SERVICE 5050 MALCOLM LAKE ROAD EDGERTON, MO, 64444 TEL. 816.985.9669

CIVIL KIMLEY-HORN 805 PENNSYLVANIA AVE, SUITE 150 KANSAS CITY, MO, 64105 TEL. 816.652.2334

STRUCTURAL: LEIGH & O'KANE 250 NE MULBERRY SUITE 201 LEE'S SUMMIT, MO, 64086 TEL. 816.444.3144

LANDSCAPE ARCHITECT: HOERR SCHAUDT 1901 BALTIMORE AVE SUITE 203 KANSAS CITY, MO, 64108 TEL. 314.492.6501

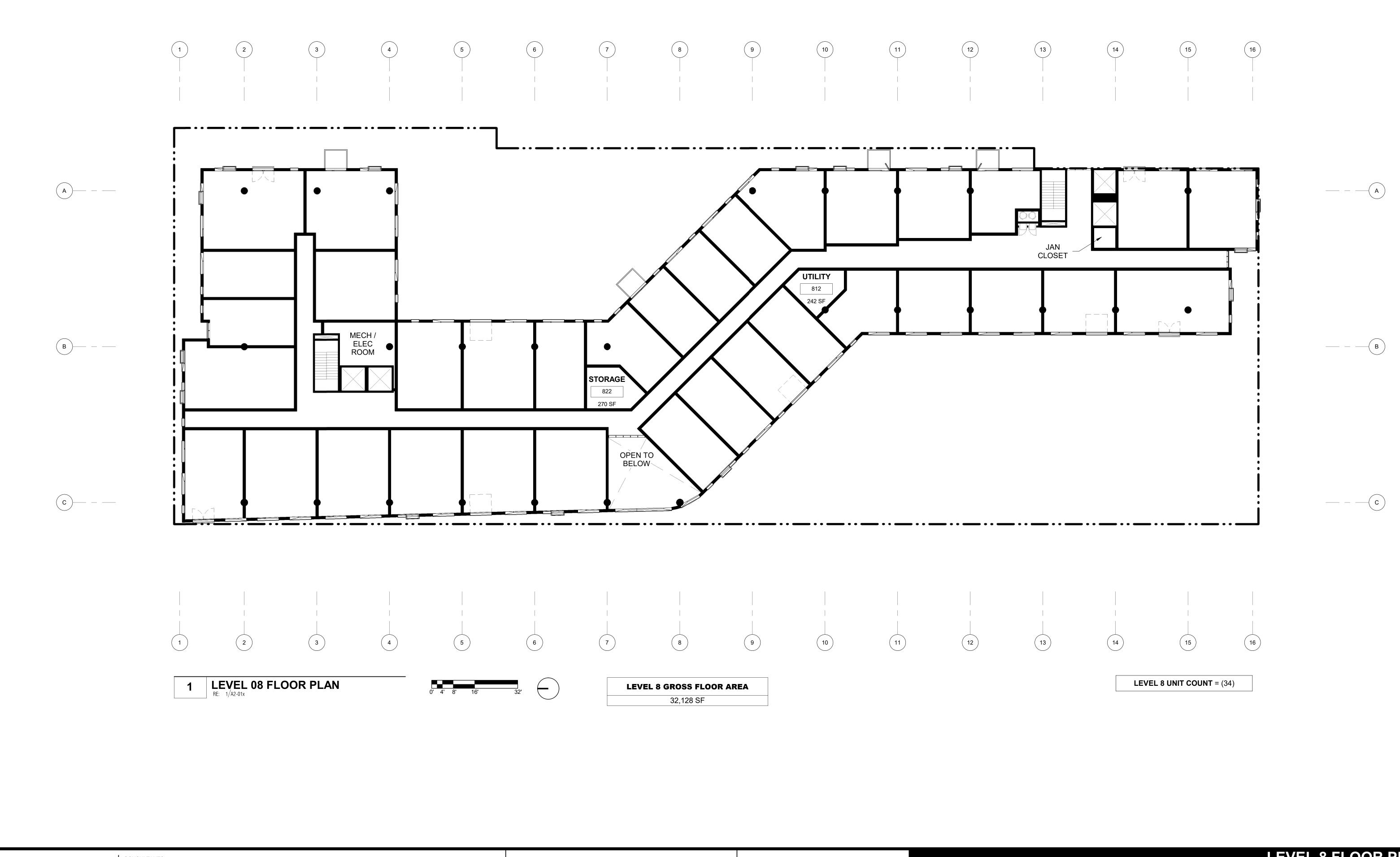


ISSUE PACKAGE: CITY PLANNING SUBMITTAL CITY PLANNING RESUBMITTAL REV. NO. DATE: 06/13/2022 07/18/2022



v: 816.474.3838 f: 816.474.0836 www.eldo.us

ARCHITECTURAL CORPORATION



M/E/P: PKMR 13300 WEST 98TH STREET LENEXA, KS, 66215 TEL. 913.492.2400

CODE CONSULTANT: CODE CONSULTANT SERVICE 5050 MALCOLM LAKE ROAD EDGERTON, MO, 64444 TEL. 816.985.9669


CIVIL KIMLEY-HORN 805 PENNSYLVANIA AVE, SUITE 150 KANSAS CITY, MO, 64105 TEL. 816.652.2334

STRUCTURAL: LEIGH & O'KANE 250 NE MULBERRY SUITE 201 LEE'S SUMMIT, MO, 64086 TEL. 816.444.3144

TEL. 314.492.6501



ISSUE PACKAGE: CITY PLANNING SUBMITTAL CITY PLANNING RESUBMITTAL REV. NO. DATE: 06/13/2022 07/18/2022

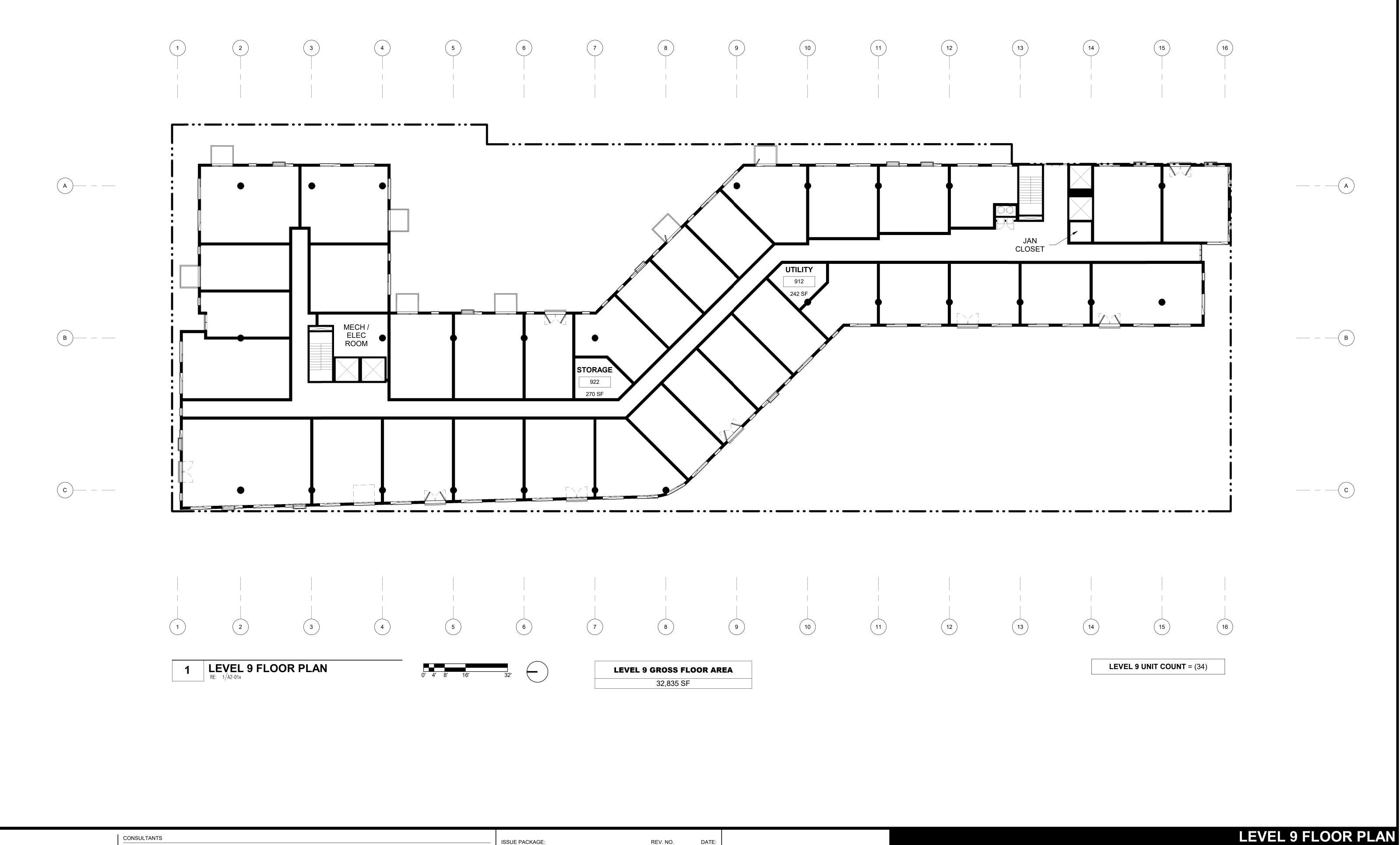






v: 816.474.3838 f: 816.474.0836 www.eldo.us

ARCHITECTURAL CORPORATION



M/E/P: PKMR 13300 WEST 98TH STREET LENEXA, KS, 66215 TEL. 913.492.2400

TEL. 816.985.9669

KANSAS CITY, MO, 64105 TEL. 816.652.2334 CODE CONSULTANT: CODE CONSULTANT SERVICE 5050 MALCOLM LAKE ROAD EDGERTON, MO, 64444

CIVIL

KIMLEY-HORN

805 PENNSYLVANIA AVE, SUITE 150

STRUCTURAL: LEIGH & O'KANE 250 NE MULBERRY SUITE 201 LEE'S SUMMIT, MO, 64086 TEL. 816.444.3144

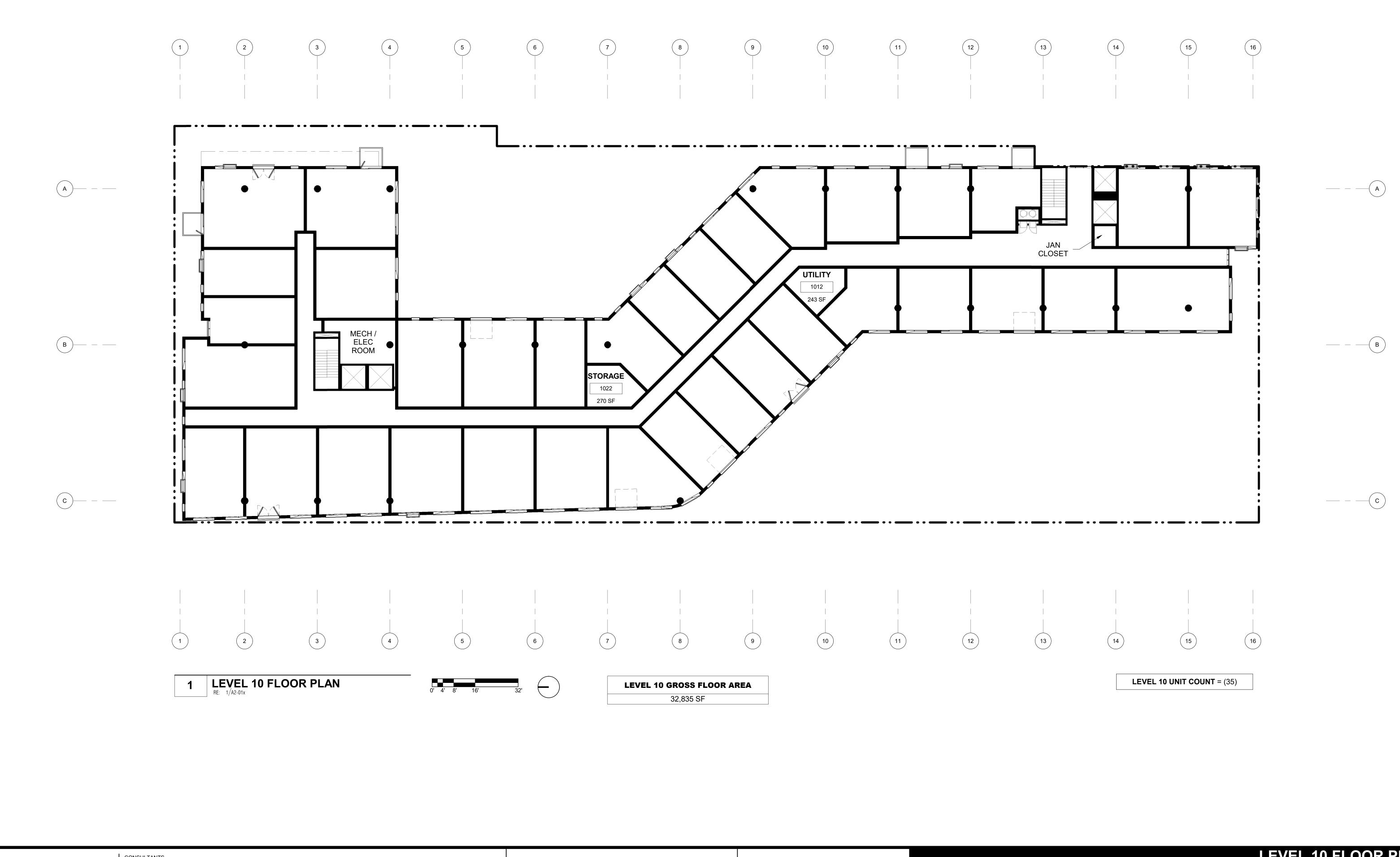
LANDSCAPE ARCHITECT: HOERR SCHAUDT 1901 BALTIMORE AVE SUITE 203 KANSAS CITY, MO, 64108 TEL. 314.492.6501

ISSUE PACKAGE: CITY PLANNING SUBMITTAL CITY PLANNING RESUBMITTAL REV. NO. DATE: 06/13/2022 07/18/2022





ARCHITECTURAL CORPORATION



M/E/P: PKMR 13300 WEST 98TH STREET LENEXA, KS, 66215 TEL. 913.492.2400

CODE CONSULTANT: CODE CONSULTANT SERVICE 5050 MALCOLM LAKE ROAD EDGERTON, MO, 64444 TEL. 816.985.9669

CIVIL

KIMLEY-HORN

TEL. 816.652.2334

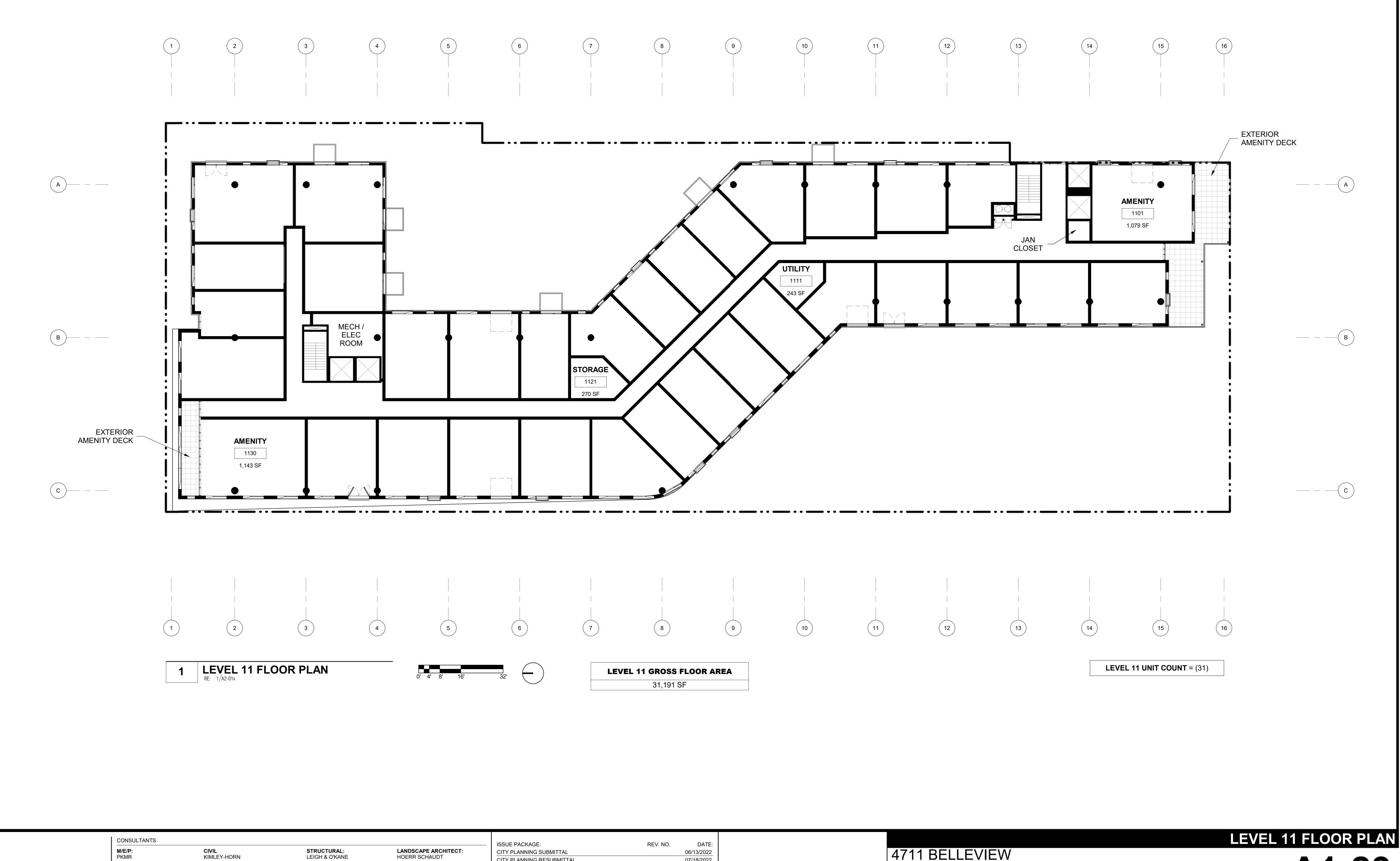
STRUCTURAL: LEIGH & O'KANE 805 PENNSYLVANIA AVE, SUITE 150 250 NE MULBERRY SUITE 201 KANSAS CITY, MO, 64105 LEE'S SUMMIT, MO, 64086 TEL. 816.444.3144

LANDSCAPE ARCHITECT: HOERR SCHAUDT 1901 BALTIMORE AVE SUITE 203 KANSAS CITY, MO, 64108 TEL. 314.492.6501

ISSUE PACKAGE: CITY PLANNING SUBMITTAL CITY PLANNING RESUBMITTAL REV. NO. DATE: 06/13/2022 07/18/2022







#### M/E/P: PKMR 13300 WEST 98TH STREET LENEXA, KS, 66215 TEL. 913.492.2400


CODE CONSULTANT: CODE CONSULTANT SERVICE 5050 MALCOLM LAKE ROAD EDGERTON, MO, 64444 TEL. 816.985.9669

KIMLEY-HORN 805 PENNSYLVANIA AVE, SUITE 150 KANSAS CITY, MO, 64105 TEL. 816.652.2334

STRUCTURAL: LEIGH & O'KANE 250 NE MULBERRY SUITE 201 LEE'S SUMMIT, MO, 64086 TEL. 816.444.3144

1901 BALTIMORE AVE SUITE 203 KANSAS CITY, MO, 64108 TEL. 314.492.6501

		$\bigcap$
6'	32'	$\overline{\bigcirc}$

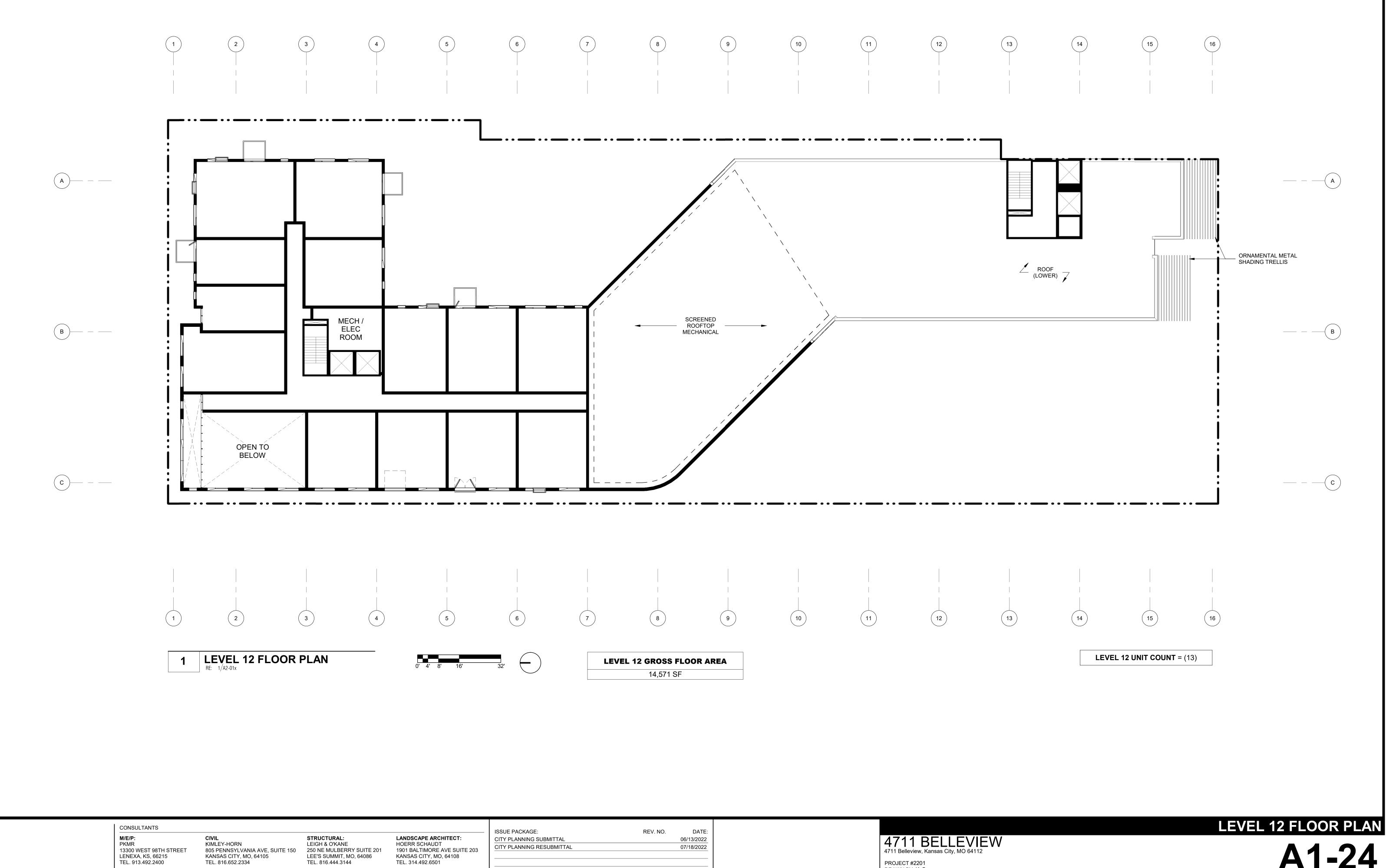


CITY PLANNING SUBMITTAL CITY PLANNING RESUBMITTAL 07/18/2022



v: 816.474.3838 f: 816.474.0836 www.eldo.us

ARCHITECTURAL CORPORATION



LENEXA, KS, 66215 TEL. 913.492.2400

TEL. 816.985.9669

TEL. 816.652.2334 CODE CONSULTANT: CODE CONSULTANT SERVICE 5050 MALCOLM LAKE ROAD EDGERTON, MO, 64444

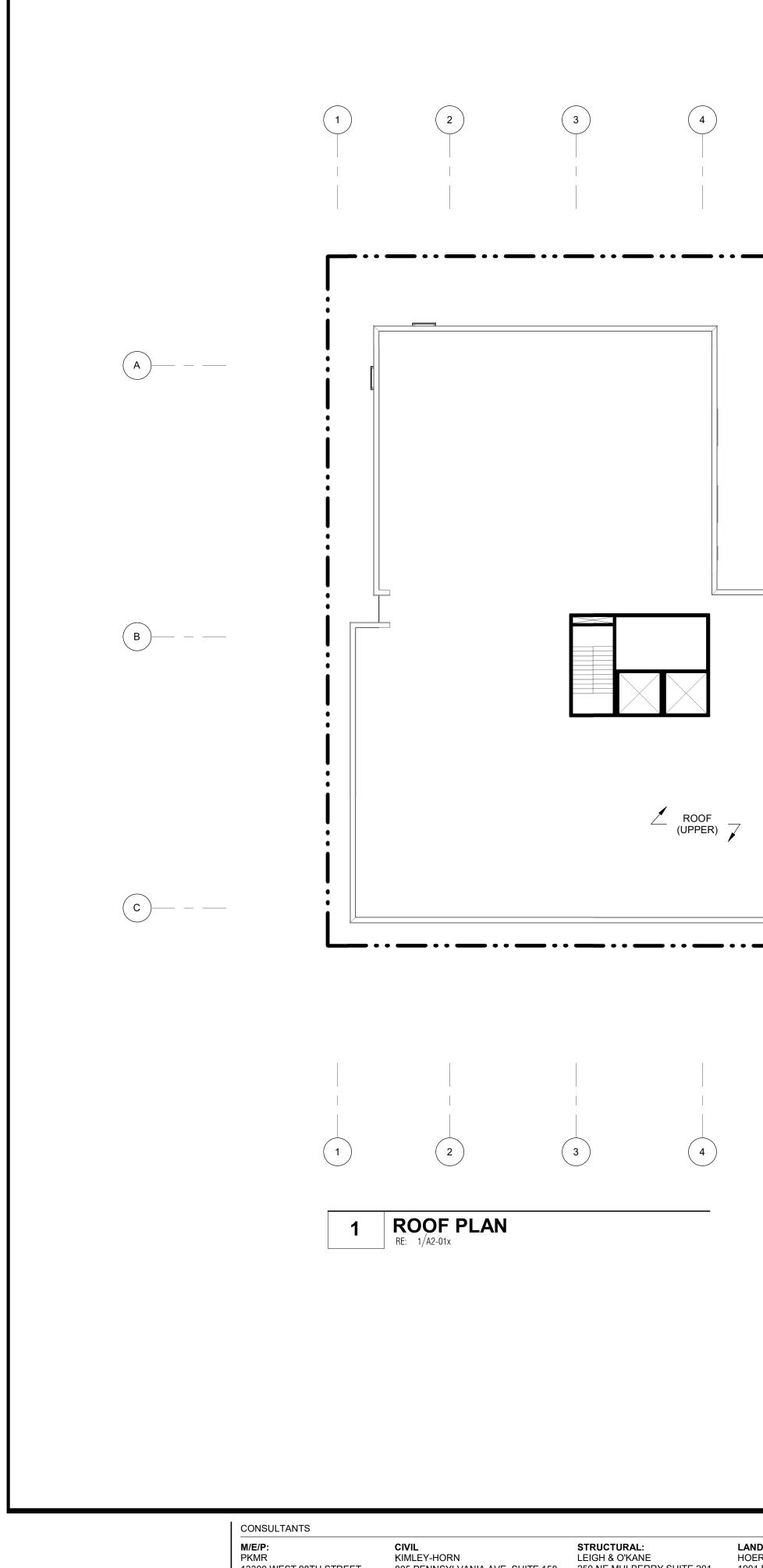
LEE'S SUMMIT, MO, 64086 TEL. 816.444.3144

KANSAS CITY, MO, 64108 TEL. 314.492.6501



v: 816.474.3838 f: 816.474.0836 www.eldo.us

ARCHITECTURAL CORPORATION



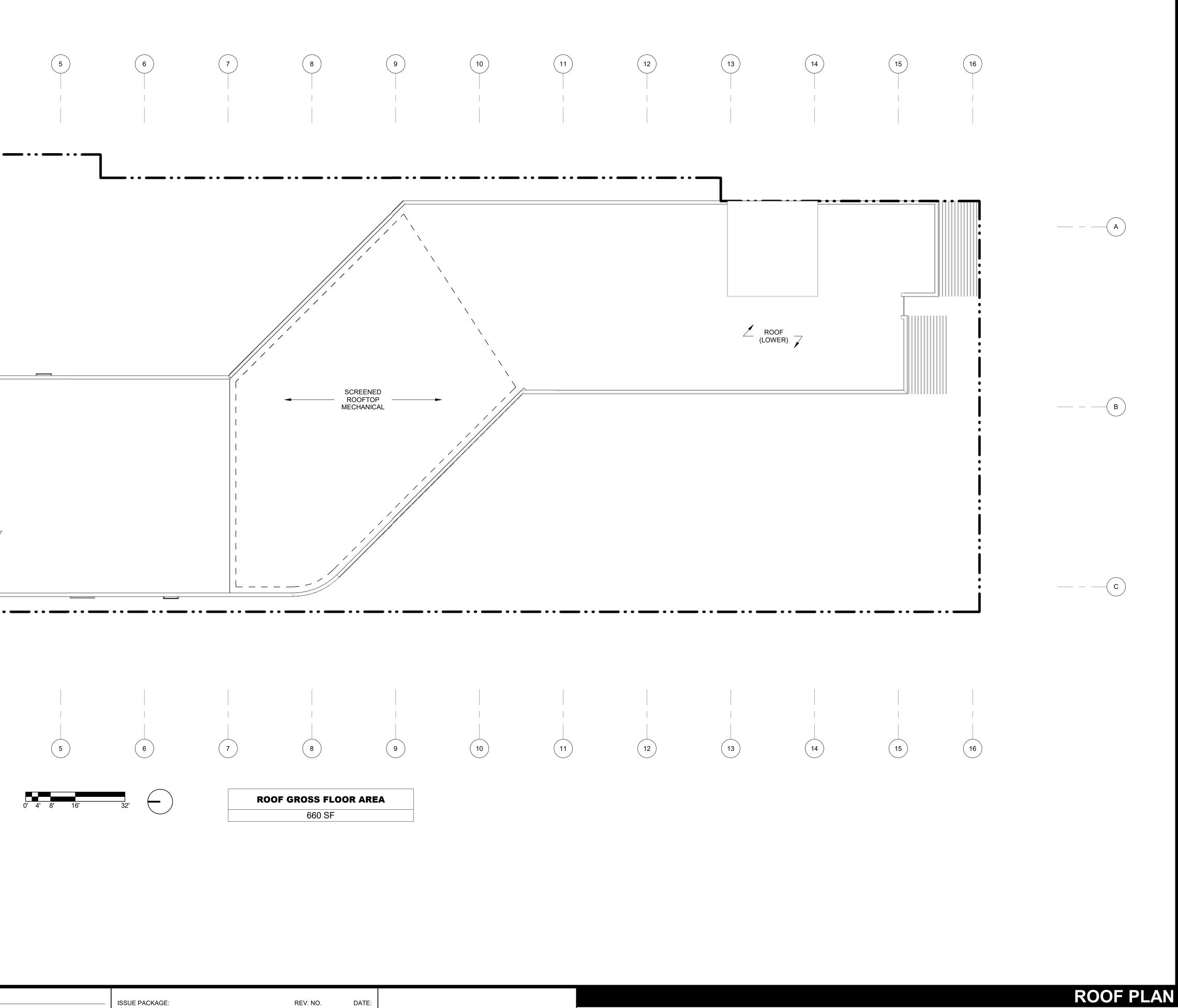
13300 WEST 98TH STREET LENEXA, KS, 66215 TEL. 913.492.2400

CODE CONSULTANT: CODE CONSULTANT SERVICE 5050 MALCOLM LAKE ROAD EDGERTON, MO, 64444 TEL. 816.985.9669

805 PENNSYLVANIA AVE, SUITE 150 KANSAS CITY, MO, 64105 TEL. 816.652.2334

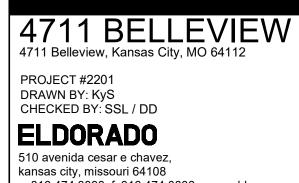
250 NE MULBERRY SUITE 201 LEE'S SUMMIT, MO, 64086 TEL. 816.444.3144

TEL. 314.492.6501






ISSUE PACKAGE: CITY PLANNING SUBMITTAL CITY PLANNING RESUBMITTAL REV. NO. DATE: 06/13/2022 07/18/2022





v: 816.474.3838 f: 816.474.0836 www.eldo.us

ARCHITECTURAL CORPORATION



CONSULTANTS M/E/P: PKMR

13300 WEST 98TH STREET LENEXA, KS, 66215 TEL. 913.492.2400

CODE CONSULTANT: CODE CONSULTANT SERVICE 5050 MALCOLM LAKE ROAD EDGERTON, MO, 64444 TEL. 816.985.9669

CIVIL KIMLEY-HORN 805 PENNSYLVANIA AVE, SUITE 150 KANSAS CITY, MO, 64105 TEL. 816.652.2334

STRUCTURAL: LEIGH & O'KANE 250 NE MULBERRY SUITE 201 LEE'S SUMMIT, MO, 64086 TEL. 816.444.3144

TEL. 314.492.6501





ISSUE PACKAGE: CITY PLANNING SUBMITTAL CITY PLANNING RESUBMITTAL

DATE: 06/13/2022 07/18/2022

REV. NO.



**BUILDING ELEVATIONS A2-01** 



ARCHITECTURAL CORPORATION


CONSULTANTS M/E/P: PKMR 13300 WEST 98TH STREET LENEXA, KS, 66215 TEL. 913.492.2400 CODE CONSULTANT: CODE CONSULTANT SERVICE 5050 MALCOLM LAKE ROAD EDGERTON, MO, 64444

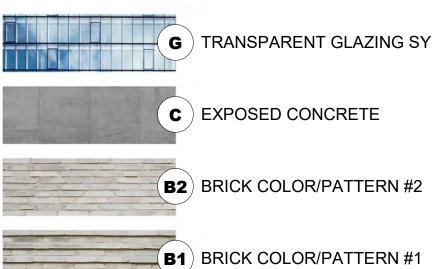
TEL. 816.985.9669

**CIVIL** KIMLEY-HORN 805 PENNSYLVANIA AVE, SUITE 150 KANSAS CITY, MO, 64105 TEL. 816.652.2334

STRUCTURAL: LEIGH & O'KANE 250 NE MULBERRY SUITE 201 LEE'S SUMMIT, MO, 64086 TEL. 816.444.3144

LANDSCAPE ARCHITECT: HOERR SCHAUDT 1901 BALTIMORE AVE SUITE 203 KANSAS CITY, MO, 64108 TEL. 314.492.6501

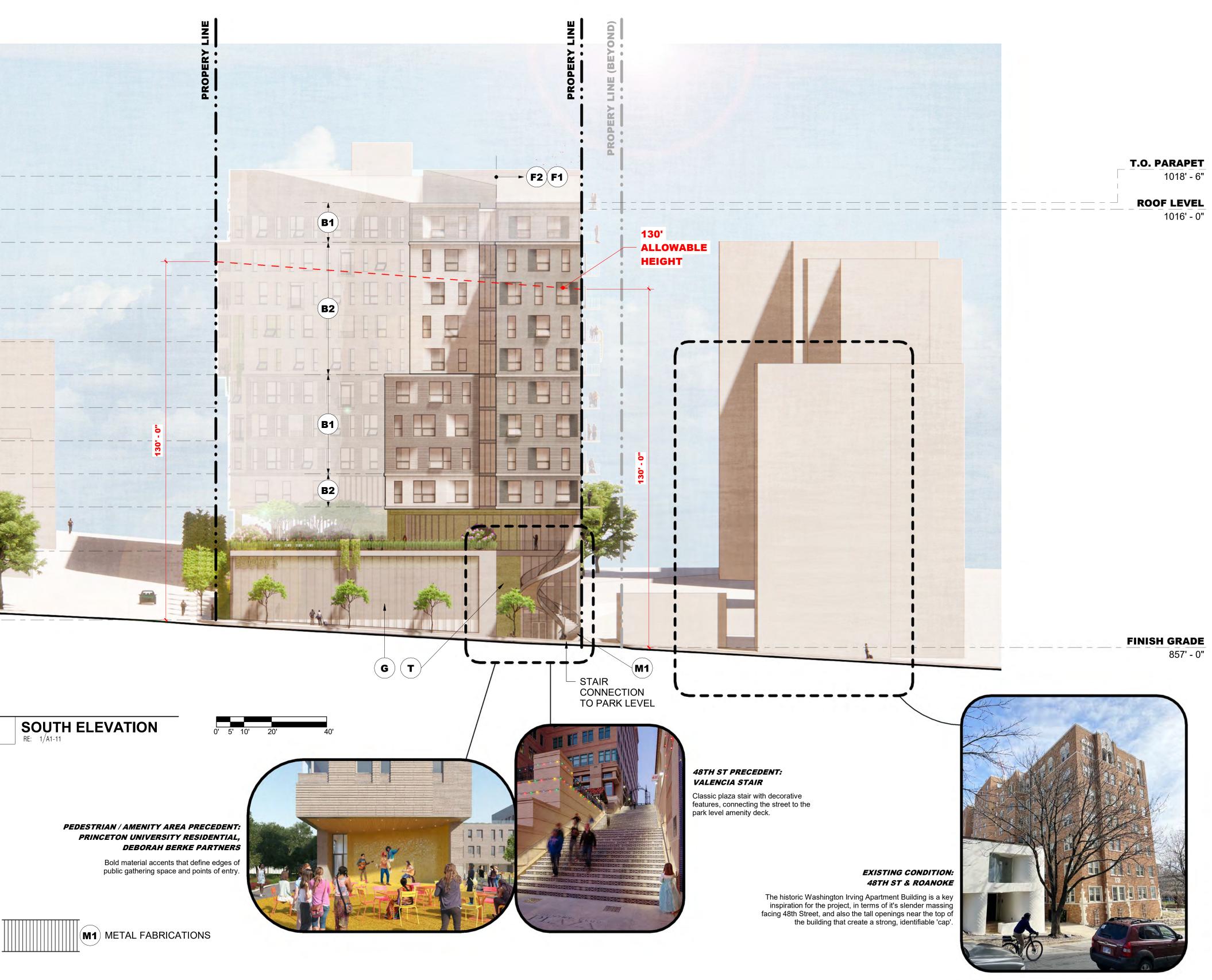




TRANSPARENT GLAZING SYSTEM

1

ROOF LEVEL			
1028' - 0"	<b>_</b>	 	 
	12' - 0"		
<b>LEVEL 12</b>	<b>\</b>	 	 
	12' - 0"		
	<b>\_</b>	 	 
1004' - 0"	12" - 0"		
	<b>_</b>	 	 
992' - 0"	12' - 0"		
980' - 0"	12: - 0"		
LEVEL 08	5		
968' - 0"	*		
LEVEL 07	12' - 0"		
<u> </u>	<b>*</b>	 	 
LEVEL 06	12' - 0"		
944' - 0"	<b>_</b>	 	 
	12' - 0"		
<b>LEVEL 05</b>	<b>\_</b>	 	 
	12 - 0"	Station	
920' - 0"	12' - 0"		-
LEVEL 03	— — — <del>-</del> —	 	 
908' - 0"	5		
	16' - 0"	AND DESCRIPTION OF	and the second se
	<b>\</b>	 -	 
892' - 0"		A REAL PROPERTY AND A REAL	1 A 10 2
	25: - 0"		the state of the s
	25		
FINISH GRADE			
867' - 0"	<b>*</b>	 	 

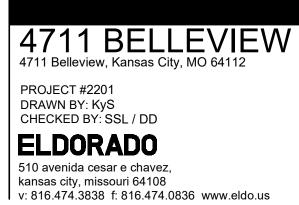




ISSUE PACKAGE: CITY PLANNING SUBMITTAL

CITY PLANNING RESUBMITTAL

REV. NO. DATE: 06/13/2022 07/18/2022



**BUILDING ELEVATIONS A2-02** 

ARCHITECTURAL CORPORATION



M/E/P: PKMR

13300 WEST 98TH STREET LENEXA, KS, 66215 TEL. 913.492.2400

CODE CONSULTANT: CODE CONSULTANT SERVICE 5050 MALCOLM LAKE ROAD EDGERTON, MO, 64444 TEL. 816.985.9669

**CIVIL** KIMLEY-HORN 805 PENNSYLVANIA AVE, SUITE 150 KANSAS CITY, MO, 64105 TEL. 816.652.2334

STRUCTURAL: LEIGH & O'KANE 250 NE MULBERRY SUITE 201 LEE'S SUMMIT, MO, 64086 TEL. 816.444.3144

TEL. 314.492.6501

RESIDENTIAL BALCONY PRECEDENT:





ISSUE PACKAGE: CITY PLANNING SUBMITTAL CITY PLANNING RESUBMITTAL


REV. NO.

DATE: 06/13/2022 07/18/2022









CONSULTANTS M/E/P: PKMR 13300 WEST 98TH STREET LENEXA, KS, 66215 TEL. 913.492.2400

CODE CONSULTANT: CODE CONSULTANT SERVICE 5050 MALCOLM LAKE ROAD EDGERTON, MO, 64444 TEL. 816.985.9669

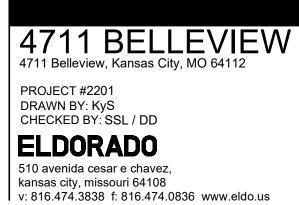
**CIVIL** KIMLEY-HORN 805 PENNSYLVANIA AVE, SUITE 150 KANSAS CITY, MO, 64105 TEL. 816.652.2334

STRUCTURAL: LEIGH & O'KANE 250 NE MULBERRY SUITE 201 LEE'S SUMMIT, MO, 64086 TEL. 816.444.3144

TEL. 314.492.6501



ISSUE PACKAGE: CITY PLANNING SUBMITTAL CITY PLANNING RESUBMITTAL REV. NO. DATE: 06/13/2022 07/18/2022



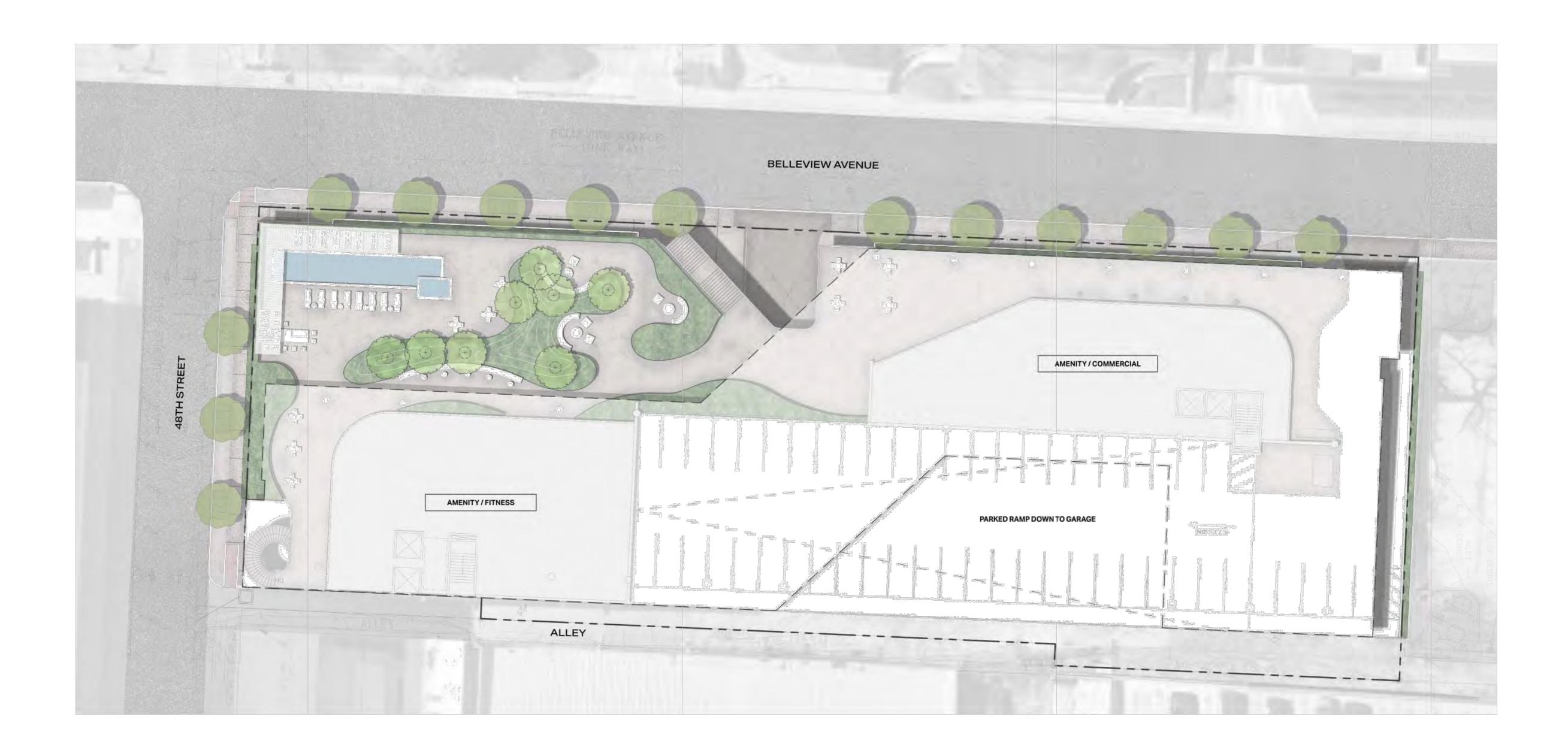
T.O. PARAPET
1030' - 6"
0 - - 
و 1028' - 0"
د المربق الم المربق المربق
о и
٥ 1004' - 0"
د المراجع ا مراجع المراجع الم
- 
<u>ه</u> 980' - 0"
"
5 - 5
ې 956' - 0"
<sup>™</sup> LEVEL 06
5 0
932' - 0"
<sup>≥</sup> LEVEL 04
5 - 5
908' <b>-</b> 0"
FINISH GRADE
893' - 6"
892' - 0"







ARCHITECTURAL CORPORATION



M/E/P: PKMR 13300 WEST 98TH STREET LENEXA, KS, 66215 TEL. 913.492.2400

CODE CONSULTANT CODE CONSULTANT SERVICE 5050 MALCOLM LAKE ROAD EDGERTON, MO, 64444 TEL. 816.985.9669

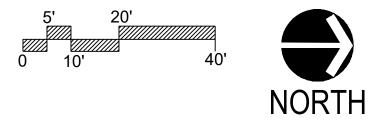
CIVILSTRUCTURAL:KIMLEY-HORNLEIGH & O'KANE805 PENNSYLVANIA AVE, SUITE 150250 NE MULBERRY SUITE 201KANSAS CITY, MO, 64105LEE'S SUMMIT, MO, 64086TEL. 816.652.2334TEL. 816.444.3144

ISSUE PACKAGE: CITY PLANNING SUBMITTAL REV. NO. DATE: 04/18/2022



PROJECT #2201 DRAWN BY:Author CHECKED Checker BY:

510 avenida cesar e chavez, kansas city, missouri 64108 v: 816.474.3838 f: 816.474.0836 www.eldo.us





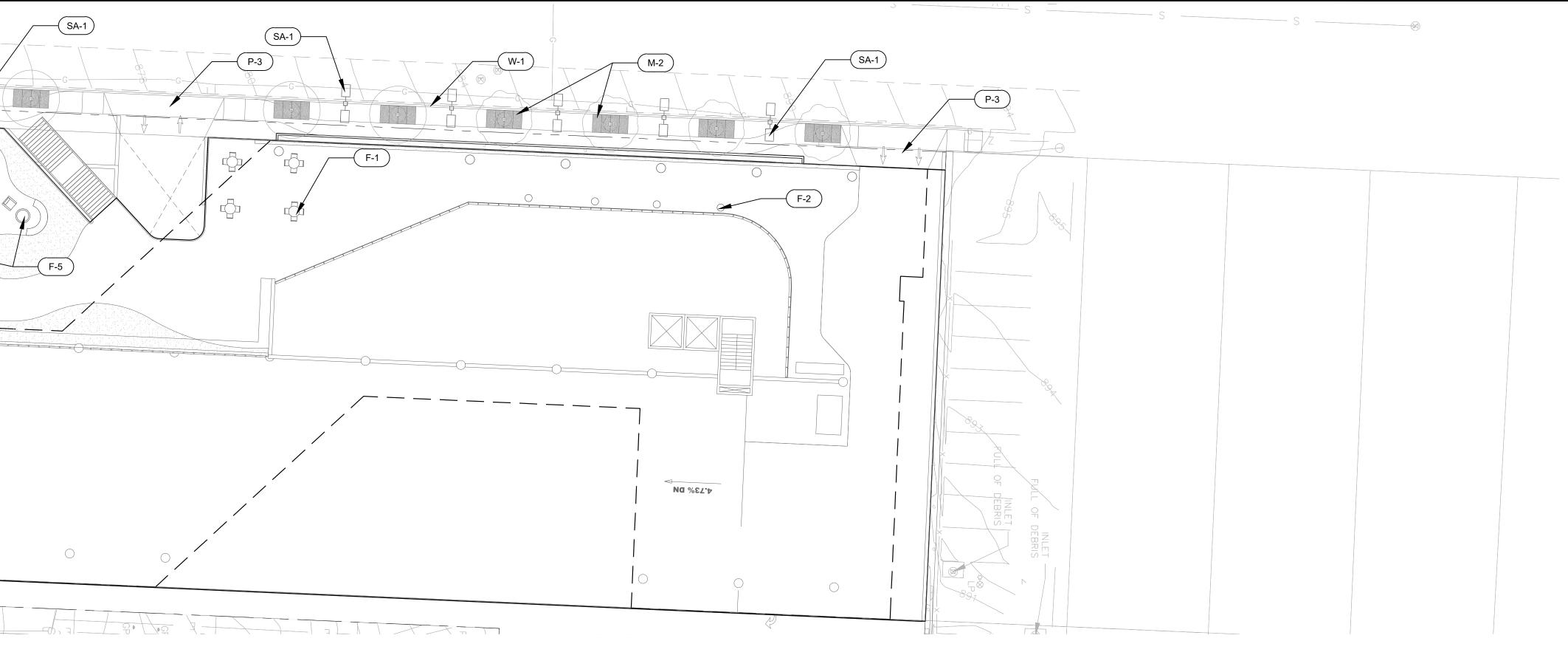
ARCHITECTURAL CORPORATION State LICENSE NO. ????

			M-2 P-1	SA-1	SA-1		G	
					P-3	W-1	M·	-2 SA-1
								P-3
	M-3		F-1					
ſ			—(M-1)	F-5		(F-1) ()	0	
						0	0	F-2
		F-3	$\frac{1}{2}  \bigcirc  \bigcirc  \bigcirc  \bigcirc  \bigcirc  \bigcirc  \bigcirc  \bigcirc  \bigcirc  $					
		TO TO T		F-5				
	(M-2) (SA-1)	F-4		P-2				
	867	(W-2)-						
	W-1							
8						/		
		— (F-1)						893
8								NI %22% DN
85.								
					$\circ$			
85			R					
		R						
1 ) $000000000000000000000000000000000000$	RALL MATERIALS PLAN		-					
1" = 20'			_					
MATER	RIALS SCHEDULE							
MATER PAVING	RIALS SCHEDULE	USE / AREA	DETAII	SIZE	COLOR / TYPE / FINISH	MANUFACTURER	МОСК ЦР	NOTES
MATER		USE / AREA STREETSCAPE	- DETAIL 	SIZE	COLOR / TYPE / FINISH RE: CIVIL	MANUFACTURER 	MOCK UP YES / NO	NOTES CONTRACTOR TO PROVIDE SPECIFICATION SUBMITTAL FOR APPROVAL PRIOR TO PROCLIPEMENT
MATER PAVING CODE	RIALS SCHEDULE							CONTRACTOR TO PROVIDE SPECIFICATION SUBMITTAL FOR APPROVAL PRIOR TO PROCUREMENT. CONTRACTOR TO PROVIDE SPECIFICATION SUBMITTAL FOR
T = 20' MATER PAVING CODE	NAME PEDESTRIAN CONCRETE	STREETSCAPE		TBD	RE: CIVIL		YES / NO	CONTRACTOR TO PROVIDE SPECIFICATION SUBMITTAL FOR APPROVAL PRIOR TO PROCUREMENT. CONTRACTOR TO PROVIDE SPECIFICATION SUBMITTAL FOR APPROVAL PRIOR TO PROCUREMENT. CONTRACTOR TO PROVIDE SPECIFICATION SUBMITTAL FOR
1 1" = 20' MATER PAVING CODE (P-1) (P-2) (P-3)	RIALS SCHEDULE         NAME         PEDESTRIAN CONCRETE         ROOF TERRACE PAVERS	STREETSCAPE ROOFTOP		TBD TBD	RE: CIVIL TBD		YES / NO YES / NO	CONTRACTOR TO PROVIDE SPECIFICATION SUBMITTAL FOR APPROVAL PRIOR TO PROCUREMENT. CONTRACTOR TO PROVIDE SPECIFICATION SUBMITTAL FOR APPROVAL PRIOR TO PROCUREMENT.
1" = 20'         MATEF         PAVING         CODE         P-1         P-2         P-3	RIALS SCHEDULE         NAME         PEDESTRIAN CONCRETE         ROOF TERRACE PAVERS         HEAVY DUTY CONCRETE	STREETSCAPE ROOFTOP		TBD TBD	RE: CIVIL TBD		YES / NO YES / NO	CONTRACTOR TO PROVIDE SPECIFICATION SUBMITTAL FOR APPROVAL PRIOR TO PROCUREMENT.         CONTRACTOR TO PROVIDE SPECIFICATION SUBMITTAL FOR APPROVAL PRIOR TO PROCUREMENT.         CONTRACTOR TO PROVIDE SPECIFICATION SUBMITTAL FOR APPROVAL PRIOR TO PROCUREMENT.         NOTES
1" = 20'         MATEF         PAVING         CODE         P-1         P-2         P-3         WALLS A	NAME   PEDESTRIAN CONCRETE   ROOF TERRACE PAVERS   HEAVY DUTY CONCRETE	STREETSCAPE ROOFTOP STREETSCAPE		TBD TBD TBD	RE: CIVIL TBD RE: CIVIL		YES / NO YES / NO YES / NO	CONTRACTOR TO PROVIDE SPECIFICATION SUBMITTAL FOR APPROVAL PRIOR TO PROCUREMENT.         CONTRACTOR TO PROVIDE SPECIFICATION SUBMITTAL FOR APPROVAL PRIOR TO PROCUREMENT.         CONTRACTOR TO PROVIDE SPECIFICATION SUBMITTAL FOR APPROVAL PRIOR TO PROCUREMENT.         NOTES         CONTRACTOR TO PROVIDE SPECIFICATION SUBMITTAL FOR APPROVAL PRIOR TO PROCUREMENT.
T = 20' MATEF PAVING CODE P-1 P-2 P-3 WALLS A CODE	NAME   PEDESTRIAN CONCRETE   ROOF TERRACE PAVERS   HEAVY DUTY CONCRETE   AND CURBS   NAME	STREETSCAPE ROOFTOP STREETSCAPE USE / AREA	DETAIL	TBD TBD TBD SIZE	RE: CIVIL TBD RE: CIVIL COLOR / TYPE / FINISH	MANUFACTURER	YES / NO YES / NO YES / NO MOCK UP	CONTRACTOR TO PROVIDE SPECIFICATION SUBMITTAL FOR         APPROVAL PRIOR TO PROCUREMENT.         CONTRACTOR TO PROVIDE SPECIFICATION SUBMITTAL FOR         APPROVAL PRIOR TO PROCUREMENT.         CONTRACTOR TO PROVIDE SPECIFICATION SUBMITTAL FOR         APPROVAL PRIOR TO PROVIDE SPECIFICATION SUBMITTAL FOR         APPROVAL PRIOR TO PROCUREMENT.         NOTES         CONTRACTOR TO PROVIDE SPECIFICATION SUBMITTAL FOR
I       1" = 20'         MATEF         PAVING         CODE         P-1         P-2         P-3         WALLS A         CODE         W-1	RIALS SCHEDULE   NAME   PEDESTRIAN CONCRETE   ROOF TERRACE PAVERS   HEAVY DUTY CONCRETE   HEAVY DUTY CONCRETE   NAME   (URB AND GUTTER   ROOFTOP PLANT CURB	STREETSCAPE ROOFTOP STREETSCAPE USE / AREA STREETSCAPE	DETAIL	TBD TBD TBD SIZE TBD	RE: CIVIL TBD RE: CIVIL COLOR / TYPE / FINISH RE: CIVIL	MANUFACTURER	YES / NO YES / NO YES / NO MOCK UP YES / NO	CONTRACTOR TO PROVIDE SPECIFICATION SUBMITTAL FOR APPROVAL PRIOR TO PROCUREMENT.         CONTRACTOR TO PROVIDE SPECIFICATION SUBMITTAL FOR APPROVAL PRIOR TO PROCUREMENT.         CONTRACTOR TO PROVIDE SPECIFICATION SUBMITTAL FOR APPROVAL PRIOR TO PROCUREMENT.         NOTES         CONTRACTOR TO PROVIDE SPECIFICATION SUBMITTAL FOR APPROVAL PRIOR TO PROCUREMENT.         CONTRACTOR TO PROVIDE SPECIFICATION SUBMITTAL FOR APPROVAL PRIOR TO PROVIDE SPECIFICATION SUBMITTAL FOR APPROVAL PRIOR TO PROCUREMENT.         CONTRACTOR TO PROVIDE SPECIFICATION SUBMITTAL FOR         CONTRACTOR TO PROVIDE SPECIFICATION SUBMITTAL FOR
1" = 20'         MATEF         PAVING         CODE         P-1         P-2         P-3         WALLS A         CODE         W-1         W-2	RIALS SCHEDULE   NAME   PEDESTRIAN CONCRETE   ROOF TERRACE PAVERS   HEAVY DUTY CONCRETE   HEAVY DUTY CONCRETE   NAME   (URB AND GUTTER   ROOFTOP PLANT CURB	STREETSCAPE ROOFTOP STREETSCAPE USE / AREA STREETSCAPE	DETAIL	TBD TBD TBD SIZE TBD	RE: CIVIL TBD RE: CIVIL COLOR / TYPE / FINISH RE: CIVIL	MANUFACTURER	YES / NO YES / NO YES / NO MOCK UP YES / NO	CONTRACTOR TO PROVIDE SPECIFICATION SUBMITTAL FOR APPROVAL PRIOR TO PROCUREMENT.         CONTRACTOR TO PROVIDE SPECIFICATION SUBMITTAL FOR APPROVAL PRIOR TO PROCUREMENT.         CONTRACTOR TO PROVIDE SPECIFICATION SUBMITTAL FOR APPROVAL PRIOR TO PROCUREMENT.         NOTES         CONTRACTOR TO PROVIDE SPECIFICATION SUBMITTAL FOR APPROVAL PRIOR TO PROCUREMENT.         CONTRACTOR TO PROVIDE SPECIFICATION SUBMITTAL FOR APPROVAL PRIOR TO PROCUREMENT.         CONTRACTOR TO PROVIDE SPECIFICATION SUBMITTAL FOR APPROVAL PRIOR TO PROCUREMENT.         CONTRACTOR TO PROVIDE SPECIFICATION SUBMITTAL FOR APPROVAL PRIOR TO PROCUREMENT.         NOTES         NOTES
MATER PAVING CODE P-1 P-2 P-3 WALLS A CODE W-1 W-2 SITE AMI	RIALS SCHEDULE   NAME   PEDESTRIAN CONCRETE   ROOF TERRACE PAVERS   HEAVY DUTY CONCRETE   NAME   CURB AND GUTTER   ROOFTOP PLANT CURB   ENITIES	STREETSCAPE ROOFTOP STREETSCAPE USE / AREA STREETSCAPE ROOFTOP	     DETAIL   	TBD TBD TBD SIZE TBD TBD TBD	RE: CIVIL TBD RE: CIVIL COLOR / TYPE / FINISH RE: CIVIL TBD	MANUFACTURER	YES / NO YES / NO YES / NO MOCK UP YES / NO YES / NO	CONTRACTOR TO PROVIDE SPECIFICATION SUBMITTAL FOR APPROVAL PRIOR TO PROCUREMENT.         CONTRACTOR TO PROVIDE SPECIFICATION SUBMITTAL FOR APPROVAL PRIOR TO PROCUREMENT.         CONTRACTOR TO PROVIDE SPECIFICATION SUBMITTAL FOR APPROVAL PRIOR TO PROCUREMENT.         NOTES         CONTRACTOR TO PROVIDE SPECIFICATION SUBMITTAL FOR APPROVAL PRIOR TO PROCUREMENT.         CONTRACTOR TO PROVIDE SPECIFICATION SUBMITTAL FOR APPROVAL PRIOR TO PROCUREMENT.         CONTRACTOR TO PROVIDE SPECIFICATION SUBMITTAL FOR APPROVAL PRIOR TO PROCUREMENT.         CONTRACTOR TO PROVIDE SPECIFICATION SUBMITTAL FOR APPROVAL PRIOR TO PROCUREMENT.
MATEF PAVING CODE P-1 P-2 P-3 WALLS A CODE W-1 W-2 SITE AMI CODE	NAME   PEDESTRIAN CONCRETE   ROOF TERRACE PAVERS   HEAVY DUTY CONCRETE   NAME   CURB AND GUTTER   ROOFTOP PLANT CURB   ENITIES   NAME   STREET LIGHT	STREETSCAPE         ROOFTOP         STREETSCAPE         USE / AREA         STREETSCAPE         ROOFTOP         USE / AREA         USE / AREA		TBD TBD TBD SIZE TBD TBD TBD	RE: CIVIL TBD RE: CIVIL COLOR / TYPE / FINISH RE: CIVIL TBD COLOR / TYPE / FINISH	   MANUFACTURER    MANUFACTURER	YES / NO YES / NO YES / NO MOCK UP YES / NO YES / NO	CONTRACTOR TO PROVIDE SPECIFICATION SUBMITTAL FOR APPROVAL PRIOR TO PROCUREMENT.         CONTRACTOR TO PROVIDE SPECIFICATION SUBMITTAL FOR APPROVAL PRIOR TO PROCUREMENT.         CONTRACTOR TO PROVIDE SPECIFICATION SUBMITTAL FOR APPROVAL PRIOR TO PROCUREMENT.         NOTES         CONTRACTOR TO PROVIDE SPECIFICATION SUBMITTAL FOR APPROVAL PRIOR TO PROCUREMENT.         CONTRACTOR TO PROVIDE SPECIFICATION SUBMITTAL FOR APPROVAL PRIOR TO PROCUREMENT.         CONTRACTOR TO PROVIDE SPECIFICATION SUBMITTAL FOR APPROVAL PRIOR TO PROCUREMENT.         CONTRACTOR TO PROVIDE SPECIFICATION SUBMITTAL FOR APPROVAL PRIOR TO PROCUREMENT.         NOTES         NOTES         CONTRACTOR TO PROVIDE SPECIFICATION SUBMITTAL FOR
I" = 20'         MATEF         PAVING         CODE         P-1         P-2         P-3         WALLS A         CODE         W-1         W-2         SITE AMI         CODE         SA-1	NAME   PEDESTRIAN CONCRETE   ROOF TERRACE PAVERS   HEAVY DUTY CONCRETE   NAME   CURB AND GUTTER   ROOFTOP PLANT CURB   ENITIES   NAME   STREET LIGHT	STREETSCAPE         ROOFTOP         STREETSCAPE         USE / AREA         STREETSCAPE         ROOFTOP         USE / AREA         USE / AREA		TBD TBD TBD SIZE TBD TBD TBD	RE: CIVIL TBD RE: CIVIL COLOR / TYPE / FINISH RE: CIVIL TBD COLOR / TYPE / FINISH	   MANUFACTURER    MANUFACTURER	YES / NO YES / NO YES / NO MOCK UP YES / NO YES / NO	CONTRACTOR TO PROVIDE SPECIFICATION SUBMITTAL FOR APPROVAL PRIOR TO PROCUREMENT.         CONTRACTOR TO PROVIDE SPECIFICATION SUBMITTAL FOR APPROVAL PRIOR TO PROCUREMENT.         CONTRACTOR TO PROVIDE SPECIFICATION SUBMITTAL FOR APPROVAL PRIOR TO PROCUREMENT.         NOTES         CONTRACTOR TO PROVIDE SPECIFICATION SUBMITTAL FOR APPROVAL PRIOR TO PROCUREMENT.         CONTRACTOR TO PROVIDE SPECIFICATION SUBMITTAL FOR APPROVAL PRIOR TO PROCUREMENT.         CONTRACTOR TO PROVIDE SPECIFICATION SUBMITTAL FOR APPROVAL PRIOR TO PROCUREMENT.         CONTRACTOR TO PROVIDE SPECIFICATION SUBMITTAL FOR APPROVAL PRIOR TO PROCUREMENT.         NOTES         NOTES         CONTRACTOR TO PROVIDE SPECIFICATION SUBMITTAL FOR
MATEF PAVING CODE P-1 P-2 P-2 P-3 WALLS A CODE W-1 W-1 W-2 SITE AMI CODE W-1 EURNISH	RIALS SCHEDULE   NAME   PEDESTRIAN CONCRETE   ROOF TERRACE PAVERS   HEAVY DUTY CONCRETE   NAME   CURB AND GUTTER   ROOFTOP PLANT CURB   ENITIES   NAME   STREET LIGHT   INGS	STREETSCAPE         ROOFTOP         STREETSCAPE         USE / AREA         STREETSCAPE         ROOFTOP         USE / AREA         STREETSCAPE         STREETSCAPE         STREETSCAPE         STREETSCAPE	   DETAIL     DETAIL   	TBD TBD TBD SIZE TBD TBD SIZE SIZE TBD	RE: CIVIL TBD RE: CIVIL COLOR / TYPE / FINISH RE: CIVIL TBD COLOR / TYPE / FINISH TBD	  MANUFACTURER    MANUFACTURER 	YES / NO YES / NO YES / NO MOCK UP YES / NO YES / NO YES / NO	CONTRACTOR TO PROVIDE SPECIFICATION SUBMITTAL FOR         APPROVAL PRIOR TO PROCUREMENT.         CONTRACTOR TO PROVIDE SPECIFICATION SUBMITTAL FOR         APPROVAL PRIOR TO PROCUREMENT.
MATEF PAVING CODE P-1 P-2 P-3 WALLS A CODE W-1 W-2 SITE AMI CODE SA-1 FURNISH CODE	RIALS SCHEDULE   NAME   PEDESTRIAN CONCRETE   ROOF TERRACE PAVERS   HEAVY DUTY CONCRETE   NAME   CURB AND GUTTER   ROOFTOP PLANT CURB   ENITIES   NAME   STREET LIGHT   INAME   NAME	STREETSCAPE         ROOFTOP         STREETSCAPE         USE / AREA         STREETSCAPE         ROOFTOP         USE / AREA         STREETSCAPE         USE / AREA	I	TBD TBD TBD SIZE TBD TBD SIZE TBD	RE: CIVIL TBD RE: CIVIL COLOR / TYPE / FINISH RE: CIVIL TBD COLOR / TYPE / FINISH COLOR / TYPE / FINISH	   MANUFACTURER   MANUFACTURER  MANUFACTURER	YES / NO YES / NO YES / NO MOCK UP YES / NO YES / NO YES / NO YES / NO	CONTRACTOR TO PROVIDE SPECIFICATION SUBMITTAL FOR APPROVAL PRIOR TO PROCUREMENT.         CONTRACTOR TO PROVIDE SPECIFICATION SUBMITTAL FOR APPROVAL PRIOR TO PROCUREMENT.         CONTRACTOR TO PROVIDE SPECIFICATION SUBMITTAL FOR APPROVAL PRIOR TO PROCUREMENT.         NOTES         CONTRACTOR TO PROVIDE SPECIFICATION SUBMITTAL FOR APPROVAL PRIOR TO PROCUREMENT.         CONTRACTOR TO PROVIDE SPECIFICATION SUBMITTAL FOR APPROVAL PRIOR TO PROCUREMENT.         CONTRACTOR TO PROVIDE SPECIFICATION SUBMITTAL FOR APPROVAL PRIOR TO PROCUREMENT.         NOTES         CONTRACTOR TO PROVIDE SPECIFICATION SUBMITTAL FOR APPROVAL PRIOR TO PROCUREMENT.         NOTES         NOTES         NOTES         CONTRACTOR TO PROVIDE SPECIFICATION SUBMITTAL FOR APPROVAL PRIOR TO PROCUREMENT.         NOTES         CONTRACTOR TO PROVIDE SPECIFICATION SUBMITTAL FOR APPROVAL PRIOR TO PROCUREMENT.
I       I	RIALS SCHEDULE   NAME   PEDESTRIAN CONCRETE   ROOF TERRACE PAVERS   HEAVY DUTY CONCRETE   NAME   CURB AND GUTTER   ROOFTOP PLANT CURB   ENITIES   NAME   STREET LIGHT   INAME   NAME   NAME   NAME   TABLES AND CHAIRS	STREETSCAPE         ROOFTOP         STREETSCAPE         USE / AREA         STREETSCAPE         ROOFTOP         USE / AREA         STREETSCAPE         USE / AREA         USE / AREA         USE / AREA         STREETSCAPE         USE / AREA         STREETSCAPE	( ( DETAIL ( ( DETAIL ( DETAIL ( DETAIL ( DETAIL ( ( DETAIL ( ( DETAIL ( ( DETAIL ( ( DETAIL ()))))))))))))))))))))))))))))))))))	TBD TBD TBD SIZE TBD TBD SIZE TBD SIZE TBD	RE: CIVIL TBD RE: CIVIL COLOR / TYPE / FINISH RE: CIVIL TBD COLOR / TYPE / FINISH TBD	MANUFACTURER MANUFACTURER MANUFACTURER MANUFACTURER	YES / NO YES / NO YES / NO MOCK UP YES / NO YES / NO YES / NO YES / NO	CONTRACTOR TO PROVIDE SPECIFICATION SUBMITTAL FOR         APPROVAL PRIOR TO PROCUREMENT.         CONTRACTOR TO PROVIDE SPECIFICATION SUBMITTAL FOR         APPROVAL PRIOR TO PROCUREMENT.         CONTRACTOR TO PROVIDE SPECIFICATION SUBMITTAL FOR         APPROVAL PRIOR TO PROCUREMENT.         CONTRACTOR TO PROVIDE SPECIFICATION SUBMITTAL FOR         APPROVAL PRIOR TO PROCUREMENT.         ONTES         CONTRACTOR TO PROVIDE SPECIFICATION SUBMITTAL FOR         APPROVAL PRIOR TO PROCUREMENT.
I       I	RIALS SCHEDULE   NAME   PEDESTRIAN CONCRETE   ROOF TERRACE PAVERS   HEAVY DUTY CONCRETE   NAME   CURB AND GUTTER   ROOFTOP PLANT CURB   ENITIES   NAME   STREET LIGHT   INAME   NAME   NAME   PLANT COTAINER	STREETSCAPE         ROOFTOP         STREETSCAPE         USE / AREA         STREETSCAPE         ROOFTOP         USE / AREA         STREETSCAPE         USE / AREA         USE / AREA         STREETSCAPE         USE / AREA         STREETSCAPE         ROOFTOP         ROOFTOP         ROOFTOP         STREETSCAPE	( ( DETAIL ( ( DETAIL ( DETAIL ( DETAIL ( ( DETAIL ( ( )	TBD TBD TBD SIZE TBD TBD SIZE TBD SIZE TBD SIZE TBD	RE: CIVIL TBD RE: CIVIL COLOR / TYPE / FINISH RE: CIVIL TBD COLOR / TYPE / FINISH TBD COLOR / TYPE / FINISH TBD	   MANUFACTURER   MANUFACTURER  MANUFACTURER  	YES / NO YES / NO YES / NO MOCK UP YES / NO YES / NO YES / NO MOCK UP YES / NO	CONTRACTOR TO PROVIDE SPECIFICATION SUBMITTAL FOR APPROVAL PRIOR TO PROCUREMENT.         CONTRACTOR TO PROVIDE SPECIFICATION SUBMITTAL FOR APPROVAL PRIOR TO PROCUREMENT.         CONTRACTOR TO PROVIDE SPECIFICATION SUBMITTAL FOR APPROVAL PRIOR TO PROCUREMENT.         NOTES         CONTRACTOR TO PROVIDE SPECIFICATION SUBMITTAL FOR APPROVAL PRIOR TO PROCUREMENT.         CONTRACTOR TO PROVIDE SPECIFICATION SUBMITTAL FOR APPROVAL PRIOR TO PROCUREMENT.         CONTRACTOR TO PROVIDE SPECIFICATION SUBMITTAL FOR APPROVAL PRIOR TO PROCUREMENT.         NOTES         CONTRACTOR TO PROVIDE SPECIFICATION SUBMITTAL FOR APPROVAL PRIOR TO PROCUREMENT.         NOTES         CONTRACTOR TO PROVIDE SPECIFICATION SUBMITTAL FOR APPROVAL PRIOR TO PROCUREMENT.         NOTES         CONTRACTOR TO PROVIDE SPECIFICATION SUBMITTAL FOR APPROVAL PRIOR TO PROCUREMENT.         CONTRACTOR TO PROVIDE SPECIFICATION SUBMITTAL FOR APPROVAL PRIOR TO PROCUREMENT.         CONTRACTOR TO PROVIDE SPECIFICATION SUBMITTAL FOR APPROVAL PRIOR TO PROCUREMENT.         CONTRACTOR TO PROVIDE SPECIFICATION SUBMITTAL FOR APPROVAL PRIOR TO PROCUREMENT.         CONTRACTOR TO PROVIDE SPECIFICATION SUBMITTAL FOR APPROVAL PRIOR TO PROCUREMENT.
1       1" = 20'         MATEF         PAVING         CODE         (P-1)         (P-2)         (P-3)         WALLS A         CODE         (W-1)         (W-2)         SITE AMI         CODE         (SA-1)         FURNISH         CODE         (F-1)         (F-2)         (F-3)	RIALS SCHEDULE   NAME   PEDESTRIAN CONCRETE   ROOF TERRACE PAVERS   HEAVY DUTY CONCRETE   NAME   CURB AND GUTTER   ROOFTOP PLANT CURB   ENITIES   NAME   STREET LIGHT   INAME   STREET LIGHT   INAME   PLANT COTAINER   POOL LOUNGE CHAIR & TABLE	STREETSCAPE         ROOFTOP         STREETSCAPE         USE / AREA         STREETSCAPE         ROOFTOP         USE / AREA         STREETSCAPE         USE / AREA         USE / AREA         USE / AREA         STREETSCAPE         USE / AREA         STREETSCAPE         ROOFTOP         ROOFTOP         ROOFTOP         ROOFTOP         ROOFTOP         ROOFTOP	( ( DETAIL ( ( DETAIL ( ( DETAIL ( ( DETAIL ()))))))))))))))))))))))))))))))))))	TBD TBD TBD TBD SIZE TBD SIZE SIZE TBD SIZE TBD SIZE TBD TBD TBD TBD TBD TBD TBD TBD	RE: CIVIL TBD RE: CIVIL COLOR / TYPE / FINISH RE: CIVIL TBD COLOR / TYPE / FINISH TBD COLOR / TYPE / FINISH TBD TBD	    MANUFACTURER   MANUFACTURER   MANUFACTURER  	YES / NO YES / NO	CONTRACTOR TO PROVIDE SPECIFICATION SUBMITTAL FOR APPROVAL PRIOR TO PROCUREMENT.         CONTRACTOR TO PROVIDE SPECIFICATION SUBMITTAL FOR APPROVAL PRIOR TO PROVIDE SPECIFICATION SUBMITTAL FOR APPROVAL PRIOR TO PROVIDE SPECIFICATION SUBMITTAL FOR APPROVAL PRIOR TO PROCUREMENT.         NOTES         CONTRACTOR TO PROVIDE SPECIFICATION SUBMITTAL FOR APPROVAL PRIOR TO PROCUREMENT.         CONTRACTOR TO PROVIDE SPECIFICATION SUBMITTAL FOR APPROVAL PRIOR TO PROCUREMENT.         CONTRACTOR TO PROVIDE SPECIFICATION SUBMITTAL FOR APPROVAL PRIOR TO PROCUREMENT.         NOTES         CONTRACTOR TO PROVIDE SPECIFICATION SUBMITTAL FOR APPROVAL PRIOR TO PROCUREMENT.         NOTES         CONTRACTOR TO PROVIDE SPECIFICATION SUBMITTAL FOR APPROVAL PRIOR TO PROCUREMENT.         CONTRACTOR TO PROVIDE SPECIFICATION SUBMITTAL FOR APPROVAL PRIOR TO PROCUREMENT.         CONTRACTOR TO PROVIDE SPECIFICATION SUBMITTAL FOR APPROVAL PRIOR TO PROCUREMENT.         CONTRACTOR TO PROVIDE SPECIFICATION SUBMITTAL FOR APPROVAL PRIOR TO PROCUREMENT.         CONTRACTOR TO PROVIDE SPECIFICATION SUBMITTAL FOR APPROVAL PRIOR TO PROCUREMENT.         CONTRACTOR TO PROVIDE SPECIFICATION SUBMITTAL FOR APPROVAL PRIOR TO PROCUREMENT.         CONTRACTOR TO PROVIDE SPECIFICATION SUBMITTAL FOR APPROVAL PRIOR TO PROCUREMENT.         CONTRACTOR TO PROVIDE SPECIFICATION SUBMITTAL FOR APPROVAL PRIOR TO PROVIDE SPECIFICATION SUBMITTAL FOR
I       1" = 20'         MATEF         PAVING         CODE         P-1         P-2         P-3         WALLS A         CODE         W-1         W-2         SITE AMI         CODE         SA-1         FURNISH         CODE         SA-1         FURNISH         CODE         F-1         F-2         F-3         F-4	NAME   PEDESTRIAN CONCRETE   ROOF TERRACE PAVERS   HEAVY DUTY CONCRETE   NAME   CURB AND GUTTER   ROOFTOP PLANT CURB   ENITIES   NAME   STREET LIGHT   INAME   STREET LIGHT   INAME   PLANT COTAINER   POOL LOUNGE CHAIR & TABLE   BBQ HIGH TOP TABLE & GRILL   FIRE PIT AND CHAIRS	STREETSCAPE ROOFTOP STREETSCAPE USE / AREA STREETSCAPE ROOFTOP USE / AREA STREETSCAPE USE / AREA STREETSCAPE USE / AREA ROOFTOP ROOFTOP ROOFTOP	( ( DETAIL ( DETAIL ( DETAIL ( DETAIL ( )	TBD         TBD         TBD         SIZE         TBD         TBD         SIZE         TBD         SIZE         TBD         SIZE         TBD         <	RE: CIVIL TBD RE: CIVIL COLOR / TYPE / FINISH RE: CIVIL TBD COLOR / TYPE / FINISH TBD COLOR / TYPE / FINISH TBD TBD		YES / NO YES / NO	CONTRACTOR TO PROVIDE SPECIFICATION SUBMITTAL FOR APPROVAL PRIOR TO PROCUREMENT.         CONTRACTOR TO PROVIDE SPECIFICATION SUBMITTAL FOR APPROVAL PRIOR TO PROVIDE SPECIFICATION SUBMITTAL FOR APPROVAL PRIOR TO PROVIDE SPECIFICATION SUBMITTAL FOR APPROVAL PRIOR TO PROCUREMENT.         NOTES         CONTRACTOR TO PROVIDE SPECIFICATION SUBMITTAL FOR APPROVAL PRIOR TO PROCUREMENT.         CONTRACTOR TO PROVIDE SPECIFICATION SUBMITTAL FOR APPROVAL PRIOR TO PROCUREMENT.         CONTRACTOR TO PROVIDE SPECIFICATION SUBMITTAL FOR APPROVAL PRIOR TO PROCUREMENT.         NOTES         CONTRACTOR TO PROVIDE SPECIFICATION SUBMITTAL FOR APPROVAL PRIOR TO PROCUREMENT.         NOTES         CONTRACTOR TO PROVIDE SPECIFICATION SUBMITTAL FOR APPROVAL PRIOR TO PROCUREMENT.         CONTRACTOR TO PROVIDE SPECIFICATION SUBMITTAL FOR APPROVAL PRIOR TO PROCUREMENT.         CONTRACTOR TO PROVIDE SPECIFICATION SUBMITTAL FOR APPROVAL PRIOR TO PROCUREMENT.         CONTRACTOR TO PROVIDE SPECIFICATION SUBMITTAL FOR APPROVAL PRIOR TO PROCUREMENT.         CONTRACTOR TO PROVIDE SPECIFICATION SUBMITTAL FOR APPROVAL PRIOR TO PROCUREMENT.         CONTRACTOR TO PROVIDE SPECIFICATION SUBMITTAL FOR APPROVAL PRIOR TO PROCUREMENT.         CONTRACTOR TO PROVIDE SPECIFICATION SUBMITTAL FOR APPROVAL PRIOR TO PROVIDE SPECIFI
I       1" = 20'         MATEF         PAVING         CODE         P-1         P-2         P-3         WALLS         CODE         W-1         W-2         SITE AMI         CODE         W-1         W-2         SITE AMI         CODE         SA-1         FURNISH         CODE         SA-1         F-1         F-2         F-3         F-4         F-5	NAME   PEDESTRIAN CONCRETE   ROOF TERRACE PAVERS   HEAVY DUTY CONCRETE   NAME   CURB AND GUTTER   ROOFTOP PLANT CURB   ENITIES   NAME   STREET LIGHT   INAME   STREET LIGHT   INAME   PLANT COTAINER   POOL LOUNGE CHAIR & TABLE   BBQ HIGH TOP TABLE & GRILL   FIRE PIT AND CHAIRS	STREETSCAPE ROOFTOP STREETSCAPE USE / AREA STREETSCAPE ROOFTOP USE / AREA STREETSCAPE USE / AREA STREETSCAPE USE / AREA ROOFTOP ROOFTOP ROOFTOP	( ( DETAIL ( DETAIL ( DETAIL ( DETAIL ( )	TBD         TBD         TBD         SIZE         TBD         TBD         SIZE         TBD         SIZE         TBD         SIZE         TBD         <	RE: CIVIL TBD RE: CIVIL COLOR / TYPE / FINISH RE: CIVIL TBD COLOR / TYPE / FINISH TBD COLOR / TYPE / FINISH TBD TBD		YES / NO YES / NO	CONTRACTOR TO PROVIDE SPECIFICATION SUBMITTAL FOR APPROVAL PRIOR TO PROCUREMENT.         CONTRACTOR TO PROVIDE SPECIFICATION SUBMITTAL FOR APPROVAL PRIOR TO PROVIDE SPECIFICATION SUBMITTAL FOR APPROVAL PRIOR TO PROVIDE SPECIFICATION SUBMITTAL FOR APPROVAL PRIOR TO PROCUREMENT.         NOTES         CONTRACTOR TO PROVIDE SPECIFICATION SUBMITTAL FOR APPROVAL PRIOR TO PROCUREMENT.         CONTRACTOR TO PROVIDE SPECIFICATION SUBMITTAL FOR APPROVAL PRIOR TO PROCUREMENT.         CONTRACTOR TO PROVIDE SPECIFICATION SUBMITTAL FOR APPROVAL PRIOR TO PROCUREMENT.         NOTES         CONTRACTOR TO PROVIDE SPECIFICATION SUBMITTAL FOR APPROVAL PRIOR TO PROCUREMENT.         NOTES         CONTRACTOR TO PROVIDE SPECIFICATION SUBMITTAL FOR APPROVAL PRIOR TO PROCUREMENT.         CONTRACTOR TO PROVIDE SPECIFICATION SUBMITTAL FOR APPROVAL PRIOR TO PROCUREMENT.         CONTRACTOR TO PROVIDE SPECIFICATION SUBMITTAL FOR APPROVAL PRIOR TO PROCUREMENT.         CONTRACTOR TO PROVIDE SPECIFICATION SUBMITTAL FOR APPROVAL PRIOR TO PROCUREMENT.         CONTRACTOR TO PROVIDE SPECIFICATION SUBMITTAL FOR APPROVAL PRIOR TO PROCUREMENT.         CONTRACTOR TO PROVIDE SPECIFICATION SUBMITTAL FOR APPROVAL PRIOR TO PROCUREMENT.         CONTRACTOR TO PROVIDE SPECIFICATION SUBMITTAL FOR APPROVAL PRIOR TO PROCUREMENT.         CONTRACTOR TO PROVIDE SPECIFICATION SUBMITTAL FOR APPROVAL PRIOR TO PROVIDE SPECIFICATION SUBMITTAL FOR
I       I	NAME   PEDESTRIAN CONCRETE   ROOF TERRACE PAVERS   HEAVY DUTY CONCRETE   NAME   CURB AND GUTTER   ROOFTOP PLANT CURB   ENITIES   NAME   STREET LIGHT   NAME   STREET LIGHT   INAME   PLANT COTAINER   POOL LOUNGE CHAIR & TABLE   BBQ HIGH TOP TABLE & GRILL   FIRE PIT AND CHAIRS	STREETSCAPE         ROOFTOP         STREETSCAPE         USE / AREA         STREETSCAPE         ROOFTOP         USE / AREA         STREETSCAPE         USE / AREA         USE / AREA         STREETSCAPE         ROOFTOP         ROOFTOP         ROOFTOP         ROOFTOP         ROOFTOP         ROOFTOP         ROOFTOP         ROOFTOP         ROOFTOP         ROOFTOP	( ( DETAIL ( ( ) ( ) DETAIL ( ( )	TBD         TBD         TBD         SIZE         TBD         TBD         SIZE         TBD         SIZE         TBD         SIZE         TBD         <	RE: CIVIL TBD RE: CIVIL COLOR / TYPE / FINISH RE: CIVIL TBD COLOR / TYPE / FINISH COLOR / TYPE / FINISH TBD COLOR / TYPE / FINISH TBD TBD TBD		YES / NO YES / NO YES / NO MOCK UP YES / NO YES / NO YES / NO YES / NO YES / NO YES / NO YES / NO	CONTRACTOR TO PROVIDE SPECIFICATION SUBMITTAL FOR APPROVAL PRIOR TO PROCUREMENT.         CONTRACTOR TO PROVIDE SPECIFICATION SUBMITTAL FOR APPROVAL PRIOR TO PROCUREMENT.         CONTRACTOR TO PROVIDE SPECIFICATION SUBMITTAL FOR APPROVAL PRIOR TO PROCUREMENT.         NOTES         CONTRACTOR TO PROVIDE SPECIFICATION SUBMITTAL FOR APPROVAL PRIOR TO PROCUREMENT.         CONTRACTOR TO PROVIDE SPECIFICATION SUBMITTAL FOR APPROVAL PRIOR TO PROCUREMENT.         CONTRACTOR TO PROVIDE SPECIFICATION SUBMITTAL FOR APPROVAL PRIOR TO PROCUREMENT.         NOTES         CONTRACTOR TO PROVIDE SPECIFICATION SUBMITTAL FOR APPROVAL PRIOR TO PROCUREMENT.         NOTES         CONTRACTOR TO PROVIDE SPECIFICATION SUBMITTAL FOR APPROVAL PRIOR TO PROCUREMENT.         CONTRACTOR TO PROVIDE SPECIFICATION SUBMITTAL FOR APPROVAL PRIOR TO PROCUREMENT.         CONTRACTOR TO PROVIDE SPECIFICATION SUBMITTAL FOR APPROVAL PRIOR TO PROCUREMENT.         CONTRACTOR TO PROVIDE SPECIFICATION SUBMITTAL FOR APPROVAL PRIOR TO PROCUREMENT.         CONTRACTOR TO PROVIDE SPECIFICATION SUBMITTAL FOR APPROVAL PRIOR TO PROCUREMENT.         CONTRACTOR TO PROVIDE SPECIFICATION SUBMITTAL FOR APPROVAL PRIOR TO PROCUREMENT.         CONTRACTOR TO PROVIDE SPECIFICATION SUBMITTAL FOR APPROVAL PRIOR TO PROCUREMENT.         CONTRACTOR TO PROVIDE SPECIFICATION SUBMITTAL FOR APPROVAL PRIOR TO PROCUREMENT.         NOTES         NOTES         CONTRACTOR TO PROVIDE SPECIFICATION SUBMITTAL FOR
I" = 20'         MATEF         PAVING         CODE         P-1         P-2         P-3         WALLS A         CODE         W-1         W-2         W-1         W-2         SITE AMI         CODE         SA-1         FURNISH         CODE         F-1         F-2         F-3         F-4         F-5         METALW         CODE         METALW	RIALS SCHEDULE   NAME   PEDESTRIAN CONCRETE   ROOF TERRACE PAVERS   HEAVY DUTY CONCRETE   AND CURBS   NAME   CURB AND GUTTER   ROOFTOP PLANT CURB   ENITIES   NAME   STREET LIGHT   IINGS   NAME   TABLES AND CHAIRS   PLANT COTAINER   POOL LOUNGE CHAIR & TABLE   BBQ HIGH TOP TABLE & GRILL   FIRE PIT AND CHAIRS	STREETSCAPE         ROOFTOP         STREETSCAPE         USE / AREA         STREETSCAPE         ROOFTOP         USE / AREA         STREETSCAPE         USE / AREA         USE / AREA         STREETSCAPE         ROOFTOP         ROOFTOP         ROOFTOP         ROOFTOP         ROOFTOP         ROOFTOP         ROOFTOP         ROOFTOP         USE / AREA         USE / AREA	( ( DETAIL / ( DETAIL / ( DETAIL / ( 	TBD         TBD         TBD         SIZE         TBD         TBD         SIZE         TBD         SIZE         TBD         SIZE         TBD         <	RE: CIVIL TBD RE: CIVIL COLOR / TYPE / FINISH RE: CIVIL TBD COLOR / TYPE / FINISH TBD COLOR / TYPE / FINISH TBD TBD TBD TBD TBD		YES / NO YES / NO YES / NO MOCK UP YES / NO YES / NO	CONTRACTOR TO PROVIDE SPECIFICATION SUBMITTAL FOR APPROVAL PRIOR TO PROCUREMENT.         CONTRACTOR TO PROVIDE SPECIFICATION SUBMITTAL FOR APPROVAL PRIOR TO PROCUREMENT.         CONTRACTOR TO PROVIDE SPECIFICATION SUBMITTAL FOR APPROVAL PRIOR TO PROCUREMENT.         NOTES         CONTRACTOR TO PROVIDE SPECIFICATION SUBMITTAL FOR APPROVAL PRIOR TO PROCUREMENT.         CONTRACTOR TO PROVIDE SPECIFICATION SUBMITTAL FOR APPROVAL PRIOR TO PROCUREMENT.         CONTRACTOR TO PROVIDE SPECIFICATION SUBMITTAL FOR APPROVAL PRIOR TO PROCUREMENT.         NOTES         CONTRACTOR TO PROVIDE SPECIFICATION SUBMITTAL FOR APPROVAL PRIOR TO PROCUREMENT.         NOTES         CONTRACTOR TO PROVIDE SPECIFICATION SUBMITTAL FOR APPROVAL PRIOR TO PROCUREMENT.         CONTRACTOR TO PROVIDE SPECIFICATION SUBMITTAL FOR APPROVAL PRIOR TO PROCUREMENT.         CONTRACTOR TO PROVIDE SPECIFICATION SUBMITTAL FOR APPROVAL PRIOR TO PROCUREMENT.         CONTRACTOR TO PROVIDE SPECIFICATION SUBMITTAL FOR APPROVAL PRIOR TO PROCUREMENT.         CONTRACTOR TO PROVIDE SPECIFICATION SUBMITTAL FOR APPROVAL PRIOR TO PROCUREMENT.         CONTRACTOR TO PROVIDE SPECIFICATION SUBMITTAL FOR APPROVAL PRIOR TO PROCUREMENT.         NOTES         CONTRACTOR TO PROVIDE SPECIFICATION SUBMITTAL FOR APPROVAL PRIOR TO PROCUREMENT.         NOTES         CONTRACTOR TO PROVIDE SPECIFICATION SUBMITTAL FOR APPROVAL PRIOR TO PROCUREMENT.
1" = 20'         MATEF         PAVING         CODE         P-1         P-2         P-3         WALLS         CODE         W-1         W-2         W-1         W-2         SITE AMI         CODE         SA-1         FURNISH         CODE         F-1         F-2         F-3         FLURNISH         F-3         F-4         F-5         METALW         CODE         M-1	RIALS SCHEDULE   NAME   PEDESTRIAN CONCRETE   ROOF TERRACE PAVERS   HEAVY DUTY CONCRETE   NAME   CURB AND GUTTER   ROOFTOP PLANT CURB   ENITIES   NAME   STREET LIGHT   INAME   TABLES AND CHAIRS   PLANT COTAINER   POOL LOUNGE CHAIR & TABLE   BBQ HIGH TOP TABLE & GRILL   FIRE PIT AND CHAIRS   VORK   NAME   GUARD RAIL	STREETSCAPE ROOFTOP STREETSCAPE USE / AREA STREETSCAPE ROOFTOP USE / AREA STREETSCAPE USE / AREA USE / AREA ROOFTOP ROOFTOP ROOFTOP ROOFTOP USE / AREA USE / AREA ROOFTOP	() () DETAIL () () DETAIL () () DETAIL () (	TBD         TBD         TBD         SIZE         TBD         TBD         SIZE         TBD         SIZE         TBD         SIZE         TBD         TBD         SIZE         TBD         SIZE         TBD         SIZE         TBD         SIZE         TBD         TBD	RE: CIVIL         TBD         RE: CIVIL         COLOR / TYPE / FINISH         RE: CIVIL         TBD         COLOR / TYPE / FINISH         TBD         TBD      TD       TBD      TD		YES / NO YES / NO YES / NO MOCK UP YES / NO YES / NO	CONTRACTOR TO PROVIDE SPECIFICATION SUBMITTAL FOR APPROVAL PRIOR TO PROCUREMENT.         CONTRACTOR TO PROVIDE SPECIFICATION SUBMITTAL FOR APPROVAL PRIOR TO PROCUREMENT.         CONTRACTOR TO PROVIDE SPECIFICATION SUBMITTAL FOR APPROVAL PRIOR TO PROCUREMENT.         NOTES         CONTRACTOR TO PROVIDE SPECIFICATION SUBMITTAL FOR APPROVAL PRIOR TO PROCUREMENT.         CONTRACTOR TO PROVIDE SPECIFICATION SUBMITTAL FOR APPROVAL PRIOR TO PROCUREMENT.         CONTRACTOR TO PROVIDE SPECIFICATION SUBMITTAL FOR APPROVAL PRIOR TO PROCUREMENT.         NOTES         CONTRACTOR TO PROVIDE SPECIFICATION SUBMITTAL FOR APPROVAL PRIOR TO PROCUREMENT.         NOTES         CONTRACTOR TO PROVIDE SPECIFICATION SUBMITTAL FOR APPROVAL PRIOR TO PROCUREMENT.         CONTRACTOR TO PROVIDE SPECIFICATION SUBMITTAL FOR APPROVAL PRIOR TO PROCUREMENT.         CONTRACTOR TO PROVIDE SPECIFICATION SUBMITTAL FOR APPROVAL PRIOR TO PROCUREMENT.         CONTRACTOR TO PROVIDE SPECIFICATION SUBMITTAL FOR APPROVAL PRIOR TO PROCUREMENT.         CONTRACTOR TO PROVIDE SPECIFICATION SUBMITTAL FOR APPROVAL PRIOR TO PROCUREMENT.         CONTRACTOR TO PROVIDE SPECIFICATION SUBMITTAL FOR APPROVAL PRIOR TO PROCUREMENT.         CONTRACTOR TO PROVIDE SPECIFICATION SUBMITTAL FOR APPROVAL PRIOR TO PROCUREMENT.         CONTRACTOR TO PROVIDE SPECIFICATION SUBMITTAL FOR APPROVAL PRIOR TO PROCUREMENT.         NOTES         NOTES         CONTRACTOR TO PROVIDE SPECIFICATION SUBMITTAL FOR APPROVAL PRIOR TO PROCUREMENT.

CONSULTANTS . **M/E/P:** PKMR 13300 WEST 98TH STREET LENEXA, KS, 66215 TEL. 913.492.2400

CODE CONSULTANT CODE CONSULTANT SERVICE 5050 MALCOLM LAKE ROAD EDGERTON, MO, 64444 TEL. 816.985.9669

CIVILSTRUCTURAL:LANDSCAPE ARCHITECT:KIMLEY-HORNLEIGH & O'KANEHOERR SCHAUDT805 PENNSYLVANIA AVE, SUITE 150250 NE MULBERRY SUITE 2011901 BALTIMORE AVE SUITE 203KANSAS CITY, MO, 64105LEE'S SUMMIT, MO, 64086KANSAS CITY, MO, 64108TEL. 816.652.2334TEL. 816.444.3144TEL. 314.492.6501

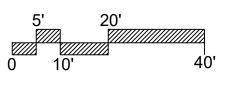


ISSUE PACKAGE: CITY PLANNING SUBMITTAL REV. NO. DATE: 04/18/2022



PROJECT #2201 DRAWN BY:Author CHECKED Checker BY:

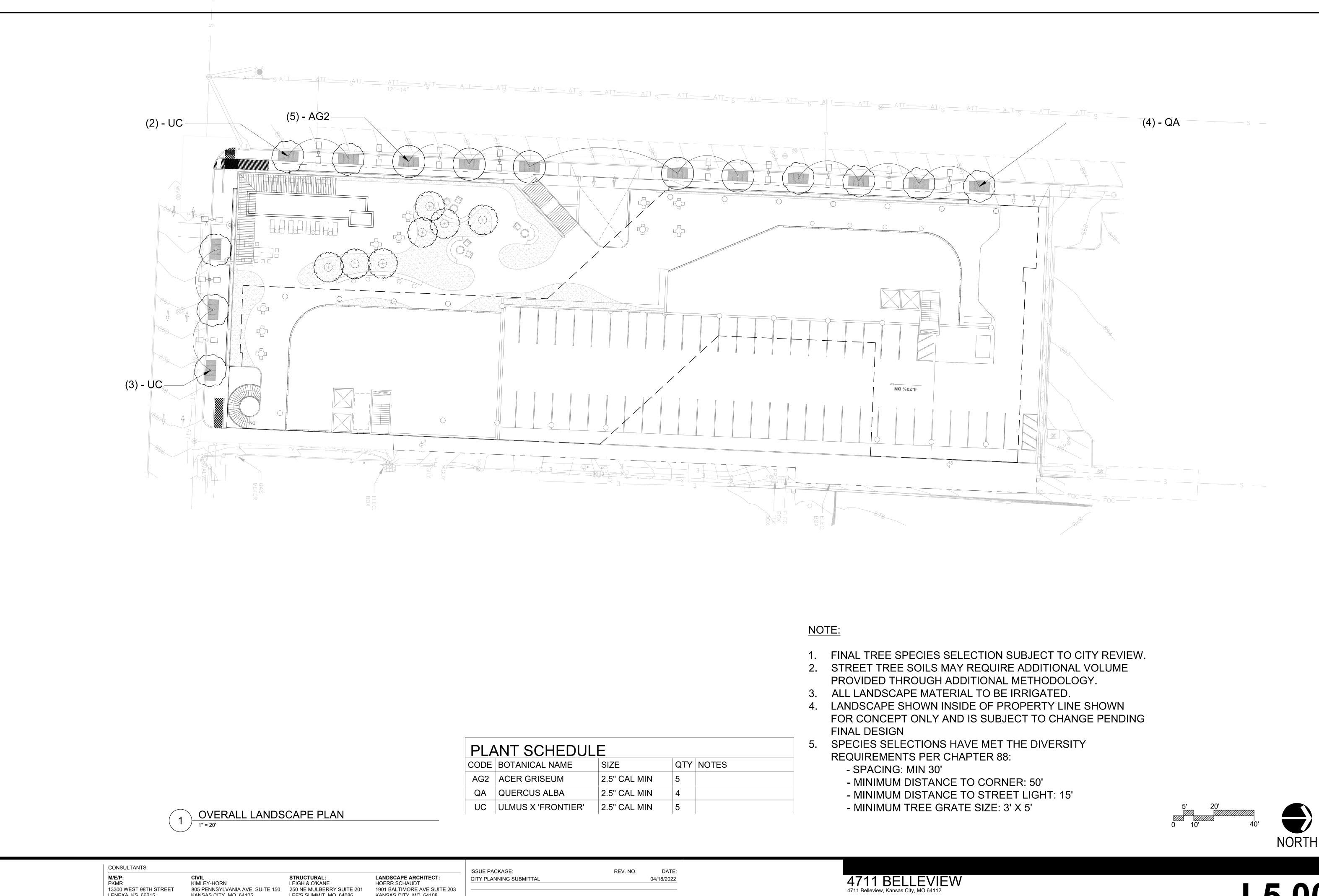
510 avenida cesar e chavez, kansas city, missouri 64108 v: 816.474.3838 f: 816.474.0836 www.eldo.us







ARCHITECTURAL CORPORATION State LICENSE NO. ????



LENEXA, KS, 66215 TEL. 913.492.2400


CODE CONSULTANT: CODE CONSULTANT SERVICE 5050 MALCOLM LAKE ROAD EDGERTON, MO, 64444 TEL. 816.985.9669

KANSAS CITY, MO, 64105 TEL. 816.652.2334

LEE'S SUMMIT, MO, 64086 TEL. 816.444.3144

KANSAS CITY, TEL. 314.492.6501

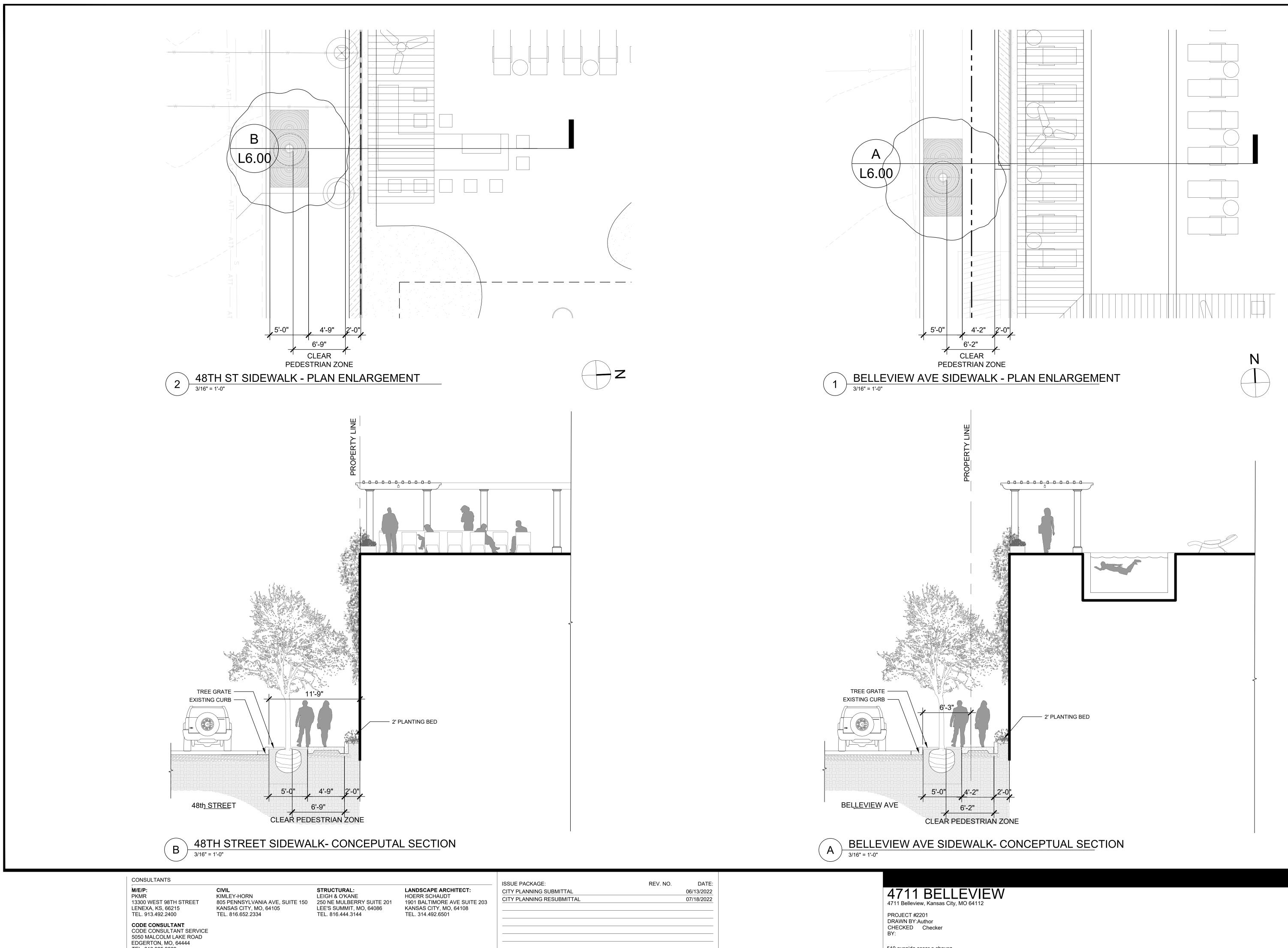
	ISSI
ARCHITECT:	
AUDT	CIT
ORE AVE SUITE 203	
′, MO, 64108	
6501	



kansas city, missouri 64108 v: 816.474.3838 f: 816.474.0836 www.eldo.us



ARCHITECTURAL CORPORATION State LICENSE NO. ????



TEL. 816.985.9669

DRAWN BY:Author CHECKED Checker BY:

510 avenida cesar e chavez, kansas city, missouri 64108 v: 816.474.3838 f: 816.474.0836 www.eldo.us



ARCHITECTURAL CORPORATION State LICENSE NO. ????

CONSULTANTS M/E/P: PKMR

13300 WEST 98TH STREET LENEXA, KS, 66215 TEL. 913.492.2400


CODE CONSULTANT CODE CONSULTANT SERVICE 5050 MALCOLM LAKE ROAD EDGERTON, MO, 64444 TEL. 816.985.9669

CIVILSTRUCTURAL:KIMLEY-HORNLEIGH & O'KANE805 PENNSYLVANIA AVE, SUITE 150250 NE MULBERRY SUITE 201KANSAS CITY, MO, 64105LEE'S SUMMIT, MO, 64086TEL. 816.652.2334TEL. 816.444.3144

LANDSCAPE ARCHITECT: HOERR SCHAUDT 1901 BALTIMORE AVE SUITE 203 KANSAS CITY, MO, 64108 TEL. 314.492.6501



EXAMPLE IMAGES FOR ACCESSIBLE TREE GRATES:





ISSUE PACKAGE: CITY PLANNING SUBMITTAL CITY PLANNING RESUBMITTAL REV. NO.


06/13/2022 07/18/2022

DATE:



PROJECT #2201 DRAWN BY:Author CHECKED Checker BY:

510 avenida cesar e chavez, kansas city, missouri 64108 v: 816.474.3838 f: 816.474.0836 www.eldo.us



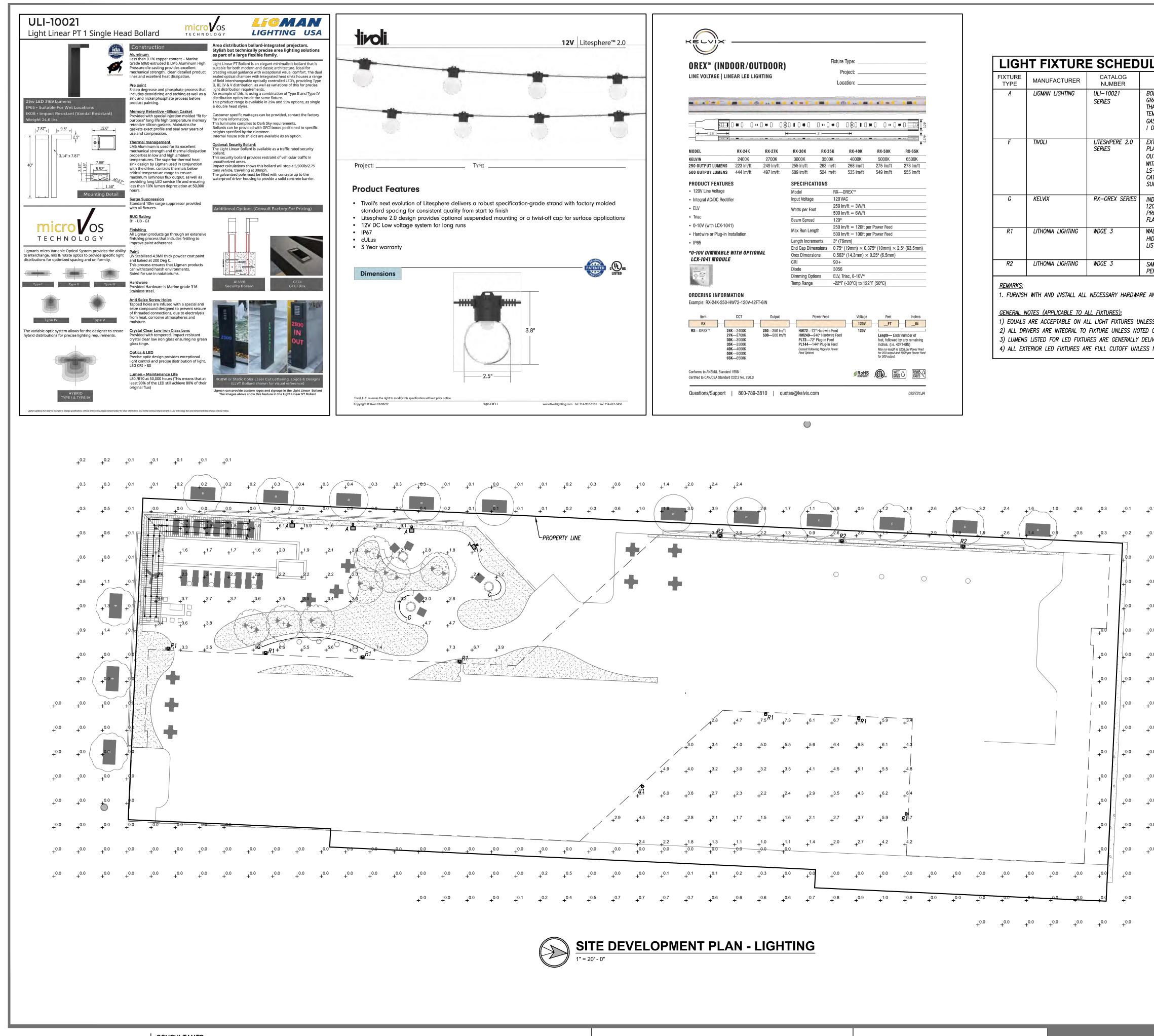
# NOTES:

1. TREE GRATE AND SIDEWALK TO BE FLUSH AND PROVIDE A CLEAR PEDESTRIAN ZONE. 2. IMAGES ARE FOR STYLING PURPOSES ONLY, PRODUCTS TBD.





ARCHITECTURAL CORPORATION State LICENSE NO. ????



PEARSON KENT MCKINLEY RAAF ENGINEERS LL 13300 W 98TH STREET LENEXA, KS 66215 WWW.PKMRENG.COM 913.492.2400 MO State Certificate of Authority #E-2002020886

CONSULTANTS

. M/E/P: PKMR 13300 WEST 98TH STREET LENEXA, KS, 66215 TEL. 913.492.2400 CODE CONSULTANT CODE CONSULTANT SERVICE 5050 MALCOLM LAKE ROAD EDGERTON, MO, 64444

TEL. 816.985.9669

KIMLEY-HORN 805 PENNSYLVANIA AVE, SUITE 150 KANSAS CITY, MO, 64105 TEL. 816.652.2334

CIVIL


STRUCTURAL: LEIGH & O'KANE TEL. 816.444.3144

ISSUE PACKAGE: LANDSCAPE ARCHITECT: CITY PLANNING SUBMITTAL HOERR SCHAUDT CITY PLANNING RESUBMITTAL 250 NE MULBERRY SUITE 201 1901 BALTIMORE AVE SUITE 203 LEE'S SUMMIT, MO, 64086 KANSAS CITY, MO, 64108 TEL. 314.492.6501

IXTURE		CATALOG	DECODIDEION	LED MODULE / DRIVER							
TYPE	MANUFACTURER	NUMBER	DESCRIPTION	ID	WATTS	LUMENS	CRI	ССТ	DIMMING	VOLTAGE	REMARKS
A	Ligman Lighting	ULI–10021 SERIES	BOLLARD ARM MOUNT LED FIXTURE WITH RECTANGULAR POLE AND ARM. MARINE GRADE 6060 EXTRUDED AND LM6 ALUMINUM HIGH PRESSURE DIE CASTING WITH LESS THAN 0.1% COPPER CONTENT. POWDER COAT PAINT, FINISH BY ARCHITECT. TEMPERED, IMPACT RESISTANT CRYSTAL CLEAR LOW IRON GLASS LENS, SILICONE GASKET, 10KV SURGE SUPPRESSION, B1–U0–G1 RATING. 40" TALL. IP65 RATED. TYPE I DISTRIBUTION.		29	3169	80	3000К	0–10V	120/277	1
F	TIVOLI	LITESHPERE 2.0 SERIES	EXTERIOR WET LOCATION ARCHITECTURAL STRAND LIGHTING. LENGTH AS SHOWN ON PLAN. BLACK CORD, WHITE FROSTED POLYCARBONATE GLOBE LAMPS, VERY HIGH OUTPUT LED LAMPS. PROVIDE WITH LS-CABLE CATENARY CABLE (1/8" DIAMETER WITH HANGING LOADS UP TO 200 LBS AND TENSION PULL UP TO 880 LBS), LS-LOCK LOCKABLE CABLE FASTENERS, LS-UVZP UV RESISTANT ZIP TIES AND LS-TT CATENARY CABLE TENSIONING TOOL. PROVIDE EXTERIOR RATED LOW VOLTAGE POWER SUPPLY WITH LOW VOLTAGE LEADS, LENGTHS AS REQUIRED TO START OF CABLE RUN.		.96 / FT	90.2 / FT	80	3000K	NO	120:12VDC	2
G	KELVIX	RX-OREX SERIES	INDOOR/OUTDOOR LINE VOLTAGE LED TAPE LIGHT, UL LISTED FOR WET LOCATIONS. 120 DEGREE BEAM SPREAD. PROVIDE FIELD MEASUREMENT FOR EACH RUN AND PROVIDE HARDWIRE FEED LENGTHS AS REQUIRED. PROVIDE ALUMINUM CHANNEL WITH FLAT, PIXEL FREE LENS.		3W/FT	250		3000К	ELV	120	1
R1	LITHONIA LIGHTING	WDGE 3	WALL MOUNT LED AREA LIGHT. LOW PROFILE, DIE CAST ALUMINUM HOUSING WITH HIDDEN HEAT FINS. WITH TYPE RFT (FORWARD THROW) LIGHT DISTRIBUTION. UL LISTED FOR WET LOCATIONS. FINISH BY ARCHITECT.	P3	71	7909	70	3000К	NO	UNV	1
R2	LITHONIA LIGHTING	WDGE 3	SAME AS FIXTURE TYPE 'R1' BUT WITH TYPE R2 LIGHT DISTRIBUTION AND LOWER PERFORMANCE PACKAGE.	P1	52	7968	70	3000K	NO	UNV	1

1) EQUALS ARE ACCEPTABLE ON ALL LIGHT FIXTURES UNLESS SPECIFICALLY NOTED OTHERWISE. REFER TO SPECIFICATIONS FOR APPROVED EQUAL FIXTURE MANUFACTURERS. 2) ALL DRIVERS ARE INTEGRAL TO FIXTURE UNLESS NOTED OTHERWISE. REFER TO SPECIFICATIONS FOR ADDITIONAL FIXTURE/DRIVER/BALLAST REQUIREMENTS. 3) LUMENS LISTED FOR LED FIXTURES ARE GENERALLY DELIVERED LUMENS UNLESS NOTED OTHERWISE. 4) ALL EXTERIOR LED FIXTURES ARE FULL CUTOFF UNLESS NOTED OTHERWISE.

REV. NO. DATE: 06/13/2022 07/18/2022





DESCRIPTION	MAINTAI	NED LIGHTING	UNIFORMITY							
DESCRIPTION	AVG. (F.C.)	MAX. (F.C.)	MIN. (F.C.)	MAX. / MIN.	AVG. / MIN.					
EXTERIOR RECREATION	3.8	20.1	1.2	16.8:1	3.2:1					
EXTERIOR PARKING GARAGE	4.0	8.0	1.0	8.0:1	4.0:1					
SITE SURROUNDING	0.4	3.9	0.0	NA	NA					
PROPERTY LINE	0.4	3.8	0.0	NA	NA					

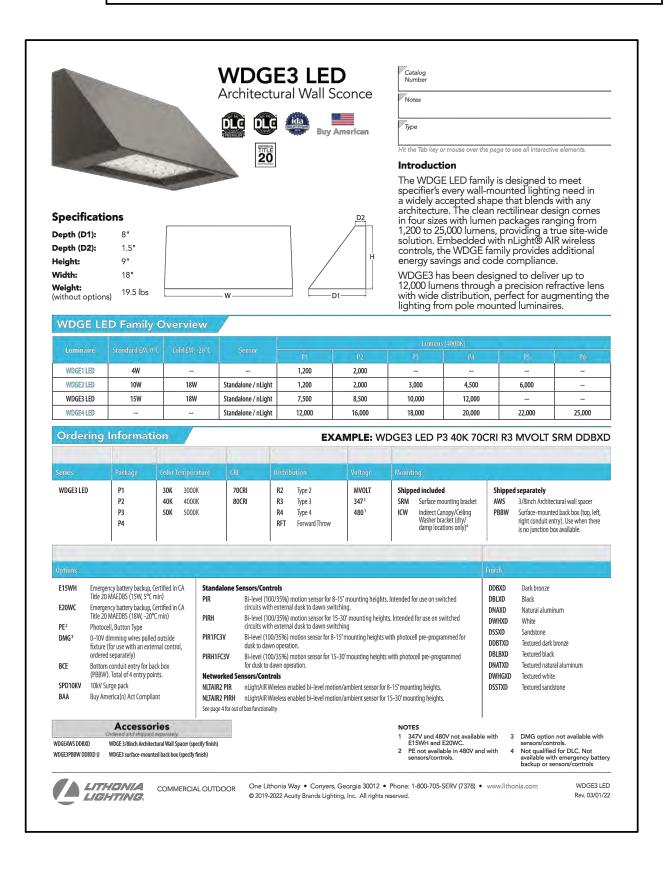
NOTES:

. NUMBERS INDICATE FOOTCANDLE LEVELS AT GRADE.

2. CALCULATIONS PERFORMED USING VISUAL 2.05.

3. THERE SHALL BE NO DIRECT ILLUMINATION OF RESIDENTIAL PROPERTIES ADJACENT TO THIS

PROPERTY OR ACROSS PUBLIC RIGHT-OF-WAY.



\_<sup>0.0</sup>