Recorded in Clay County, Missouri

Recording Date/Time: 02/11/2025 at 10:55:12 AM

Book:

9883


Page: 56

Instr #: 2025003043

Pages: 3

Fee: \$27.00 E

OLSSON



RECORDER OF DEEDS CERTIFICATE CLAY COUNTY, MISSOURI

EXEMPT DOCUMENT

This document has been recorded under exempt status pursuant to RSMO 59.310.4 and this certificate has been added to your document in compliance with the laws of the State of Missouri.



Sandra Brock Recorder of Deeds Clay County Courthouse Liberty, MO 64068

THIS PAGE HAS BEEN ADDED AS THE FIRST PAGE OF YOUR DOCUMENT-DO NOT REMOVE THIS PAGE

1301 Burlington St



Kansas City

414 E. 12th Street Kansas City, MO 64106

Legislation Text

File #: 220620

ORDINANCE NO. 220620

Approving the plat of Hills of Montclair – Fourth Plat, an addition in Clay County, Missouri, on approximately 23.07 acres generally located on the west side of Northeast Cookingham Road approximately 400 feet south of North Flintlock Road, creating 69 lots and 3 tracts for the purpose of a 69 lot single family home subdivision; accepting various easements; establishing grades on public ways; authorizing the Director of City Planning and Development to execute and/or accept certain agreements; and directing the City Clerk to record this ordinance and attached documents. (CLD-FnPlat-2022-00004)

BE IT ORDAINED BY THE COUNCIL OF KANSAS CITY:

Section 1. That the plat of Hills of Montclair – Fourth Plat, a subdivision in Clay County, Missouri, a true and correct copy of which is attached hereto and incorporated herein by reference, is hereby approved.

Section 2. That the plat granting and reserving unto Kansas City an easement and license or right to locate, construct, operate and maintain facilities including, but not limited to, water, gas, sewerage, telephone, cable TV, surface drainage, underground conduits, pad mounted transformers, service pedestals, any and all of them upon, over, under and along the strips of land outlined and designated on the plat by the words utility easement or U/E be and the same are hereby accepted and where other easements are outlined and designated on the plat for a particular purpose, be and the same are hereby accepted for the purpose as therein set out.

Section 3. That the grades of the streets and other public ways set out on the plat, herein accepted are hereby established at the top of curb, locating and defining the grade points which shall be connected by true planes or vertical curves between such adjacent grade points, the elevations of which are therein given, in feet above the City Directrix.

Section 4. That the Director of City Planning and Development is hereby authorized to execute a Covenant to Maintain Stormwater Detention Facilities Agreement, to be in a form substantially as that attached hereto as Exhibit A and incorporated herein by reference.

Section 5. That the Director of City Planning and Development is hereby authorized to execute and/or accept any and all agreements necessary to clear the title of any right of way, utility easements or other public property dedicated on the plat.

Section 6. That the City Clerk is hereby directed to record copies of this ordinance, together with the documents described herein and all other relevant documents, when the Developer has met all of the requirements for the plat to be released for recording, in the Office of the Recorder of Deeds of Clay County, Missouri.

Section 7. That the Council finds that the City Plan Commission has duly recommended its approval of this plat on April 5, 2022.

Approved as to form and legality:

Eluard Alegre

Associate City Attorney

This is to certify that General Taxes for 20 74, and all prior years, as well as special assessments for local improvements currently due if any, on property described have been paid.

City Treasurer, Kansas City, MO

By parmer lite smith

Dated, 46084046, 2025

Authenticated as Passed

Quintor Leas, Mayor

Marilyn Sanders City Clerk

AUG 0 4 2022

Date Passed

Recorded in Clay County, Missouri

Recording Date/Time: 02/11/2025 at 10:55:12 AM

Book: 9883

Page: 57

Instr #: 2025003045

Pages: 13 Fee: \$82

\$82.00 N

\$0Z.UI

OLSSON



RECORDER OF DEEDS CERTIFICATE CLAY COUNTY, MISSOURI

NON-STANDARD DOCUMENT

This document has been recorded and you have been charged the \$25.00 non-standard fee pursuant to RSMO 59.310.3 and this certificate has been added to your document in compliance with the laws of the State of Missouri.



Sandra Brock

Recorder of Deeds Clay County Courthouse Liberty, MO 64068

21: Same

COVENANT TO MAINTAIN STORM WATER DETENTION AND BMP FACILITIES PLAT OF HILLS OF MONTCLAIR - FOURTH PLAT

THIS COVENANT made and entered into this the day of February, 2024, by and between Kansas City, Missouri, a constitutionally chartered Municipal corporation (City), and ROBERTSON CONSTRUCTION, L.L.C., a Missouri limited liability company, (Owner), and The Hills of Montclair Homes Association, Inc, a Missouri non-profit corporation (HOA).

WHEREAS, Owner has an interest in certain real estate generally located south of NE 100th St, east of N Kentucky Ave, and west of Missouri 291 Hwy in Kansas City, of Clay County, Missouri, (**Property**) more specifically described in Exhibit "A" attached hereto and incorporated herein by reference; and

WHEREAS, Owner intends to cause the Property to be platted as Final Plat of Hills of Montclair - Fourth Plat, (Plat), in accordance with Chapter 88, Code of Ordinances of the City of Kansas City, Missouri; and

WHEREAS, Owner intends to subdivide the Property and create pursuant to the Plat Lots 191-259 and Tracts G, H and I as shown on Exhibit "B" attached hereto.

WHEREAS, the improvements proposed by Owner on the Property warrant storm water management control and water quality Best Management Practice facilities (BMPs), collectively hereinafter referred to as (**The Facilities**); and

WHEREAS, the Facilities, located on Tract E-3 of Hills of Montclair Third Plat, which is owned and maintained by HOA and specifically described in Exhibit "C" attached hereto and incorporated herein by reference, require preservation and maintenance in order to ensure continuous and perpetual operation and effectiveness in controlling storm water runoff rates, volumes, and quality; and

WHEREAS, the City, Owner and HOA agree that it is in the public interest to detain storm water and provide BMP(s) to treat the stormwater for the benefit of the Property and surrounding areas; and

WHEREAS, these covenant provisions for proper operation, preservation, and maintenance of The Facilities are necessary to serve the development;

NOW, THEREFORE, Owner, HOA and City, for and in consideration of the benefits to themselves, their assigns and future grantees do hereby agree as follows:

Sec. 1. HOA at its sole cost shall:

- a. Be responsible for the perpetual preservation, maintenance, repair and replacement, if necessary of The Facilities located on Tract E-3 of Hills of Montclair Third Plat.
- b. Maintain the pipes, structures, BMPs, grounds, and appurtenances for the Facilities located on Tract E-3 of Hills of Montclair Third Plat.

- c. Keep the pipes, structures, BMPs, and appurtenances open and free of silt and non-beneficial vegetation.
- d. Keep the pipes, structures, BMPs, and appurtenances in good working condition or replace same if necessary.
- e. Control the growth of the vegetation and grass areas, not identified as beneficial to the BMPs, located on Tract E-3 of Hills of Montclair Third Plat to the limits prescribed by the Kansas City Code of Ordinances.
- f. Maintain the grades within Tract E-3 of Hills of Montclair Third Plat pursuant to the approved plan on file in the office of the Director of KC Water and identified as File No 2017-017 and 2022-003.
- g. Obtain all necessary improvement and repair permits prior to performing any work on The Facilities.
- Sec. 2. City is granted the right, but is not obligated to enter upon Tract E-3 of Hills of Montclair Third Plat in order to inspect, maintain, repair, and/or replace The Facilities including the pipes, structures, grounds, and appurtenances if HOA fails to maintain same. In the event that the City does provide maintenance for the facilities, then City may:
 - a. Charge the costs for such maintenance, repair, or replacement against HOA, and/or the owners of Lots 191-259 Hills of Montclair Fourth Plat served by the Facilities located on Tract E-3 of Hills of Montclair Third Plat:
 - b. Assess a lien on either the Tract E-3 of Hills of Montclair Third Plat or on the L Lots 191-259 Hills of Montclair Fourth Plat served by the Facilities located on Tract E-3 of Hills of Montclair Third Plat;
 - c. Maintain suit against HOA, and/or the owner of Tract E-3 of Hills of Montclair Third Plat and/or the owners of Lots 191-259 Hills of Montclair Fourth Plat served by the Facilities located on Tract E-3 of Hills of Montclair Third Plat for all cost incurred by the City for such maintenance.

Unless necessitated by a threat to life and/or safety, City shall notify Owner, HOA and/or the then-current owners of Tract E-3 of Hills of Montclair Third Plat and Lots 191-259 Hills of Montclair - Fourth Plat not less than thirty (30) days before it begins maintenance of The Facilities.

- **Sec. 3.** HOA and/or the owner of Tract E-3 of Hills of Montclair Third Plat shall not use, nor attempt to use, in any manner which would interfere with the operation of The Facilities, in such manner as would interfere with the proper, safe, and continuous maintenance and use thereof, and, in particular, shall not build, thereon or thereover, any structure which may interfere, or cause to interfere, with the maintenance and use thereof.
- **Sec. 4.** This covenant shall run with the land legally described in Exhibit "A" and Exhibit "C". HOA shall remain liable under the terms of this Covenant unless and until HOA assigns its rights and obligations to a third party and such assignment is accepted by the City.
- **Sec. 5.** To the extent allowed by law, in the event of a default under a loan agreement by a third party who is assigned the rights and obligations in accordance with the terms of this Covenant, the City will agree to an assignment from the defaulting third party to the secured lender.

CLD-FnPlat-2022-00004

Sec. 6. Notices. All notices required by this Covenant shall be in writing sent by regular United States mail, postage prepaid, commercial overnight courier or facsimile and addressed as hereinafter specified. Each party shall have the right to specify that notice be addressed to any other address by giving the other party ten (10) days notice thereof. Unless a party to this Agreement has given ten (10) days notice of a change of person and address for purposes of notice under this Agreement to the other party in writing, notices shall be directed to the following:

Notices to the City: Director of KC Water City Hall, 414 East 12th Street Kansas City, Missouri 64106 Fax number: (816) 513-2548

Notices to Owner shall be addressed to: ROBERTSON CONSTRUCTION, L.L.C. Attn: Jim Robertson PO Box 876 Liberty, MO 64069 Phone No.: (816) 781-1943

Notices to HOA shall be addressed to: The Hills of Montclair Homes Association, Inc. Attn: James R Robertson, President 8320 N Oak Trafficway, Suite 214 Kansas City, MO 64118-1270

- **Sec. 7.** This Agreement shall not be amended, modified, canceled or abrogated without the prior written consent of the City.
- **Sec. 8.** Invalidation of any part or parts of this Covenant by judgment or other court action shall in no way affect any of the other provisions, which shall remain in full force and effect.
- **Sec. 9.** This Agreement shall be construed and enforced in accordance with the laws of the State of Missouri.
- **Sec. 10.** Upon the effective date of this Covenant, the City shall file this Covenant in the Office for recording real estate documents in Clay County, Missouri, and shall be binding on Owner and its respective successors, assigns and transferees.
- **Sec. 11.** Owner and HOA shall jointly and severally release, hold harmless, indemnify and defend City and its agents, officers and employees from any and all responsibility, liability, loss, damage or expense resulting to Owner, HOA or to any person or property caused by or incidental as to the design, function, construction, maintenance or failure to maintain The Facilities.

Standard Covenant for Storm Water Detention Facility w/BMPs Ver. 09-30-2009

ATTESTATION BY CITY CLERK:	KANSAS ÇITY, MISSOURI
City Clerk Macilya Sanders	By: Thum C. Mon - Director of KC Water henceth Margan
Approved as to form.	
Assistant City Attorney	
STATE OF MISSOURY)	
STATE OF MISSOURY) COUNTY OF <u>Jackson</u>)	
Missouri, a corporation duly organized, incorporation from the State of Missouri, and Manas City, Missame persons who executed, as officials, the	day of <u>February</u> , 2025, before me, the for the county and state aforesaid, came, Director of KC Water, of Kansas City, orated and existing under and by virtue of the laws is souri, who are personally known to me to be the e within instrument on behalf of Kansas City, the execution of the same to be the act and deed of
day and year last above written.	otary Public
My Commission Expires: January 1	1, 12028

DALIAH WEST

Notary Public - Notary Seal
STATE OF MISSOURI
Clay County
My Commission Expires: Jan. 17, 2028
Commission # 19883356

	OWNER ROBERTSON CONSTRUCTION, L.L.C. PO Box 876 Liberty, MO 64069 Phone No.: (816) 781-1943	
	I hereby certify that I have authority to execute this document on behalf of Owner By: James R. Robertson	
	Title: <u>Authorized Member</u>	
	Date: 2-9-24	
	Check one: () Sole Proprietor () Partnership () Corporation (X) Limited Liability Company (LLC)	
	Attach corporate seal if applicable	
STATE OF MISSOURI) COUNTY OF Clay) SS		
BE IT REMEMBERED, that on the q+h day of <u>December</u> , 2024, before me, the undersigned notary public in and for the county and state aforesaid, came James R. Robertson, to me personally known, who being by me duly sworn did say that he is the Authorized Member of ROBERTSON CONSTRUCTION, L.L.C., and that said instrument was signed on behalf of said limited liability company by authority of its members and acknowledged said instrument to be the free act and deed of said limited liability company.		
IN WITNESS WHEREOF, I have he day and year last above written.	Piccolary Holland Notary Public	
My commission expires: October		

	HOA The Hills of Montclair Homes Association, Inc. 8320 N Oak Trafficway, Suite 214 Kansas City, MO 64118-1270
	I hereby certify that I have authority to execute this document on behalf of HOA By: James R. Robertson
	James R. Robertson Title: President
1	Date: と へ ハ リ
	Check one: () Sole Proprietor () Partnership (X) Corporation () Limited Liability Company (LLC)
	Attach corporate seal if applicable
me, the undersigned notary public in and f Robertson, to me personally known, who bein of The Hills of Montclair Homes Association	day of December , 2024, before for the county and state aforesaid, came James R. Ing by me duly sworn did say that he is the President, Inc., and that said instrument was signed on behalf of Directors and acknowledged said instrument to
IN WITNESS WHEREOF, I have her day and year last above written.	reunto set my hand and affixed my official seal, the **Tulblus ## Description** Notary Public**
My commission expires: October O	NICHOLAS HOLLAND Notary Public - Notary Seal State of Missouri Commissioned for Clay County My Commission Expires: October 07, 2028 Commission Number: 16771336

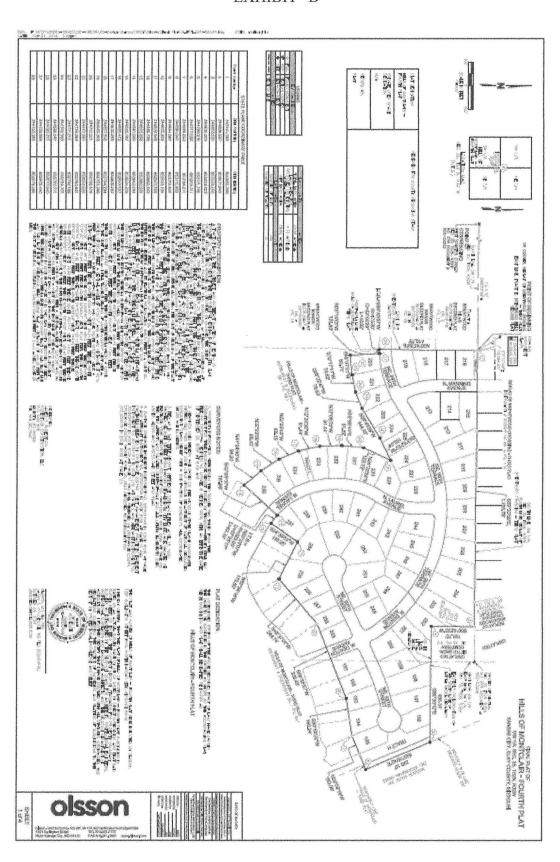
EXHIBIT "A"

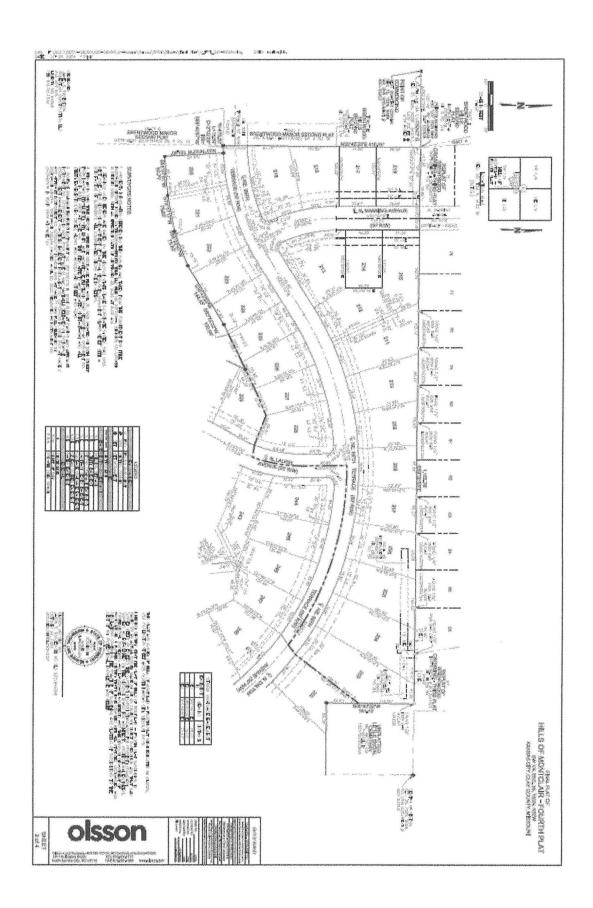
Hills of Montclair – Fourth Plat Olsson No. 021-08034 December 3, 2021

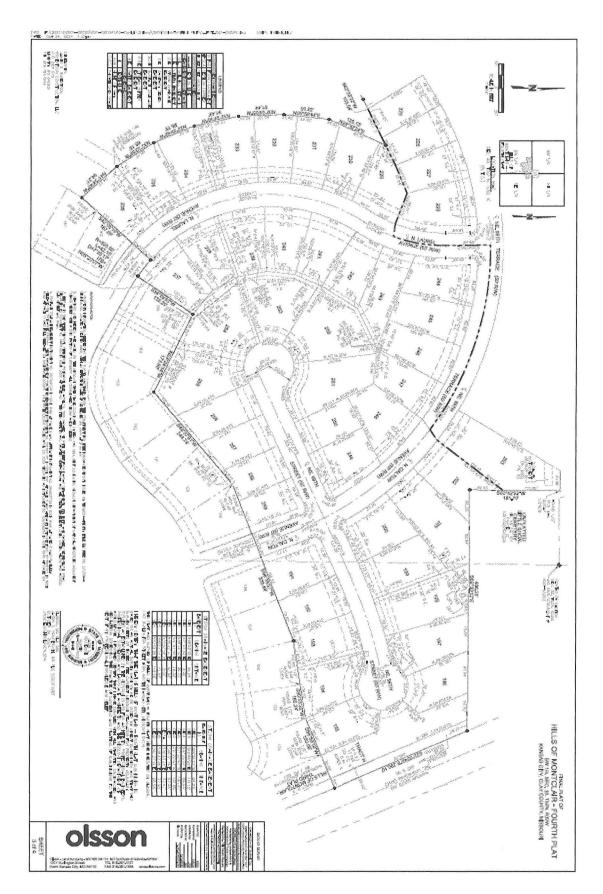
Property Description

A tract of land in the Southwest and Southeast Quarters of Section 35 Township 52, Range 32 West of the 5th Principal Meridian in Kansas City, Clay County, Missouri being bounded and described by or under the direct supervision of Jason S Roudebush, P.L.S. 2002014092, as follows: Commencing at the West guarter corner of said Section 35: thence South 89°30'58" East on the North line of said Southwest Quarter, 1,317.76 feet to the Southwest corner of REPLAT OF BRENTWOOD CROSSING - THIRD PLAT, a subdivision of land in said Kansas City Recorded as Instrument Number 2013047103 in Book H at Page 84 in the Clay County Recorder of Deeds Office, also being a point on the East line of Tract E, BRENTWOOD HILLS SECOND PLAT, a subdivision of land in said Kansas City recorded as Instrument Number 2008041118 in Book G at Page 174 in said Clay County Recorder of Deeds Office also being the Point of Beginning of the tract of land to be herein described; thence continuing South 89°30'58" East on said North line also being the South line of said REPLAT OF BRENTWOOD CROSSING -THIRD PLAT, 1,155.76 feet to a point on the West line of LITTLE SHOAL CEMETERY recorded in Book 46 at Page 451 in said Clay County Recorder of Deeds Office; thence leaving said North line and said South line South 00°42'22" West on said West line, 181.70 feet; thence South 89°30'12" East on the South line of said LITTLE SHOAL CEMETERY and its Easterly prolongation, 486.31 feet to a point on the existing Westerly right-of-way line of Missouri Route 291 as now established; thence South 23°00'42" East on said existing Westerly right-of-way line, 290.10 feet to a point on the Northerly line of HILLS OF MONTCLAIR - THIRD PLAT, a subdivision of land in said Kansas City recorded as Instrument Number 2020002243 in Book I at Page 89.1 in said Clay County Recorder of Deeds Office; thence leaving said existing Westerly right-of- way line South 66°59'18" West on said Northerly line for the following 22 calls, 150.06 feet; thence South 80°55'22" West, 160.24 feet; thence South 68°35'27" West, 338.49 feet; thence South 49°37'01" West, 244.74 feet; thence North 63°24'14" West, 173.60 feet; thence South 34°39'53" West, 135.25 feet; thence Northwesterly along a curve to the right having an initial tangent bearing of North 55°20'07" West with a radius of 325.00 feet, a central angle of 07°25'17" and an arc distance of 42.10 feet; thence along a line non-tangent to said curve, South 42°05'10" West, a distance of 187.66 feet; thence North 41°24'40" West. 94.21 feet; thence North 32°23'59" West. 88.15 feet; thence North 22°29'48" West, 88.15 feet; thence North 12°24'30" West, 91.44 feet; thence North 02°08'03" West, 91.44 feet; thence North 05°59'44" East, 91.82 feet; thence North 24°32'24" East, 125.13 feet; thence South 63°52'32" West, 103.04 feet; thence South 58°43'39" West, 144.45 feet: thence South 68°22'47" West, 75.83 feet; thence South 79°17'17" West, 75.62 feet; thence South 85°07'01" West, 80.71 feet; thence North 03°14'03" West, 122.40 feet; thence Westerly along a curve to the right having an initial tangent bearing of South 86°45'57" West with a radius of 475.00 feet, a central angle of 02°02'29" and an arc distance of 16.92 feet to a point on the East line of BRENTWOOD MANOR SECOND PLAT a subdivision of land in said Kansas City recorded as Instrument Number 2011004652 in Book H at Page 18 in said Clay County Recorder of Deeds Office; thence leaving said Northerly line North 00°45'28" East on said East line and said East line of BRENTWOOD HILLS SECOND PLAT, a distance of 410.76 feet to the Point of Beginning. Containing 1,004,851 square feet or 23.07 acres, more or less.

EXHIBIT "B"







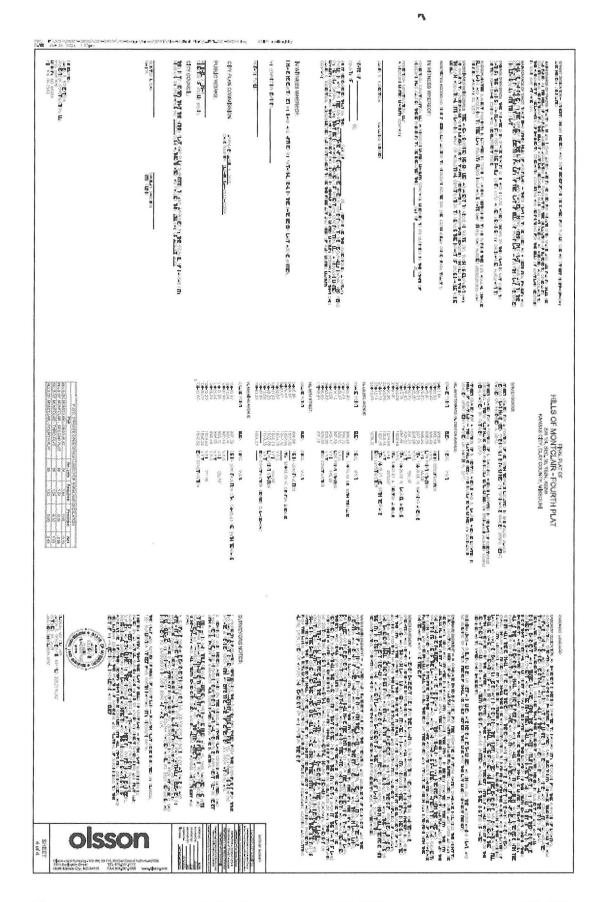
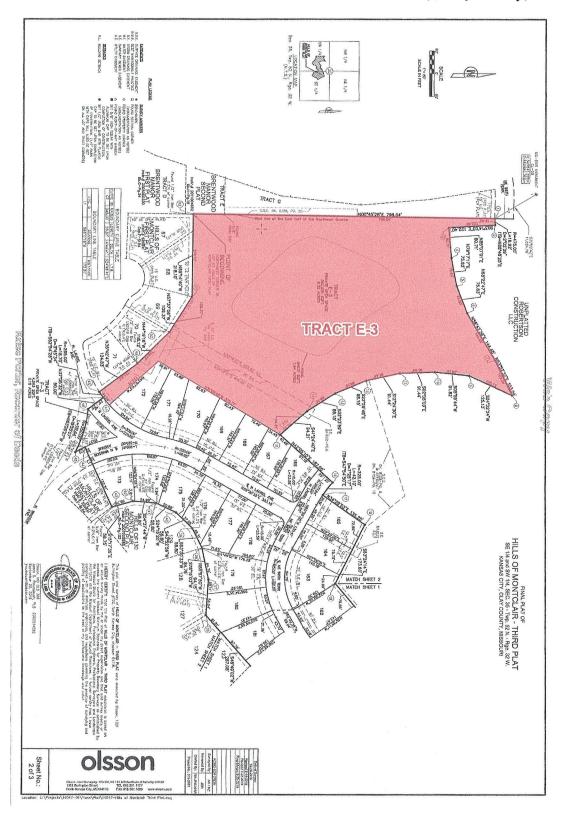


EXHIBIT "C"

Tract E-3 of Hills of Montclair Third Plat, a subdivision in Kansas City, Clay County, Missouri



Recorded in Clay County, Missouri

Recording Date/Time: 02/11/2025 at 10:55:12 AM

Book: 9883


Page: 57

Instr #: 2025003045

Pages: 13 Fee: S8

\$82.00 N

OLSSON



RECORDER OF DEEDS CERTIFICATE
CLAY COUNTY, MISSOURI

NON-STANDARD DOCUMENT

This document has been recorded and you have been charged the \$25.00 non-standard fee pursuant to RSMO 59.310.3 and this certificate has been added to your document in compliance with the laws of the State of Missouri.



Sandra Brock

Recorder of Deeds Clay County Courthouse Liberty, MO 64068

THIS PAGE HAS BEEN ADDED AS THE FIRST PAGE OF YOUR DOCUMENT-DO NOT REMOVE THIS PAGE

2: Same

COVENANT TO MAINTAIN STORM WATER DETENTION AND BMP FACILITIES PLAT OF HILLS OF MONTCLAIR - FOURTH PLAT

THIS COVENANT made and entered into this 4 day of February, 2024, by and between Kansas City, Missouri, a constitutionally chartered Municipal corporation (City), and ROBERTSON CONSTRUCTION, L.L.C., a Missouri limited liability company, (Owner), and The Hills of Montclair Homes Association, Inc, a Missouri non-profit corporation (HOA).

WHEREAS, Owner has an interest in certain real estate generally located south of NE 100th St, east of N Kentucky Ave, and west of Missouri 291 Hwy in Kansas City, of Clay County, Missouri, (**Property**) more specifically described in Exhibit "A" attached hereto and incorporated herein by reference; and

WHEREAS, Owner intends to cause the Property to be platted as Final Plat of Hills of Montclair - Fourth Plat, (Plat), in accordance with Chapter 88, Code of Ordinances of the City of Kansas City, Missouri; and

WHEREAS, Owner intends to subdivide the Property and create pursuant to the Plat Lots 191-259 and Tracts G, H and I as shown on Exhibit "B" attached hereto.

WHEREAS, the improvements proposed by Owner on the Property warrant storm water management control and water quality Best Management Practice facilities (BMPs), collectively hereinafter referred to as (The Facilities); and

WHEREAS, the Facilities, located on Tract E-3 of Hills of Montclair Third Plat, which is owned and maintained by HOA and specifically described in Exhibit "C" attached hereto and incorporated herein by reference, require preservation and maintenance in order to ensure continuous and perpetual operation and effectiveness in controlling storm water runoff rates, volumes, and quality; and

WHEREAS, the City, Owner and HOA agree that it is in the public interest to detain storm water and provide BMP(s) to treat the stormwater for the benefit of the Property and surrounding areas; and

WHEREAS, these covenant provisions for proper operation, preservation, and maintenance of The Facilities are necessary to serve the development;

NOW, THEREFORE, Owner, HOA and City, for and in consideration of the benefits to themselves, their assigns and future grantees do hereby agree as follows:

Sec. 1. HOA at its sole cost shall:

- a. Be responsible for the perpetual preservation, maintenance, repair and replacement, if necessary of The Facilities located on Tract E-3 of Hills of Montclair Third Plat.
- b. Maintain the pipes, structures, BMPs, grounds, and appurtenances for the Facilities located on Tract E-3 of Hills of Montclair Third Plat.

- c. Keep the pipes, structures, BMPs, and appurtenances open and free of silt and non-beneficial vegetation.
- d. Keep the pipes, structures, BMPs, and appurtenances in good working condition or replace same if necessary.
- e. Control the growth of the vegetation and grass areas, not identified as beneficial to the BMPs, located on Tract E-3 of Hills of Montclair Third Plat to the limits prescribed by the Kansas City Code of Ordinances.
- f. Maintain the grades within Tract E-3 of Hills of Montclair Third Plat pursuant to the approved plan on file in the office of the Director of KC Water and identified as File No 2017-017 and 2022-003.
- g. Obtain all necessary improvement and repair permits prior to performing any work on The Facilities.
- Sec. 2. City is granted the right, but is not obligated to enter upon Tract E-3 of Hills of Montclair Third Plat in order to inspect, maintain, repair, and/or replace The Facilities including the pipes, structures, grounds, and appurtenances if HOA fails to maintain same. In the event that the City does provide maintenance for the facilities, then City may:
 - a. Charge the costs for such maintenance, repair, or replacement against HOA, and/or the owners of Lots 191-259 Hills of Montclair Fourth Plat served by the Facilities located on Tract E-3 of Hills of Montclair Third Plat;
 - b. Assess a lien on either the Tract E-3 of Hills of Montclair Third Plat or on the L Lots 191-259 Hills of Montclair Fourth Plat served by the Facilities located on Tract E-3 of Hills of Montclair Third Plat;
 - c. Maintain suit against HOA, and/or the owner of Tract E-3 of Hills of Montclair Third Plat and/or the owners of Lots 191-259 Hills of Montclair Fourth Plat served by the Facilities located on Tract E-3 of Hills of Montclair Third Plat for all cost incurred by the City for such maintenance.

Unless necessitated by a threat to life and/or safety, City shall notify Owner, HOA and/or the then-current owners of Tract E-3 of Hills of Montclair Third Plat and Lots 191-259 Hills of Montclair - Fourth Plat not less than thirty (30) days before it begins maintenance of The Facilities.

- **Sec. 3.** HOA and/or the owner of Tract E-3 of Hills of Montclair Third Plat shall not use, nor attempt to use, in any manner which would interfere with the operation of The Facilities, in such manner as would interfere with the proper, safe, and continuous maintenance and use thereof, and, in particular, shall not build, thereon or thereover, any structure which may interfere, or cause to interfere, with the maintenance and use thereof.
- **Sec. 4.** This covenant shall run with the land legally described in Exhibit "A" and Exhibit "C". HOA shall remain liable under the terms of this Covenant unless and until HOA assigns its rights and obligations to a third party and such assignment is accepted by the City.
- Sec. 5. To the extent allowed by law, in the event of a default under a loan agreement by a third party who is assigned the rights and obligations in accordance with the terms of this Covenant, the City will agree to an assignment from the defaulting third party to the secured lender.

Standard Covenant for Storm Water Detention Facility w/BMPs Ver. 09-30-2009

Sec. 6. Notices. All notices required by this Covenant shall be in writing sent by regular United States mail, postage prepaid, commercial overnight courier or facsimile and addressed as hereinafter specified. Each party shall have the right to specify that notice be addressed to any other address by giving the other party ten (10) days notice thereof. Unless a party to this Agreement has given ten (10) days notice of a change of person and address for purposes of notice under this Agreement to the other party in writing, notices shall be directed to the following:

Notices to the City: Director of KC Water City Hall, 414 East 12th Street Kansas City, Missouri 64106 Fax number: (816) 513-2548

Notices to Owner shall be addressed to: ROBERTSON CONSTRUCTION, L.L.C. Attn: Jim Robertson PO Box 876 Liberty, MO 64069 Phone No.: (816) 781-1943

Notices to HOA shall be addressed to: The Hills of Montclair Homes Association, Inc. Attn: James R Robertson, President 8320 N Oak Trafficway, Suite 214 Kansas City, MO 64118-1270

- Sec. 7. This Agreement shall not be amended, modified, canceled or abrogated without the prior written consent of the City.
- Sec. 8. Invalidation of any part or parts of this Covenant by judgment or other court action shall in no way affect any of the other provisions, which shall remain in full force and effect.
- Sec. 9. This Agreement shall be construed and enforced in accordance with the laws of the State of Missouri.
- Sec. 10. Upon the effective date of this Covenant, the City shall file this Covenant in the Office for recording real estate documents in Clay County, Missouri, and shall be binding on Owner and its respective successors, assigns and transferees.
- Sec. 11. Owner and HOA shall jointly and severally release, hold harmless, indemnify and defend City and its agents, officers and employees from any and all responsibility, liability, loss, damage or expense resulting to Owner, HOA or to any person or property caused by or incidental as to the design, function, construction, maintenance or failure to maintain The Facilities.

Standard Covenant for Storm Water Detention Facility w/BMPs Ver. 09-30-2009

City Clerk Macilyn Sanders	By: Director of KC Water Reacth Morgan
Approved as to form.	,
Assistant City Attorney	
STATE OF MISSOURY) SS	
COUNTY OF Jackson)	
undersigned, a notary public in and for	d and existing under and by virtue of the laws ri, who are personally known to me to be the other instrument on behalf of Kansas City,
IN WITNESS WHEREOF, I have bereunto day and year last above written. Notary	set my hand and affixed my official seal, the
My Commission Expires: January 17, 1	2028

DALIAH WEST

Notary Public - Notary Seal
STATE OF MISSOURI
Clay County
My Commission Expires: Jan. 17, 2028
Commission # 19883356

	OWNER ROBERTSON CONSTRUCTION, L.L.C. PO Box 876 Liberty, MO 64069 Phone No.: (816) 781-1943
	I hereby certify that I have authority to execute this document on behalf of Owner By: James R. Robertson
	Title: Authorized Member Date: 2-9-74
*	Check one: () Sole Proprietor () Partnership () Corporation (X) Limited Liability Company (LLC)
	Attach corporate seal if applicable
STATE OF MISSOURI) COUNTY OF) SS	ath
me, the undersigned notary public in and Robertson, to me personally known, who Authorized Member of ROBERTSON CON	day of <u>December</u> , 2024, before for the county and state aforesaid, came James R. being by me duly sworn did say that he is the ISTRUCTION, L.L.C., and that said instrument was apany by authority of its members and acknowledged f said limited liability company.
IN WITNESS WHEREOF, I have he day and year last above written.	Piccolar Holland Notary Public
My commission expires: October	NICHOLAS HOLLAND Notary Public - Notary Seal State of Milescuri Commissioned for Clay County My Commission Expires: October 07, 2028 Commission Number: 16771336

	HOA The Hills of Montclair Homes Association, Inc. 8320 N Oak Trafficway, Suite 214 Kansas City, MO 64118-1270	
	I hereby certify that I have authority to execute this document on behalf of HOA	
	By: James R. Robertson	
	Title: President	
	Date: [] Z & N	
	Check one: () Sole Proprietor () Partnership (X) Corporation () Limited Liability Company (LLC)	
	Attach corporate seal if applicable	
STATE OF MISSOURI) COUNTY OF Clay SS		
BE IT REMEMBERED, that on the		
IN WITNESS WHEREOF, I have he day and year last above written.	Prevento set my hand and affixed my official seal, the Notary Public Notary Public	
My commission expires: October O	NICHOLAS HOLLAND Notary Public - Notary Seal State of Missouri Commissioned for Clay County My Commission Expires: October 07, 2028	
	Commission Aumber: 16771336	

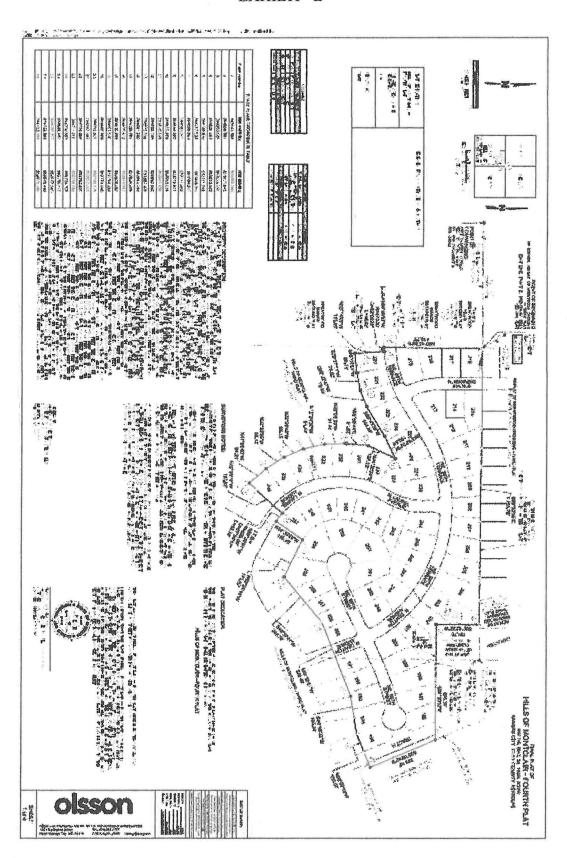
EXHIBIT "A"

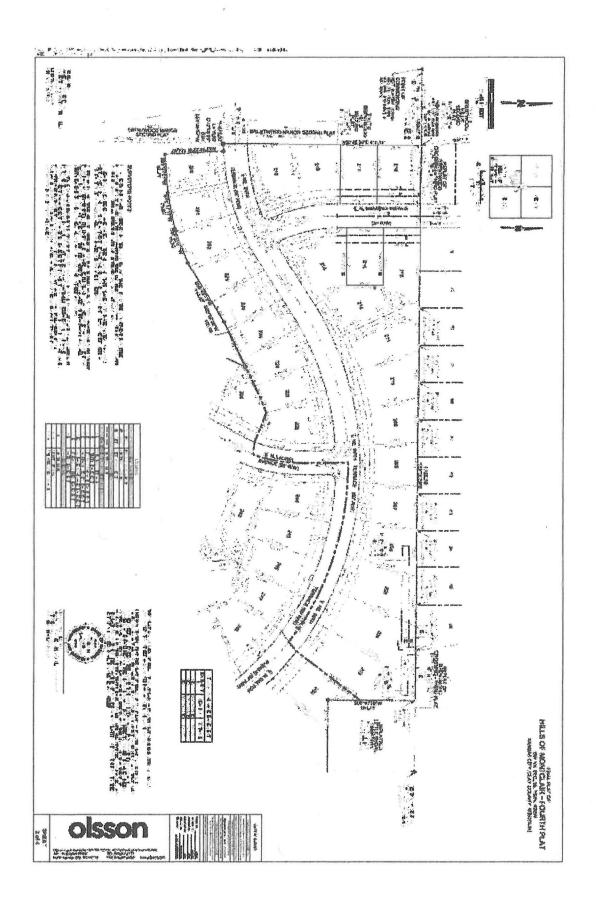
Hills of Montclair – Fourth Plat Olsson No. 021-08034 December 3, 2021

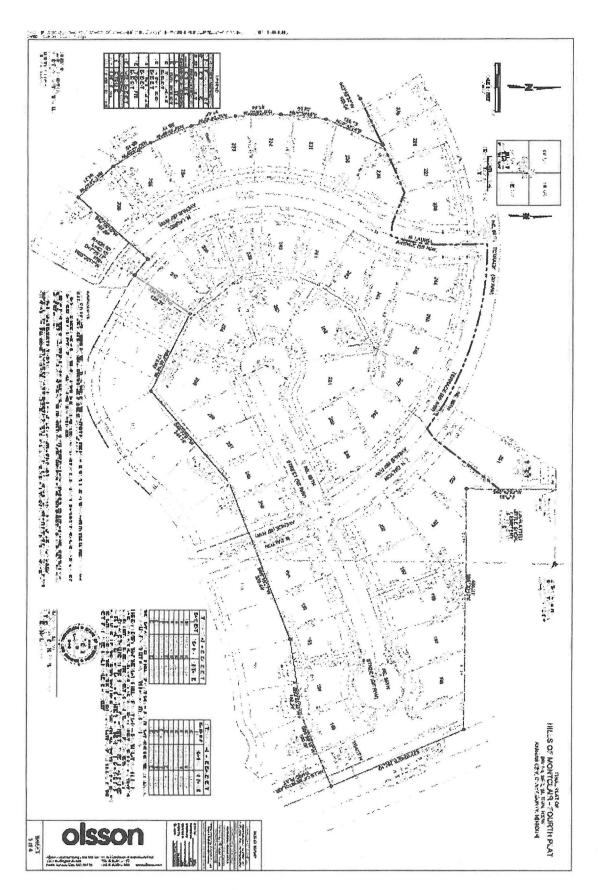
Property Description

A tract of land in the Southwest and Southeast Quarters of Section 35 Township 52, Range 32 West of the 5th Principal Meridian in Kansas City, Clay County, Missouri being bounded and described by or under the direct supervision of Jason S Roudebush, P.L.S. 2002014092, as follows: Commencing at the West guarter corner of said Section 35; thence South 89°30'58" East on the North line of said Southwest Quarter, 1,317.76 feet to the Southwest corner of REPLAT OF BRENTWOOD CROSSING - THIRD PLAT, a subdivision of land in said Kansas City Recorded as Instrument Number 2013047103 in Book H at Page 84 in the Clay County Recorder of Deeds Office, also being a point on the East line of Tract E, BRENTWOOD HILLS SECOND PLAT, a subdivision of land in said Kansas City recorded as Instrument Number 2008041118 in Book G at Page 174 in said Clay County Recorder of Deeds Office also being the Point of Beginning of the tract of land to be herein described; thence continuing South 89°30'58" East on said North line also being the South line of said REPLAT OF BRENTWOOD CROSSING -THIRD PLAT, 1.155.76 feet to a point on the West line of LITTLE SHOAL CEMETERY recorded in Book 46 at Page 451 in said Clay County Recorder of Deeds Office; thence leaving said North line and said South line South 00°42'22" West on said West line, 181.70 feet; thence South 89°30'12" East on the South line of said LITTLE SHOAL CEMETERY and its Easterly prolongation, 486.31 feet to a point on the existing Westerly right-of-way line of Missouri Route 291 as now established; thence South 23°00'42" East on said existing Westerly right-of-way line, 290.10 feet to a point on the Northerly line of HILLS OF MONTCLAIR - THIRD PLAT, a subdivision of land in said Kansas City recorded as Instrument Number 2020002243 in Book I at Page 89.1 in said Clay County Recorder of Deeds Office; thence leaving said existing Westerly right-of- way line South 66°59'18" West on said Northerly line for the following 22 calls, 150.06 feet; thence South 80°55'22" West, 160.24 feet; thence South 68°35'27" West, 338.49 feet; thence South 49°37'01" West, 244.74 feet; thence North 63°24'14" West, 173.60 feet; thence South 34°39'53" West, 135.25 feet; thence Northwesterly along a curve to the right having an initial tangent bearing of North 55°20'07" West with a radius of 325.00 feet, a central angle of 07°25'17" and an arc distance of 42.10 feet; thence along a line non-tangent to said curve, South 42°05'10" West, a distance of 187.66 feet; thence North 41°24'40" West, 94.21 feet; thence North 32°23'59" West, 88.15 feet; thence North 22°29'48" West, 88.15 feet; thence North 12°24'30" West, 91.44 feet; thence North 02°08'03" West, 91.44 feet; thence North 05°59'44" East, 91.82 feet; thence North 24°32'24" East, 125.13 feet; thence South 63°52'32" West, 103.04 feet; thence South 58°43'39" West, 144.45 feet; thence South 68°22'47" West, 75.83 feet; thence South 79°17'17" West, 75.62 feet; thence South 85°07'01" West, 80.71 feet; thence North 03°14'03" West, 122.40 feet; thence Westerly along a curve to the right having an initial tangent bearing of South 86°45'57" West with a radius of 475.00 feet, a central angle of 02°02'29" and an arc distance of 16.92 feet to a point on the East line of BRENTWOOD MANOR SECOND PLAT a subdivision of land in said Kansas City recorded as Instrument Number 2011004652 in Book H at Page 18 in said Clav County Recorder of Deeds Office; thence leaving said Northerly line North 00°45'28" East on said East line and said East line of BRENTWOOD HILLS SECOND PLAT, a distance of 410.76 feet to the Point of Beginning. Containing 1,004,851 square feet or 23.07 acres, more or less.

EXHIBIT "B"







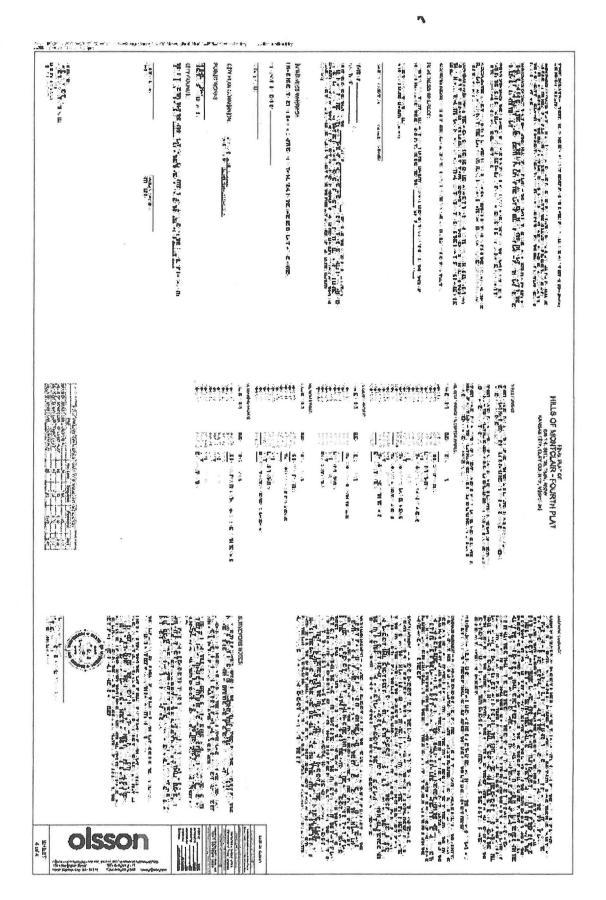


EXHIBIT "C"

Tract E-3 of Hills of Montclair Third Plat, a subdivision in Kansas City, Clay County, Missouri

